

# MS4 Annual Report

City of Austin



# Annual Report for TPDES MS4 Permit No. WQ0004705000 NPDES Permit No. TXS000401

Reporting Period:
October 1, 2021 – September 30, 2022 (FY22)
Permit Year 4

Submitted to:

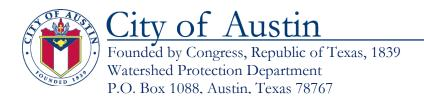
TCEQ Region 11 Office

and

TCEQ Storm Water Permitting Team

# **TABLE OF CONTENTS**

	Page
Certification Letter	
System-Wide Overview	1
MCM 1: MS4 Maintenance Activities	3
MCM 2: Post-Construction Storm Water Control Measures	9
MCM 3: Illicit Discharges Detection and Elimination	15
MCM 4: Pollution Prevention/Good Housekeeping for Municipal Operation	35
MCM 5: Industrial and High-Risk Runoff	55
MCM 6: Construction Site Runoff	61
MCM 7: Public Education and Involvement	143
MCM 8: Monitoring, Evaluation, Reporting and TMDL	151
Appendices	
Appendix A: Identification of Water Quality Improvement or Degradation	168
Appendix B: Annual Expenditures & Assessment of Controls	170
Appendix C: NPDES & TPDES Notices and COA Inspection Summary	171
Appendix D: Representative Monitoring Data and Additional Monitoring Data	172
Appendix E: Barton Springs Monitoring Data	224
Appendix F: Storm Event Data	233



May 1, 2023

Texas Commission on Environmental Quality Stormwater Team (MC-148) Attn: Ms. Rebecca Villalba P.O. Box 13087 Austin, TX 78711-3087

Re: City of Austin Municipal Separate Storm Sewer System (MS4) System-wide Annual Report Texas Pollutant Discharge Elimination System (TPDES) Permit No. WQ0004705000 (EPA I.D. No. TXS000401)

Dear Ms. Villalba,

Please find herewith for your review, the MS4 system-wide annual report for the City of Austin. The report has been prepared as required by Part IV.C. of the permit and includes the City's accomplishments during the reporting period from October 1, 2021 through September 30, 2022.

As required by Part IV.D and in accordance with Part V.B.8 of the permit, I certify under penalty of law that this document and all attachments were prepared under my direction or supervision in accordance with a system designed to assure that qualified personnel properly gather and evaluate the information submitted. Based on my inquiry of the person or persons who manage the system, or those persons directly responsible for gathering the information, the information submitted is, to the best of my knowledge and belief, true, accurate, and complete. I am aware there are significant penalties for submitting false information, including the possibility of fine and imprisonment for knowing violations.

If additional information related to any of the City's compliance activities described in the report should be required, please contact Ms. Julie White, TPDES Program Coordinator, at <a href="mailto:julie.white@austintexas.gov">julie.white@austintexas.gov</a>.

Sincerely,

Jorge L. Morales, P.E., CFM, Director Watershed Protection Department

Morals

#### **SYSTEM-WIDE OVERVIEW**

The City of Austin (City) was originally issued a Municipal Separate Storm Sewer System (MS4) Storm Water Permit by the Environmental Protection Agency (EPA) in September 1998 (EPA ID. TXS000401). The City renewed the MS4 storm water permit with the Texas Commission on Environmental Quality (TCEQ) in February 2006 (WQ0004705000) and has continued to do so every 5 years as required since then. The TCEQ reissued the City's most recent MS4 storm water permit on August 15, 2018.

The City has continued to implement the compliance activities required by the storm water permit and as outlined in the City's Storm Water Management Program (SWMP). The City reports accomplishments executed during the City fiscal year, October 1<sup>st</sup> through September 30<sup>th</sup> of each year. The System-Wide Annual Report is due May 1<sup>st</sup> of each year. The city-wide permit is managed by the TPDES MS4 Coordinator in the Watershed Protection Department (WPD).

This report documents the City's compliance activities during the reporting period from October 1, 2021, to September 30, 2022; permit year 4 of the permit. Detailed information related to each minimum control measure (MCM) is included in this report along with associated required appendices.

#### Significant events to consider:

- SWMP: On August 25, 2022, the TCEQ approved the City's SWMP. The SWMP was
  approved with approximately one month left in the reporting period. The timing of the
  SWMP approval did not allow time for implementation of all newly established goals in
  FY22; however, the City has continued to implement all programs to the maximum
  extent practicable.
- Rain to River: WPD began community engagement for Rain to River, a strategic plan to protect Austin's creeks and communities. This plan will guide the work of Watershed Protection for the next ten years and help tackle critical issues like climate change and equity. Through its engagement plan, the department is seeking community feedback to help shape values, goals and priorities. Particular emphasis is being placed on hearing

from communities of color and other groups who have been left out of past planning efforts.

Trash in Creeks Study: WPD staff completed an extensive study of trash in Austin creeks. Covering 110 miles of streams in 20 watersheds, the study documented the sources and distribution of trash in and near waterways. Single-use plastics, including plastic bags, were the most common items found. Another key finding was that trash tended to accumulate in some areas with approximately 75 percent of the trash found in only 10 percent of the study area. High concentrations of trash appear to be caused by the physical characteristics of the creek combined with a variety of trash sources. Trash tends to accumulate and stay in certain locations based on the characteristics of the creek, especially the amount of vegetation. Although the study was not able to identify a single easy-to-implement solution, it has increased our understanding and provided additional insight into strategies to address this problem.

#### a. MCM 1: MS4 Maintenance Activities

#### i. Structural Controls

# Structural Control Inspection Program

#### Status of Implementation and Compliance

The Watershed Protection Department (WPD) is responsible for the operation, inspection, maintenance, and repair of the City's storm water drainage infrastructure. City and commercially owned Stormwater Control Measures (SCMs) are inspected by WPD. To ensure proper functionality of the SCMs, inspectors observe the condition of the site and structures, identify and prioritize structural issues, and document maintenance concerns such as excess vegetation or sediment.

SCM Inventory for FY 22 was as follows:

1101 City maintained SCMs

8439 Private owned and maintained SCMs

329 City maintained SCMs in Barton Springs Zone (BSZ)

357 Private owned and maintained SCMs in BSZ

During the reporting period, the following activities were accomplished:

MCM 1 Maintenance Activities FY22 Structural Control Inspections				
Activity/BMP	Quantifiable Goal	Achievement	Completion	Department
Inspections of City	90% of the SCMs	1013 (92%)	September	WPD
maintained	maintained by the	inspections	30, 2022	(PIDS)
stormwater control	WPD will be	conducted		
measures	inspected every year.			
Inspect privately	Inspect 33% privately	2825 (34%)	September	WPD
owned stormwater	maintained SCMs	inspections	30, 2022	(PIDS)
control measures.	per year.	conducted		
Inspect City	90% of the SCMs	329 (100%)	September	WPD
maintained facilities	maintained by the	inspections	30, 2022	(PIDS)
within the BSZ and	WPD within the BSZ	conducted		
perform necessary	will be inspected			
maintenance.	every year.			
Inspect private sites	90% of private SCMs	357 (100%)	September	WPD
subject to the BSZ	within the BSZ will be	inspections	30, 2022	(PIDS)
operating permit	inspected every year.	conducted		

### Summary of enforcement actions

590 Notices of Violation issued


47 Notice of Violations issued for SCMs subject to the BSZOP

The SCMs subject to the BSZOP receive additional oversight by WPD staff including SCM design review and construction inspection. Additionally, the post construction inspections for BSZOP sites are extensive. A total of 819 post construction site visits were conducted on the 357 SCMs in the BSZOP program.

#### Structural Control Maintenance

#### Status of Compliance and Implementation

The Watershed Protection Department (WPD) is responsible for the operation, inspection, maintenance, and repair of the City's storm water drainage infrastructure and open waterways. WPD assets that are maintained include stormwater pipes, inlets, culverts, bridges, and ponds. Sediment, vegetation, debris, and other obstructions are removed to ensure proper flow and function of WPD assets. These activities are part of a comprehensive maintenance plan to identify, evaluate, and solve flooding, erosion, and water quality problems.



During the reporting period, the following activities were accomplished:



# MCM 1 Maintenance Activities FY22 Structural Control Maintenance

Activity/BMP	Quantifiable Goal	Achievement	Completion	Department
Open channel vegetation management	Routine maintenance on 70% of Vegetation Control Program (VCP) sites	32% VCP sites maintained	September 30, 2022	WPD (Green Infrastructure)
Perform inspections on storm drain inlets	Inspect and clean at least 2,500 inlets and remove collected sediments and other pollutants	6,837 inlets inspected and cleaned	September 30, 2022	WPD (Closed Systems)
Perform inspections on storm drain pipeline system	Inspect and clean at least four miles (21,120 ft.) of the City of Austin storm drain pipeline system annually	15.87 miles inspected and cleaned	September 30, 2022	WPD (Closed Systems)
Routine vegetation management of City stormwater control measures(SCMs)	Manage vegetation at 70% of SCMs managed under the VCP program	47% SCM vegetation managed under VCP program	September 30, 2022	WPD (Green Infrastructure)
Culvert and bridge obstruction management	Remove debris, sediment, vegetation, and obstructions from at least 500 culvert and bridge locations to maintain flood flow conveyance	221 locations maintained	September 30, 2022	WPD (Open Waterways)
Open waterway obstruction management	Clear a minimum of 3 miles of open waterways of excess sediment and obstructions to maintain flood flow conveyance	3.8229 miles maintained	September 30, 2022	WPD (Open Waterways)

Green Infrastructure: While developing and negotiating a new contract (which took a year), there was not a contractor that could maintain all sites, therefore, many sites received only 1-2 cuts, instead of the routine 3-6 cuts.

An additional contract maintained by WPD resulting in the removal of 264,000 lbs of trash and debris from WPD assets.

#### ii. Floatables

WPD operates a floatables program that has established litter collection sites at the mouth of two urban creeks, Shoal Creek and West Bouldin Creek, just prior to their discharge into Lady Bird Lake.

WPD inspects the booms and when necessary, crews remove all trapped floating material using equipment that can reach the middle of the creek from both sides of the bank. The material removed from each site is loaded into City dump trucks, hauled to a local landfill for proper disposal, and measured by weight at the disposal site.

#### Status of Compliance and Implementation

During the reporting period, the following activities were accomplished:

	MCM 1 Maintenance Activities FY22 Floatables					
Activity/BMP	Quantifiable Target	Quantifiable Target Achievement Completion Department				
Inspection of	Inspect 100% of					
boom	monitoring booms sites   conducted weekly*   30, 2022   WPD					
Cleaning of	Clean 100% of boom 3.69 tons of material September					
boom sites	sites, if necessary	retrieved from booms	30, 2022	WPD		

<sup>\*</sup>Inspections are not conducted around holidays

WPD crews and other partners removed 29.65 tons of material from other areas of Lady Bird



# iii. Roadways

#### Status of Implementation and Compliance

The Public Works Department (PWD) and Austin Resource Recovery (ARR) maintain public roadways and right of ways (ROWs) to minimize the discharge of pollutants. The Roadways Program under PWD includes the implementation of Best Management Practices (BMP) for road repair and snow and ice management. ARR ensures pollutant removal activities such as street sweeping, litter collection, illegally dumped waste, and dead animal removal are implemented within the public ROW.

During the reporting period, the following activities were accomplished:

MCM 1 Maintenance Activities FY22  Roadways				
Activity/BMP	Quantifiable Target	Achievement	Completion	Department
Clean trash, leaves, dirt, and debris, from roadways	Sweep 100% of City-owned public streets*	100% of streets swept. 2,823 tons of litter removed	September 30, 2022	ARR
Litter Removal	100% of City owned litter containers in the ROW downtown will be emptied*	418 tons of litter removed from City containers and dumpsites	September 30, 2022	ARR
Remove litter from City- maintained streets and ROW	Respond to 100% of complaints in known problem areas*	92 complaints received/ 92 complaint responses	September 30, 2022	ARR
Remove trash and debris due to illegal dumping on public property	Removal of 100% of known illegally dumped trash and waste material on public property*	418 tons of known illegally dumped waste removed (includes city containers). 636 illegal dump site clean ups.	September 30, 2022	ARR
Removal of dead animals on City- maintained ROW 7 days a week	100% removal of known dead animals on City-maintained ROW*	51 tons of known dead animals removed from roadways	September 30, 2022	ARR
Collection of residential brush and bulk on scheduled basis	100% collection of residential brush and bulk on a scheduled basis*	5,636 tons of brush and 8,454 tons of bulk collected.	September 30, 2022	ARR

<sup>\*</sup>ARR always strives to accomplish 100% of all goals; however, in the occurrence of a shortage of multiple staff members, weather emergencies, or other unforeseen extenuating circumstances, 75% of streets will be swept and 90% of other goals will be achieved.

ARR also collected a total of 43,479 tons of yard trimmings which includes compost totals from residences during weekly collection activities.

# Public Works Department (PWD)

The Roadways Program under PWD includes the implementation of Best Management Practices (BMP) for road repair and snow and ice management.

#### Status of Implementation and Compliance

During FY22, no changes to PWD programs were made. PWD responded to inclement winter weather events February 4<sup>th</sup> and 5<sup>th</sup> and then again on February 24<sup>th</sup>, 2022. This resulted in the application of dolomite on a very limited number of roadway segments including elevated structures. Work orders were subsequently created for the sweeping and reclaiming of the material post event.

No changes to the SWMP for MCM1 programs are being proposed at this time.

# b. MCM 2: Post-Construction Stormwater Control Measures (SCMs)

# i. Areas of New Development & Significant Redevelopment

Multiple departments implement comprehensive oversight of land development process requirements, regulatory compliance, and enforce programs to ensure the proper operation and maintenance of controls after new or redevelopment is complete. This is achieved through ordinances, water quality regulations, and policies.

# Development Services Department (DSD)

#### Status of Implementation and Compliance

New development and redevelopment activities in the City of Austin's planning jurisdiction are subject to internal review for compliance with water quality regulations of the Austin City Code. DSD ensures the review of site development plan applications, subdivision plans, and proposed utility projects for compliance with the water quality regulations of the City's land development code.

During the reporting period, the following activities were accomplished:

MCM 2 Post-Construction SCMs FY22  Areas of New Development and Significant Redevelopment				
Activity/BMP	Quantifiable Target	Achievement	Completion	Department
Subdivision application review	Review 100% of applications received	555 Subdivision applications reviewed within 180 days of receipt (100%)	Within 180 days of receipt of subdivision application	DSD
Site plan and school plan application review	Review 100% of applications received	2071 Site plan reviewed within 180 days of receipt (100%) 24 school plan applications reviewed within 180 days of receipt (100%)	Within 180 days of receipt of site plan or school plan application	DSD
General Permit application review	Review 100% of applications received	451 General Permit applications reviewed within 180 days of receipt (100%)	Within 180 days of receipt of application	DSD

A comprehensive training program with 30-60-90-day goals has been developed to promote thorough and consistent training of new employees. Additionally, all environmental reviewers regularly meet to discuss projects, ask questions, and to promote the consistent application of Code and Criteria.

### Planning Department (PD)

#### Status of Implementation and Compliance

PD is responsible for most comprehensive planning activities, including ongoing planning support in areas such as land use inventories, mapping, and analysis; population and demographic forecasting; neighborhood planning; and transportation planning. HPD staff review zoning cases.

During the reporting period, the following activities were accomplished:

MCM 2 Post-Construction SCMs FY22  Areas of New Development and Significant Redevelopment				
Activity/BMP	Quantifiable Target	Achievement	Completion	Department
Zoning application review	Review 100% of applications received	179 Zoning applications reviewed within 181 days of receipt	September 30, 2022	PD

From October 1, 2021, to September 30, 2022, the City of Austin experienced a net growth of 19,180 persons to reach a total population of 995,722. This increase represents a 1.96% annual growth rate and is up from an annual increase of 1.02% from the previous year. The population for the Metropolitan Statistical Area on September 30, 2022, was 2,412,572.

During the reporting period the net acres annexed were as follows:

- 11.9 acres converted from limited purpose to full purpose
- 50.91acres added to limited purpose
- 5,526.09 total acreage added to the city limits in FY22

# Watershed Protection Department (WPD)

#### Status of Implementation and Compliance

The Watershed Protection Department (WPD) reviews plans for construction of water quality controls over the Barton Springs Zone. Operating Permit applications are technically reviewed to determine compliance with City code and inspections are conducted during construction.

During the reporting period, the following activities were accomplished:

MCM 2 Post Construction Stormwater Controls FY22  Areas of New Development and Significant Redevelopment				
Activity/BMP	Quantifiable Target	Achievement	Completion	Department
Operating Permit Barton Springs Zone application review	Review 100% of applications received	100% (13 reviews) of applications reviewed within 180 days of receipt	September 30, 2022	WPD

WPD is continually working to improve code/criteria to enhance SCM performance. One example of these improvements was eliminating clay liners so retention irrigation ponds or any other ponds over the Edwards Aquifer Recharge Zone. This small criteria change will allow these ponds over one of the critical parts of Austin to function better.

# ii. Regulatory Mechanism Evaluation

The City implements a thorough review of applications for development with dedicated staff that focus on protecting water quality and sensitive features.

In addition to regulations applied during the review process, multiple departments conduct inspections of construction sites, industrial facilities, private ponds, on-site septic facilities, and hazardous materials storage facilities. Inspections are also conducted in response to allegations of pollutant discharges or emergency response incidents with spills of hazardous materials. All departments that implement these programs have mechanisms through code to initiate enforcement to achieve compliance.

No changes to the regulatory mechanism are required at this time.

# iii. Stormwater Control Measures (SCMs)

(referred to in permit as "Flood Control Projects")

#### Status of Implementation and Compliance

WPD assesses existing and planned SCMs. WPD staff continues to ensure City code and criteria elements in proposed SCM projects and evaluate existing SCM facilities for water quantity and quality retrofit opportunities.

The WPD considers retrofit projects to improve areas that developed prior to modern regulations. These projects include retrofits to SCMs intended to reduce pollution, flood risk, and prevent erosion caused by existing development.

Stormwater control facilities are evaluated utilizing existing asset condition assessment and maintenance records along with the following evaluation criteria:

- General size and layout
- Drainage area size and pollutant load
- Opportunities for BMP integration with existing features

No specific schedule is set for retrofit evaluations as it is done in conjunction with other planning processes.

During the reporting period, the following activities were accomplished:

MCM 2 Post Construction Stormwater Controls FY22  Stormwater Control Measures				
Activity/BMP	Quantifiable Target	Achievement	Completion	Department
Evaluate multi- purpose functions in WPD infrastructure projects	The incorporation of multi-purpose functions (water quality, flood, erosion) will be evaluated in 100% of WPD watershed infrastructure projects.	Multi-purpose functions were evaluated in 100% of WPD infrastructure projects	September 30, 2022	WPD

In addition to evaluating all projects for potential incorporation of multi-use function, the department completed work to repair and improve the functioning of six ponds. Some examples are shown below.





#### Dam Safety Program

#### Status of Implementation and Compliance

WPD maintains an inventory of City owned dams and conducts inspections at each dam under the supervision of an engineer. WPD staff also participate in inspections with the TCEQ Dam Safety Program.

During the reporting period, the following activities were accomplished:

MCM 2 Post Construction Stormwater Controls FY22 Stormwater Control Measures						
Activity/BMP	Activity/BMP Quantifiable Target Achievement Completion Department					
Dam Safety Inspections	Inspect 100% of the 33 TCEQ regulated dams under the supervision of a P.E	100% (33) Inspections conducted	September 30, 2022	WPD		

A routine inspection program is crucial to identify potential problems and get them addressed before a failure. We inspect these dams at least once annually and work with our Field Operations Division to address immediate concerns..

WPD has several new dam restoration/modernization projects that originated in FY 22. New project designs have started on Duval East and West dam, Lincolnshire dam # 1 & 2, and many other dam improvement projects are in the works.

No changes to the SWMP related to MCM2 programs are being proposed at this time.

# c. MCM 3: Illicit Discharges Detection and Elimination (IDDE)

- i. Illicit and Allowable Discharges
- ii. Detection and Elimination of Illicit Discharges
- vi. MS4 Screening and Illicit Discharge Inspection Program
- ix. Spill Prevention and Response

## Watershed Protection Department (WPD)

#### Status of Implementation and Compliance

WPD maintains rapid response capabilities for the investigation of environmental emergencies. WPD also responds to non-emergency pollution complaints. Notification of spills are primarily received from the Austin Fire Department (AFD), citizen calls to the WPD Pollution Hotline or Austin 311, the Texas Commission on Environmental Quality (TCEQ), Travis County, referrals from other WPD staff, and Austin Water. WPD staff are available to receive notification of spills 24 hours a day, every day of the year. WPD hotline and Austin 311 operates on a 24-hour basis, thus allowing for after-hours notification of environmental emergencies.

WPD has developed a categorization system for illegal discharges that are reported based on the severity of the incident and the potential to pollute surface water or storm water. The two incident categories are:

- Priority Incidents which pose an immediate threat to water quality, and
- Non-priority Incidents which do not pose an immediate threat to water quality.

#### WPD responded to:

- 425 priority incidents.
- 524 non-priority incidents.

#### WPD recovered:

- 2,824,420 gallons
- 283 cubic yards of pollutants

#### WPD detected and corrected:

• 3 illicit plumbing connection

WPD receives approval requests for the discharge of non-stormwater discharges to the City MS4. WPD reviews each request and determines if it is an allowable non-stormwater discharge and if appropriate BMPs are planned for the discharge. WPD may recommend additional BMPs and approves or denies the request for discharge.

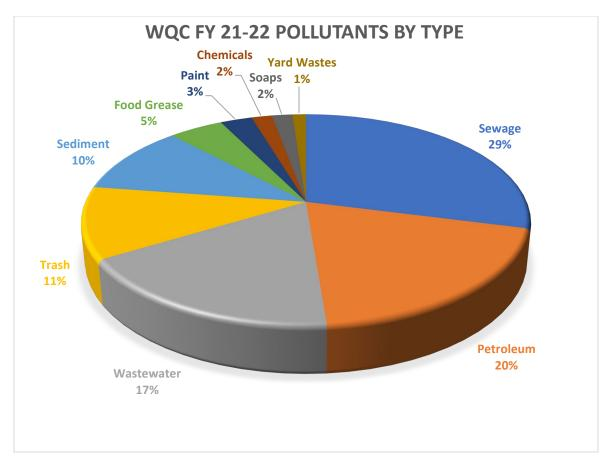
During the reporting period, the following activities were accomplished:

MCM 3 Illicit Discharge Detection & Elimination FY22 Spill Prevention and Response				
Activity/BMP	Quantifiable Target	Achievement	Completion	Department
Spill Response program	Investigate 100% of observed or reported applicable accidental spills and illicit discharges that may enter the MS4.	949 Investigations conducted  19 Investigations conducted in the Barton Springs Recharge Zone (BSRZ)  949 Incident notifications received	September 30, 2022	WPD
Non- Stormwater Discharge Review program	Respond to 100% of requests to discharge nonstormwaters to MS4.	20 Non-storm water discharge reviews  20 Non-stormwater discharge requests received	September 30, 2022	WPD

#### Summary of enforcement actions

- 148 Notices of Violation issued
- 3 Citations issued
- 5 Enforcement actions over the BSRZ
- 8 Referrals to other enforcement agencies

Two additional illicit connections were discovered and were temporarily blocked off to prevent any discharges. These connections are still in the process of getting permanently corrected.



IDDE investigations resulted in this breakdown of pollutants by type

# Austin Fire Department Special Operations

#### Status of Implementation and Compliance

The Austin Fire Department's (AFD) hazardous materials response is conducted by the Special Operations Division. The Special Operations Division specializes in maintaining response capabilities to hazardous material spills or other incidents that may endanger human health and safety within the city limits. AFD works closely with the Watershed Protection Department to implement controls during an emergency to reduce the discharge of pollutants from entering a storm sewer conveyance or water body.

During the reporting period, the following activities were accomplished:

MCM 3 Illicit Discharge Detection & Elimination FY22 Spill Prevention and Response				
Activity/BMP	Quantifiable Target	Achievement	Completion	Department
Hazardous Material Incident	Respond to 100% of reported incidents	Responded to 2,599 incidents	September 30, 2022	AFD
Response		98 Incidents were at facilities with AFD Hazardous Material Permits		

# iii. Priority Areas

WPD uses collected data on pollution type, volume, and location to produce a heat map/hotspot map (Pollutant Data Spatial Viewer) that helps indicate areas where illicit discharges are likely to occur. Spatial and traditional analysis and historical data trends identified the following general areas to have a higher probability of polluting illicit discharges:

- High population density areas, particularly the urban core;
- Transportation corridors;
- Active construction sites; and
- Areas with aging water and wastewater infrastructure.

The Pollutant Data Spatial Viewer is utilized for prioritizing dry weather screening and community outreach areas. This map is maintained by WPD and is readily available upon request.

#### iv. Overflows and Infiltration

# Wastewater Pipelines

#### Status of Implementation and Compliance

Austin Water Utility Department (AW) is responsible for maintaining the integrity of the wastewater collection system to prevent the infiltration or seepage of wastewater into the storm sewer system and waterways. This task is accomplished by using flow monitoring, television inspection, smoke testing, dye testing, creek surveys associated with sewer line crossings, cleaning sewer lines, and working with the Watershed Protection Department (WPD) to determine the location and sources of seepage, exfiltration, and infiltration.

During the reporting period, the following activities were accomplished:

STOFAUS
(1)
OUNDED 1939

# MCM 3 Illicit Discharge Detection and Elimination FY22 Overflows and Infiltration - Wastewater Pipelines

Activity/BMP	Quantifiable Target	Achievement	Completion	Department
Respond to wastewater emergencies	Respond to overflow emergencies within 1 hour 95% of the time.	379 Emergency response incidents. 93% of emergencies responded to within 1 hour	September 30, 2022	AW
Clean wastewater lines	Clean 5% of wastewater lines	2,110,703 Linear feet cleaned 12% of wastewater lines cleaned	September 30, 2022	AW
TV inspect and score gravity collection lines	Inspect 5% of wastewater lines	2,418,117 linear feet inspected 14% of wastewater lines inspected	September 30, 2022	AW
Inspect manholes to ascertain integrity	Inspect 5% of manholes	3,536 manholes inspected 5.5% of manholes inspected	September 30, 2022	AW
Smoke Testing	Smoke test 1% of wastewater lines	1,661,138 linear feet tested 10% of wastewater lines tested	September 30, 2022	AW
Inspect City Owned Lift Stations	Inspect 100% of City lift stations	113 City Lift stations 100% inspected weekly	Weekly	AW
Televise collection system located in the EARZ	Televise 100% of the collection system in the EARZ	96.2% televised (still in 5-year period)	Once every 5 years	AW

AW had major emergencies occurring simultaneously during the reporting period which made the 1-hour response time goal difficult to achieve.

# On-Site Sewage Facilities (OSSFs)

#### Status of Implementation and Compliance

Austin Water is responsible for the regulation of OSSFs located within the City of Austin's full purpose jurisdiction and limited purpose annexation areas where health and safety codes apply. The Texas Commission on Environmental Quality (TCEQ) has granted AW the authority to implement and enforce the OSSF regulations outlined in Title 30 of the Texas Administrative Code (TAC) Chapter 285. The focus of the program is to abate and/or prevent pollution and protect public health from the use of inadequate and/or failing private sewage facilities.

During the reporting period, the following activities were accomplished:

B.	OF A	USA
.(	Y	<b>7</b> ),
10	UNDED	1113

# MCM 3 Illicit Discharge Detection and Elimination FY22 Overflows and Infiltration - Septic Systems

Activity/BMP	Quantifiable Target	Achievement	Completion	Department
OSSFs Inspected (development driven)	Complete construction inspections within 24 hours (or next business day) of request	108 inspections conducted within 24 hours/next business day (100%)	September 30, 2022	AW
OSSFs Permitted (development driven)	Issued permits within 30 calendar days of receiving a complete application	53 permits issued within 30 days of complete application (100%)	September 30, 2022	AW
Investigation and Enforcement Actions (customer driven)	Respond to 100% of complaints or notices of potential violation	2 complaint investigations conducted, and 2 complaint notices received (100%)	September 30, 2022	AW
Investigation of illegal discharges (customer driven)	Respond to 100% of complaints or notices of potential violation	2 complaint investigations conducted, and 2 complaint notices received (100%)	September 30, 2022	AW

During the reporting period, 49 OSSFs were abandoned, and service was connected to the City's wastewater collection system. Eight septic tanks were abandoned in preparation for development or because they were no longer functioning as septic tanks.

#### Summary of enforcement actions

13 Notices of Violation issued

#### v. Household Hazardous Waste & Used Motor Vehicle Fluids

#### Status of Implementation and Compliance

The Austin Resource Recovery (ARR) Department operates a Recycle and Reuse Dropoff Center (RRDOC) serving residents of Austin and Travis County. The RRDOC is a permanent facility offering services throughout the week. ARR also assists customers who require home pickups or other accommodations. Participation levels have increased from 450 households at the initial event to 31,171 households serviced in Fiscal Year 2022 (FY22). The operation of the RRDOC provides a location for proper disposal to reduce occurrences of illegal dumping. Approximately 1,908,540 pounds of household hazardous waste were diverted from City municipal waste streams in FY22.

During the reporting period, the following activities were accomplished:



# MCM 3 Illicit Discharge Elimination and Detection FY22 Household Hazardous Waste & Used Motor Vehicle Fluids

Activity/BMP	Quantifiable Target	Achievement	Completion	Department
Remove oil	Accept 100% of used	106,207 pounds	September	ARR
from waste	residential motor oil	of waste oil	30 <sup>th</sup> , 2022	
stream	dropped off at facility	recycled and		
	by Austin residents	1,650 pounds of		
		oil filters recycled		
Remove	Accept 100% of	1,908,540	September	ARR
hazardous	residential hazardous	pounds of	30 <sup>th</sup> , 2022	
materials from	waste dropped off at	hazardous waste		
waste stream	the facility by Austin	accepted		
	residents			
Offer HHW	Serve 100% of Austin	31,171	September	ARR
collection	residents that	households	30 <sup>th</sup> , 2022	
services to City	schedule an	participated in		
of Austin	appointment for drop	drop-off or pick-		
residents	off HHW	up services		

Additional items accepted for disposal:

- Disposed of 774,793 pounds of flammable materials.
- Disposed of 42,180 pounds of corrosive materials.
- Recycled 424,538 pounds of materials, this does not include paint.
- Recycled 258,619 pounds of paint.

The RRDOC is piloting a program to provide a door-to-door pick up service of household hazardous waste. This will help address the issue of the RRDOC being in Southeast Austin, away from the growing population in Northwest Austin. Additional staff and equipment has been brought onboard to complete this pilot program. The pilot is providing data to be used to help determine the most efficient method of collecting Household Hazardous Waste for the City of Austin and its residents.

No changes to the SWMP related to MCM3 programs are being proposed at this time.

Regulated Entity Name	Location	Primary SIC	ID
BMC WEST	4501 BURLESON RD AUSTIN TX	2439	<u>TXR05Y950</u>
PALM HARBOR HOMES	78744 1203 830 BASTROP HWY S AUSTIN TX 78741 3646	2451	TXR05AQ15
TEXTRUSS	12201 DORSETT RD AUSTIN TX 78727 5817	2439	TXR05P189
DELTA MILLWORKS	4701 E 5TH ST AUSTIN TX 78702 5033	2421	<u>TXR05DY19</u>
CEN-TEX PLATING	509 E SAINT ELMO RD AUSTIN TX 78745 1223	3471	TXR05CH03
APPLIED MATERIALS	9700 E US HIGHWAY 290 AUSTIN TX 78724 1102	3559	<u>TXR05U070</u>
SAMSUNG AUSTIN SEMICONDUCTOR	12100 SAMSUNG BLVD AUSTIN TX 78754 1903	3674	TXR05M224
AUSTIN FACILITY	12501 RESEARCH BLVD AUSTIN TX 78759 2220	3679	TXR05BQ41
ENCORE ORTHOPEDICS	9800 METRIC BLVD AUSTIN TX 78758 5445	3842	TXR05EJ40
SPANSION AUSTIN FACILITY	5204 E BEN WHITE BLVD AUSTIN TX 78741 7306	3674	TXR05U307
FREESCALE SEMICONDUCTOR ED BLUESTEIN SITE	3501 ED BLUESTEIN BLVD, AUSTIN, TX	3674	TXR05FI03
FREESCALE SEMICONDUCTOR WILLIAM CANNON SITE	6501 W WILLIAM CANNON DR, AUSTIN, TX	3674	TXR05DW58
SACHEM	821 WOODWARD ST AUSTIN TX 78704 7418	2869	TXR05DB46
ICU MEDICAL	3900 HOWARD LN AUSTIN TX 78728 6515	2834	TXR05ES81
ERGON ASPHALT & EMULSIONS AUSTIN TX	8803 N MOPAC EXPY AUSTIN TX 78759 7445	2951	TXR05Y516
APAC AUSTIN HOT MIX PLANT	713 LINGER LANE AUSTIN TX 78721	2951	TXR05FF43
SPT - LINGER LANE SITE	713 LINGER LN AUSTIN TX 78721 3608	2951	TXR05AE11
AUSTIN WHITE LIME MCNEIL PLANT & QUARRY	14001 MCNEIL RD AUSTIN TX 78728 6310	3274	TXR050007
CAPITOL AGGREGATES MAIN PLANT	1001 ED BLUESTEIN BLVD AUSTIN TX 78721 3519	3273	TXR05FF57
AUSTIN PIPE	801 AIRPORT BLVD AUSTIN TX 78702 4105	3272	TXR05AG12
ALPHA GRANITE	915 W HOWARD LN AUSTIN TX 78753 1009	3281	TXR05DJ36

LKQ SELF SERVICE AUTO PARTS AUSTIN	7900 S CONGRESS AVE AUSTIN TX 78745 6641	5015	TXR05FG69
SOUTHSIDE STORAGE	1111 BASTROP HWY AUSTIN TX 78742 0000	5015	TXR05FJ14
COMMERCIALS METALS AUSTIN	710 INDUSTRIAL BLVD AUSTIN TX 78745 1265	5093	TXR05CY89
BREAK IT DOWN	7400 FM 969 AUSTIN TX 78724 6101	5093	TXR05EP46
GARDNER METAL RECYCLING	8408 S CONGRESS AVE AUSTIN TX 78745 7310	5093	TXR05CD15
AUSTIN METAL& IRON	1000 E 4TH ST AUSTIN TX 78702 3833	5093	TXR05AL22
DECKER CREEK POWER PLANT	8003 DECKER LN AUSTIN TX 78724 3015	4911	<u>TXR05CX79</u>
AUSTIN WESTERN RAILROAD	13725 MCNEIL MERRILTOWN AUSTIN TX 78727 1101	4011	TXR05CQ48
LONGHORN INTERNATIONAL TRUCKS	4711 E 7TH ST AUSTIN TX 78702 5016	4111	TXR05EX07
AUSTIN COCA COLA BOTTLING	9600 BURNET RD AUSTIN TX 78758 5214	4213	TXR05ET31
METRO ACCESS CAPITAL METRO	509 THOMPSON LN AUSTIN TX 78742 2425	4111	TXR05FE08
UPS AUSTIN HUB	9020 TUSCANY WAY AUSTIN TX 78754 4730	4215	TXR05O045
AUSTIN TERMINAL	8601 TUSCANY WAY AUSTIN TX 78754 4720	4213	TXR05BU78
ROADWAY EXPRESS T522	9018 TUSCANY WAY AUSTIN TX 78754 4730	4213	TXR05AM31
FRITO LAY	9807 MIDDLE FISKVILLE RD AUSTIN TX 78753 3831	4213	TXR05BD19
CAPITAL METRO TRANSIT AUTHORITY	2910 E 5TH ST AUSTIN TX 78702 4817	4111	TXR05ES30
TEXCON WHOLESALE	4906 BURLESON RD AUSTIN TX 78744 1212	5171	TXR05BU96
CAPITAL METRO TRANSPORTATION AUTHORITY NORTH OPERATIONS & MAINTENANCE FACILITY	9315 MCNEIL RD AUSTIN TX 78758 5221	4111	TXR05DE23
AAA COOPER TRANSPORTATION	1215 W WELLS BRANCH PKWY PFLUGERVILLE TX 78660 3149	4231	TXR05AU44
SUN COAST RESOURCES	7759 JOHNNY MORRIS RD AUSTIN TX 78724 2903	5171	TXR05FB79

AMAZONCOM SERVICES DAU1	4616 W HOWARD LN STE 600 AUSTIN TX 78728 6300	4225	TXR05FE57
AMAZON COM SERVICES HAU1	5811 TRADE CENTER DR BLDG 10 AUSTIN TX 78744 1311	4225	TXR05FG34
AMAZONCOM SERVICES DAU1 1C	THE SITE IS MADE UP OF LEASED PARKING AREAS FROM THE FACILITY LOCATED AT 201 WEST HOWARD LANE	4225	TXR05FM45
CAPITAL METRO	509 THOMPSON LN AUSTIN TX 78742	4011	<u>TXR05F055</u>
MARSHALL FORD MARINA	12816 PARK DR AUSTIN TX 78732 1840	4493	<u>TXR05BI26</u>
SOUTH AUSTIN REGIONAL WWTP	13009 FALLWELL LN DEL VALLE TX 78617 2829	4952	TXR05FD21
WALNUT CREEK WWTP	7113 FM 969 RD AUSTIN TX 78724 6006	4952	TXR05FD22
NEW DAIRY TEXAS	71 STRANDTMAN CV AUSTIN TX 78702 5100	2026	TXR05ER63
ZAPALAC REED CONSTRUCTION TECHRIDGE 4.2	820 W HOWARD LN AUSTIN TX 78753 9708	3089	TXR05BE54
ALAMO CONCRETE PRODUCTS COMPANY	2807 HOWARD LN AUSTIN TX 78728 7108	3273	TXG110066
ALAMO CONCRETE PRODUCTS COMPANY	4200 TODD LN AUSTIN TX 78744 1113	3273	TXG110067
Redi-Mix, LLC	4433 TERRY O LN AUSTIN TX 78745 2039	3273	TXG111626
Centex Materials LLC	16438 N IH 35 AUSTIN TX 78728 1907	3273	TXG111918
Centex Materials LLC	817 E SAINT ELMO RD AUSTIN TX 78745 1229	3273	TXG111919
Tex Mix Partners, LLC	7900 OLD MANOR RD AUSTIN TX 78724 2600	3273	TXG113031
Texas Materials Group, Inc.	1001 ED BLUESTEIN BLVD AUSTIN TX 78721 3519	3273	TXG113105
AIRCRAFT SERVICE INTERNATIONAL	3324 SPIRIT OF TEXAS DR AUSTIN TX 78719 2356	5171	<u>TXR05CU77</u>
DHL EXPRESS AUS	9401 CARGO AVE AUSTIN TX 78719 2352	4215	TXR05EA07
IAS LOGISTICS DFW DBA PINNACLE LOGISTICS	9400 FREIGHT LN STE A AUSTIN TX 78719 2301	4226	TXR05FB07
AUSTIN AERO JET CENTER AT AUSTIN BERGSTROM INTERNATIONAL AIRPORT	4309 EMMA BROWNING AVE AUSTIN TX 78719 3327	4581	TXR05CZ25
BERGSTROM AIRMOTIVE AT AUSTIN BERGSTROM INTERNATIONAL AIRPORT	4321 EMMA BROWNING AVE AUSTIN TX 78719 3337	4581	TXR05N535

STATE IRCRAFT POOL BOARD AT AUSTIN BERGSTROM INTERNATIONAL AIRPORT	10335 GOLFCOURSE RD AUSTIN TX 78719 2366	4581	TXR05EW81
AUSTIN AAF	5102 EMMA BROWNING AVE DEL VALLE TX 78617 3647	4581	TXR05U007
FED-ED AT AUSTIN- BERGSTROM INTERNATIONAL AIRPORT	9301 CARGO AVE AUSTIN TX 78719 2305	4513	TXR05DD60
AUSTIN BERGSTROM INTERNATIONAL AIRPORT ABIA	2716 SPIRIT OF TEXAS DR AUSTIN TX 78719 2353	4512	<u>TXR05BM66</u>
		4581	TXR05N459
AMERICA WEST AIRLINES AT AUSTIN-BERGSTROM INTERNATIONAL AIRPORT	3600 PRESIDENTIAL BLVD AUSTIN TX 78719 2363	4581	TXR05ED51
		4512	<u>TXR05AS06</u>
		4512	TXR05DJ99
		4512	TXR05FJ33
		4512	TXR05DM18
		4512	TXR05N939
		4512	TXR05N942
		4513	TXR050021
AUSTIN BERGSTROM INTERNATIONAL AIRPORT	3600 PRESIDENTIAL BLVD STE 304 AUSTIN TX 78719 2314	4512	TXR05CJ55
THE SOUTH TERMINAL AT ABIA	10000 LOGISTICS LN AUSTIN TX 78719 9812	4581	TXR05DH33
WORLDWIDE FLIGHT SERVICES AT ABIA	9400 FREIGHT LN STE 1 AUSTIN TX 78719 2307	4581	<u>TXR05DR99</u>
DGS AT AUS	3600 PRESIDENTIAL BLVD STE 509 AUSTIN TX 78719 2511	4581	TXR05FE38
MILLION AIR AUSTIN	4801 EMMA BROWNING AVE AUSTIN TX 78719 3303	4581	TXR05EY68
CERTIFIED AVIATION SERVICES- AUS	3600 PRESIDENTIAL BLVD STE 2775D AUSTIN TX 78719 2363	4581	TXR05EM90
ALEJANDRO D DIAZ	9501 CARGO AVE STE 160 AUSTIN TX 78719	4581	TXR05EV47
AIRCRAFT SERVICE INTERNATIONAL GROUP	9401 CARGO AVE # 200 AUSTIN TX 78719	4581	TXR05FD91
AUS STSLM	9501 CARGO AVE STE 300 AUSTIN TX 78719	4581	TXR05FH95

PRIMEFLIGHT AT AUS	9401 CARGO AVE STE 300	4581	TXR05FJ45
	AUSTIN TX 78719		
GROUND SERVICES	9401 CARGO AVE STE 400	4581	TXR05F030
INTERNATIONAL	AUSTIN TX 78719		
INCORPORATED			

	RN Number	Regulated Entity Name/Permittee	Location	Primary SIC Code
1	RN100564087	US POSTAL SERVICE VEHICLE MAINTENANCE FACILITY	900 BLACKSON AVE AUSTIN TX 78752 2712	4311
2	RN100596691	AMBION	2130 WOODWARD ST STE 200 AUSTIN TX 78744 1038	2836
3	RN101130375	TLMI	2111 W BRAKER LANE	3471
4	RN101303279	TOKYO ELECTRON AMERICA	2400 GROVE BLVD AUSTIN TX 78741 6500	3559
5	RN102413382	COMMEMORATIVE BRANDS	7211 CIRCLE S RD, AUSTIN TX 78745 6603	3911
6	RN102851862	AISD NELSON FIELD	7105 BERKMAN DR AUSTIN TX 78752 2026	4151
7	RN103178430	CITY OF AUSTIN BLOCK 2	400 W CESAR CHAVEZ ST AUSTIN TX 78701 3883	3674
8	RN103204814	TWO HILLS STUDIO	2706 S LAMAR BLVD AUSTIN TX 78704 4708	3446
9	RN103729596	AMERICA WEST AIRLINES AT AUSTIN-BERGSTROM INTERNATIONAL AIRPORT	3600 PRESIDENTIAL BLVD AUSTIN TX 78719 2363	4512
10	RN103764544	REDDY ICE AUSTIN	7901 SPRINGDALE RD AUSTIN TX 78724 2425	2097
11	RN103783361	DIGITAL LETTERPRESS	1906 MIRIAM AVE AUSTIN TX 78722 1714	2759
12	RN103858346	FEDERAL EXPRESS MMR	2001 HOWARD LN AUSTIN TX 78728 7612	4215
13	RN105062772	CANON NANOTECHNOLOGIES	1807 W BRAKER LN STE C100 AUSTIN TX 78758 3610	3559
14	RN105520878	FEDEX GROUND SHIPPING CENTER AUSTIN	4117 MCKINNEY FALLS PKWY AUSTIN TX 78744 3944	4215
15	RN105807549	SILICON LABRITORIES AUSTIN	200 W CESAR CHAVEZ ST AUSTIN TX 78701 3886	3674
16	RN105872378	PSI URETHANES	10503 METROPOLITAN DR AUSTIN TX 78758 4950	3089
17	RN105876601	AUSTIN LIQUID WASTE PROCESSING FACILITY	828 LINGER LN AUSTIN TX 78721 3650	4952
18	RN106081060	PROGRAPHIX	807 STARK ST AUSTIN TX 78756 1508	3679
19	RN106119662	MINUTEMAN PRESS	3007 LONGHORN BLVD STE 110 AUSTIN TX 78758 7632	2752
20	RN106357775	UPS SUPPLY CHAIN SOLUTIONS	9400 FREIGHT LN STE B AUSTIN TX 78719 2301	4215

21	RN106359987	AUSTIN CAMPUS	12515 RESEARCH BLVD AUSTIN TX 78759 2228	3661
22	RN106381056	SPECIALTY COATING SYSTEMS AUSTIN SITE	1130 RUTHERFORD LN STE 260 AUSTIN TX 78753 6741	3999
23	RN106520497	INDEPENDENCE BREWING	3913 TODD LN AUSTIN TX 78744 1000	2082
24	RN106556640	SHOAL CREEK BUSINESS PARK	8812 SHOAL CREEK BLVD AUSTIN TX 78757 6818	5093
25	RN106560527	GREENSTREAM INTERNATIONAL AUSTIN	8619 WALL ST STE 620 AUSTIN TX 78754 4590	5093
26	RN106583800	AUSTIN INDEPENDENT SCHOOL DISTRICT	7200 BLUFF SPRINGS RD AUSTIN TX 78744 4833	4151
27	RN108588377	RESALE RESOURCE	10200 MCKALLA PL # 200 AUSTIN TX 78758 4491	5093
28	RN108754896	BURLESON ROAD FACILITY	7019 BURLESON RD AUSTIN TX 78744 3201	4953
29	RN109240895	MAGIC LEAP AUSTIN	9801 METRIC BLVD STE 100 AUSTIN TX 78758 5416	3827
30	RN109463216	NORTHWEST HOUSTON ARMED FORCES RESERVE CENTER	5102 EMMA BROWNING AVE AUSTIN TX 78719 3301	4231
31	RN110588399	EMERGENT GROUP	9601 DESSAU RD STE 103 AUSTIN TX 78754 3987	5093
32	RN110785169	AMAZONCOM SERVICES DAU2	7000 METROPOLIS DR AUSTIN TX 78744	4225
33	RN110859220	DUNAN MICROSTAQ	4120 FREIDRICH LN STE 225 AUSTIN TX 78744 1085	3629
34	RN110996527	PRIME NOW UTX9	4616 W HOWARD LN STE 750 AUSTIN TX 78728 6300	4225
35	RN111122016	ATX GLOBAL TRADING	4125 FELTER LN LOT 1 AUSTIN TX 78744 3209	5093
36	RN111129680	MV TRANSPORTATION	624 N PLEASANT VALLEY RD AUSTIN TX 78702 3945	4111
37	RN111131850	FEDEX EXPRESS AUSA	8233 INDUSTRY WAY AUSTIN TX 78744 1172	4215
38	RN111253340	DJO SURGICAL	9801 METRIC BLVD AUSTIN TX 78758 5508	3842
39	RN111321204	THOMAS REPROGRAPHICS	304 E 3RD ST AUSTIN TX 78701	2759
40	RN111368650	CANARCHY CRAFT BREWERY COLLECTIVE	10420 METRIC BLVD STE 150 AUSTIN TX 78758	2082
41	RN111456737	FLUENCE BIOENGINEERING, INC.	4129 COMMERCIAL CENTER DR STE 450 AUSTIN TX 78744	3646

	RN Number	Regulated Entity Name/Permittee	Location	Primary SIC Code
1	RN100564087	US POSTAL SERVICE VEHICLE MAINTENANCE FACILITY	900 BLACKSON AVE AUSTIN TX 78752 2712	4311
2	RN100596691	AMBION	2130 WOODWARD ST STE 200 AUSTIN TX 78744 1038	2836
3	RN101130375	TLMI	2111 W BRAKER LANE	3471
4	RN101303279	TOKYO ELECTRON AMERICA	2400 GROVE BLVD AUSTIN TX 78741 6500	3559
5	RN102413382	COMMEMORATIVE BRANDS	7211 CIRCLE S RD, AUSTIN TX 78745 6603	3911
6	RN102851862	AISD NELSON FIELD	7105 BERKMAN DR AUSTIN TX 78752 2026	4151
7	RN103178430	CITY OF AUSTIN BLOCK 2	400 W CESAR CHAVEZ ST AUSTIN TX 78701 3883	3674
8	RN103204814	TWO HILLS STUDIO	2706 S LAMAR BLVD AUSTIN TX 78704 4708	3446
9	RN103729596	AMERICA WEST AIRLINES AT AUSTIN-BERGSTROM INTERNATIONAL AIRPORT	3600 PRESIDENTIAL BLVD AUSTIN TX 78719 2363	4512
10	RN103764544	REDDY ICE AUSTIN	7901 SPRINGDALE RD AUSTIN TX 78724 2425	2097
11	RN103783361	DIGITAL LETTERPRESS	1906 MIRIAM AVE AUSTIN TX 78722 1714	2759
12	RN103858346	FEDERAL EXPRESS MMR	2001 HOWARD LN AUSTIN TX 78728 7612	4215
13	RN105062772	CANON NANOTECHNOLOGIES	1807 W BRAKER LN STE C100 AUSTIN TX 78758 3610	3559
14	RN105520878	FEDEX GROUND SHIPPING CENTER AUSTIN	4117 MCKINNEY FALLS PKWY AUSTIN TX 78744 3944	4215
15	RN105807549	SILICON LABRITORIES AUSTIN	200 W CESAR CHAVEZ ST AUSTIN TX 78701 3886	3674
16	RN105872378	PSI URETHANES	10503 METROPOLITAN DR AUSTIN TX 78758 4950	3089
17	RN105876601	AUSTIN LIQUID WASTE PROCESSING FACILITY	828 LINGER LN AUSTIN TX 78721 3650	4952
18	RN106081060	PROGRAPHIX	807 STARK ST AUSTIN TX 78756 1508	3679
19	RN106119662	MINUTEMAN PRESS	3007 LONGHORN BLVD STE 110 AUSTIN TX 78758 7632	2752
20	RN106357775	UPS SUPPLY CHAIN SOLUTIONS	9400 FREIGHT LN STE B AUSTIN TX 78719 2301	4215
21	RN106359987	AUSTIN CAMPUS	12515 RESEARCH BLVD AUSTIN TX 78759 2228	3661

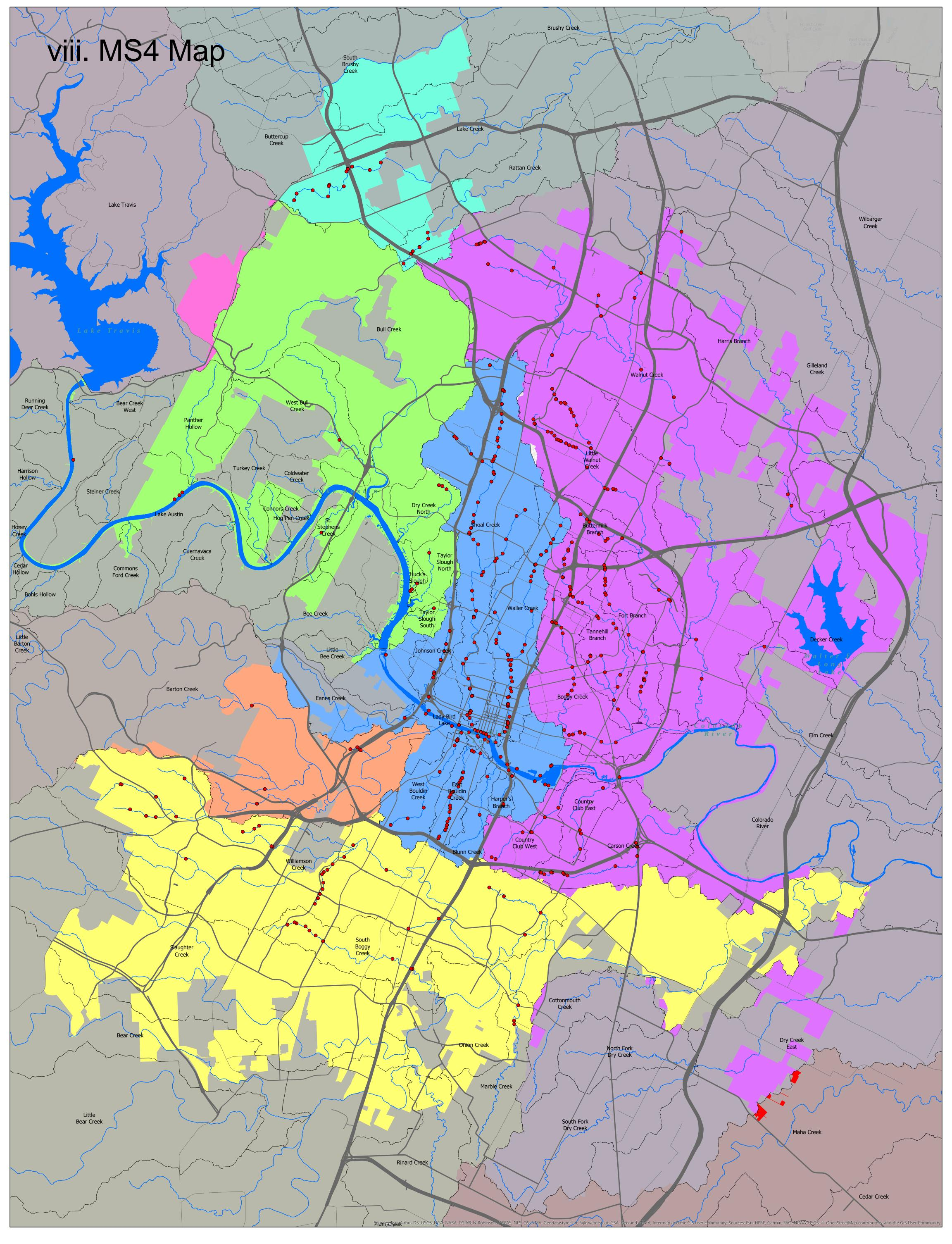
22	RN106381056	SPECIALTY COATING SYSTEMS AUSTIN SITE	1130 RUTHERFORD LN STE 260 AUSTIN TX 78753 6741	3999
23	RN106520497	INDEPENDENCE BREWING	3913 TODD LN AUSTIN TX 78744 1000	2082
24	RN106556640	SHOAL CREEK BUSINESS PARK	8812 SHOAL CREEK BLVD AUSTIN TX 78757 6818	5093
25	RN106560527	GREENSTREAM INTERNATIONAL AUSTIN	8619 WALL ST STE 620 AUSTIN TX 78754 4590	5093
26	RN106583800	AUSTIN INDEPENDENT SCHOOL DISTRICT	7200 BLUFF SPRINGS RD AUSTIN TX 78744 4833	4151
27	RN108588377	RESALE RESOURCE	10200 MCKALLA PL # 200 AUSTIN TX 78758 4491	5093
28	RN108754896	BURLESON ROAD FACILITY	7019 BURLESON RD AUSTIN TX 78744 3201	4953
29	RN109240895	MAGIC LEAP AUSTIN	9801 METRIC BLVD STE 100 AUSTIN TX 78758 5416	3827
30	RN109463216	NORTHWEST HOUSTON ARMED FORCES RESERVE CENTER	5102 EMMA BROWNING AVE AUSTIN TX 78719 3301	4231
31	RN110588399	EMERGENT GROUP	9601 DESSAU RD STE 103 AUSTIN TX 78754 3987	5093
32	RN110785169	AMAZONCOM SERVICES DAU2	7000 METROPOLIS DR AUSTIN TX 78744	4225
33	RN110859220	DUNAN MICROSTAQ	4120 FREIDRICH LN STE 225 AUSTIN TX 78744 1085	3629
34	RN110996527	PRIME NOW UTX9	4616 W HOWARD LN STE 750 AUSTIN TX 78728 6300	4225
35	RN111122016	ATX GLOBAL TRADING	4125 FELTER LN LOT 1 AUSTIN TX 78744 3209	5093
36	RN111129680	MV TRANSPORTATION	624 N PLEASANT VALLEY RD AUSTIN TX 78702 3945	4111
37	RN111131850	FEDEX EXPRESS AUSA	8233 INDUSTRY WAY AUSTIN TX 78744 1172	4215
38	RN111253340	DJO SURGICAL	9801 METRIC BLVD AUSTIN TX 78758 5508	3842
39	RN111321204	THOMAS REPROGRAPHICS	304 E 3RD ST AUSTIN TX 78701	2759
40	RN111368650	CANARCHY CRAFT BREWERY COLLECTIVE	10420 METRIC BLVD STE 150 AUSTIN TX 78758	2082
41	RN111456737	FLUENCE BIOENGINEERING, INC.	4129 COMMERCIAL CENTER DR STE 450 AUSTIN TX 78744	3646

# vii. TPDES Wastewater Facilities

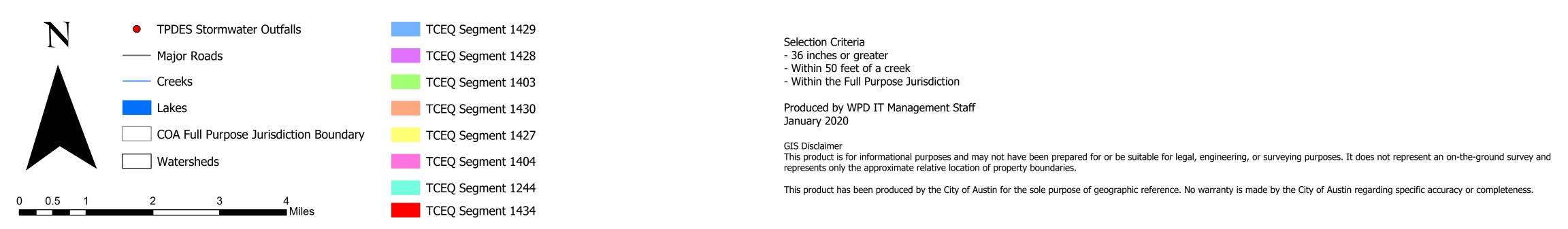
RN Number	Regulated Entity Name	Location	
RN104998729	101 COLORADO UNDERGROUND PARKING GARAGE	101 COLORADO ST AUSTIN TX 78701 4103	
RN106738024	4801 SHAW LANE PLANT SITE	4801 SHAW LN AUSTIN TX 78744 3902	
RN100519099	ALAMO CONCRETE PRODUCTS	2807 HOWARD LN AUSTIN TX 78728 7108	
RN100249549	ALAMO CONCRETE PRODUCTS SOUTH PLANT	4200 TODD LN AUSTIN TX 78744 1113	
RN103727301	AUSTIN BERGSTROM INTERNATIONAL AIRPORT ABIA	2716 SPIRIT OF TEXAS DR AUSTIN TX 78719 2353	
RN101526226	AUSTINS COLONY WWTP	TRAVIS COUNTY	
RN102095114	BALCONES WATER RECLAMATION PLANT	11207 SPICEWOOD PKWY AUSTIN TX 78750 3407	
RN102075595	BARTON CREEK WEST WSC	5000 PLAZA ON THE LK AUSTIN TX 78746 1069	
RN105233845	BLOCK 21	BOUNDED BY W 3RD ST TO THE NORTH, WEST 2ND ST TO THE SOUTH, GUADALUPE ST TO THE WEST AND LAVACA ST TO THE EAST	
RN100518471	CAPITOL AGGREGATES MAIN PLANT	1001 ED BLUESTEIN BLVD AUSTIN TX 78721 3519	
RN102290293	CENTEX MATERIALS OAK HILL	9706 SHALLOWFORD DR AUSTIN TX 78736 7780	
RN100250273	CENTEX MATERIALS SOUTH PLANT	817 E SAINT ELMO RD AUSTIN TX 78745 1229	
RN110754355	CITY OF AUSTIN PDC	6310 WILHELMAINA DELCO DRIVE AUSTIN TX 78752	
RN101522720	COMMANDERS POINT WWTF	14610 MANSFIELD DAM CT AUSTIN TX 78734 2064	
RN101586188	CUSTOM-CRETE REDI-MIX TERRY-O LANE	4433 TERRY O LN AUSTIN TX 78745 2039	
RN100219872	DECKER CREEK POWER PLANT	8003 DECKER LN AUSTIN TX 78724 3015	
RN101059673	FLINT HILLS RESOURCES AUSTIN TERMINAL	9011 JOHNNY MORRIS RD AUSTIN TX 78724 2012	
RN100843747	FREESCALE SEMICONDUCTOR ED BLUESTEIN SITE	3501 Ed Bluestein Blvd, Austin, TX	
RN101179521	HILL COUNTRY SPRINGS	10019 S IH 35 AUSTIN TX 78747 1765	
RN101522142	HUDSON HARBOR WWTP	ON HUDSON SHORE OF LAKE TRAVIS, APPROX 5 M NW OF THE INTERSECTION OF FM 620 & RM 2222	
RN100952860	ICU MEDICAL	3900 HOWARD LN AUSTIN TX 78728 6515	
RN110898467	LAKE HILLS CARWASH	1501 VILLAGE WEST DR AUSTIN TX 78733 1980	
RN101918316	LAKEWAY INN & MARINA	1097 LOHMANS CROSSING RD LAKEWAY TX 78734 4459	
RN102204542	LCRA OFFICE COMPLEX	3701 LAKE AUSTIN BLVD AUSTIN TX 78703 3503	
RN100641653	LOST CREEK WWTP	6104 1/2 TURTLE POINT DR AUSTIN TX 78746 7244	
RN102895232	OAK HILL CONCRETE BATCH PLANT	9704 SHALLOWFORD DR AUSTIN TX 78736 7780	
RN100815232	PARK AT BARTON CREEK WWTF	APPROX 1000 FT SOUTH OF INTERSECTION OF LOOP 360 AND MOPAC TRAVIS COUNTY TEXAS	
RN101495612	PLANT 1	4501 MCKINNEY FALLS PKWY AUSTIN TX 78744	
RN100843283	RIVER PLACE MUNICIPAL UTILITY DISTRICT	111 CONGRESS AVE AUSTIN TX 78701 4050	
RN100518026	SAMSUNG AUSTIN SEMICONDUCTOR	12100 SAMSUNG BLVD AUSTIN TX 78754 1903	
RN107852659	SAWYER RANCH 33	3702 HILLBROOK DR AUSTIN TX 78731 4042	
RN101607794	SOUTH AUSTIN REGIONAL WWTP	13009 FALLWELL LN DEL VALLE TX 78617 2829	
RN111273116	SPRINGDALE GREEN	1011 SPRINGDALE RD AUSTIN TX 78721	

### vii. TPDES Wastewater Facilities

RN101520500	STONEBRIDGE HEALTH CENTER	TRAVIS
RN103898185	STONEWALL RIDGE SUBDIVISION WWTP	LOCATED IN THE STONEWALL RIDGE SUBDIVISION OFF OF STONEWALL RIDGE LANE APPROX 500 FT SW OF THE INTERX OF STONEWALL RIDGE LN & BEE CAVES RD
RN105331755	TAYLOR LANE WWTP	APPROX 3 MI EAST OF FM 973 APPROX 1 MI NORTH OF FM 969 AND APPROX 1.7 MI WEST OF BURLESON RD IN TRAVIS COUNTY
RN106340904	TEXAS PARKS AND WILDLIFE DEPARTMENT	4200 SMITH SCHOOL RD AUSTIN TX 78744 3218
RN102912862	TRAVIS COUNTY MUD 4 BARTON CREEK WWTP	LOCATED APPROX 5.5 MI SE OF THE INTX OF ST HWY 71 AND FM 2244 0.5 MI S OF BARTON CREEK IN TRAVIS COUNTY
RN103151825	TRAVIS COUNTY MUD 4 SOUTH WWTP	FACILITY IS LOCATED APPROXIMATELY 13000 FT WNW OF THE INTX OF MOPAC EXPRESSWAY LOOP 1 AMD LOOP 360 CAPITOL OF TEXAS HIGHWAYS
RN101607901	WALNUT CREEK WWTP	7113 FM 969 RD AUSTIN TX 78724 6006
RN103014577	WILD HORSE RANCH WWTP	FACILITY IS LOCATED APPROX 4 800 FEET EAST OF THE INTERSECTION OF BLUE BLUFF ROAD AND LINDEL LANE AND APPROX 7 200 FEET NORTH OF THE INTERSECTION OF BLOOR ROAD AND FARM TO MARKET ROAD 973 IN AUSTIN TRAVIS COUNTY TEXAS



# City of Austin Stormwater Outfalls



## d. MCM 4. Pollution Prevention/Good Housekeeping for Municipal Operations

#### i. Pollution Prevention/Good Housekeeping Program

#### Inspection Program

#### Status of Implementation and Compliance

The Watershed Protection Department (WPD) screens a list of all City properties and facilities to identify and prioritize city locations that could potentially contribute pollutants in storm water runoff. Staff inspects these City properties and facilities on a rotational basis and provides training upon request of storm water best management practices to staff in various city departments.

During the reporting period, the following activities were accomplished:

- Conducted 11 site visits of City owned properties to verify compliance with storm water regulations
- Assisted City of Austin Parks and Recreation staff with end-of-season swimming pool
  water discharges at 12 city owned swimming pools by testing the water to ensure
  complete removal of chlorine prior to releasing the water to area waterways
- Assisted with special events; coordinating with event staff to identify appropriate BMP's and pollution prevention measures for each event
- Conducted 7 stormwater inspections at City of Austin Fleet Service Centers
- Conducted a stormwater facility inspection at the Austin Water Fuel Island on Koenig Land and a closure inspection for St. Johns Neighborhood Pool

#### Training Program

#### Status of Implementation and Compliance

A Compliance Plan was approved by the TCEQ Austin Region Office on August 5, 2020, following a Notice of Violation documented by the TCEQ during an audit conducted in January 2020. Reporting year FY22 is *Year 3* of the Compliance Plan and Permit *Year 4*.

Departments implementing training programs include:

Austin Fire Department

- Austin Resource Recovery Department
- Austin Water Utility
- Austin-Bergstrom International Airport
- Fleet Services
- Parks and Recreation Department
- Public Works Department
- Watershed Protection Department

During the reporting period, Compliance Plan Year 4, the following activities were accomplished:

- Training team meeting was held with each department to determine needs
- Verified key personnel within each department that will organize training
- Finalized customized training materials, activities, and schedules
- Initiated department-specific customized training activities
- No training requests to WPD were made by other departments during this period

MCM 4 Pollution Prevention and Good Housekeeping					
	for Municipal Operations FY22				
	City-Wide T	raining Pro	gram		
Activity/BMP	Quantifiable Target	Achievement	Completion	Departments	
Training program for employees responsible for daily operations at applicable municipal locations.	Conduct 1 training	Each department conducted 1 training for applicable employees	September 30, 2022	WPD, ARR, PWD, AFD, AUS, Fleet, PARD, AW	

All relevant departments succeeded in providing training to applicable employees for the first-year training requirement per the compliance plan. Team members are sharing experiences and considering training program improvements based on lessons learned during program development.

#### ii. Structural Control Maintenance

Please refer to MCM2, Section a. MS4 Maintenance Activities.

#### iii. Waste Handling

The City of Austin continues to properly dispose of waste that is removed from the MS4 and other municipal operations. This includes waste from the maintenance of storm water structural controls, floatables removed, and accumulations in storm sewer pipes and drains.

Material removed from the maintenance of City storm water structural controls is taken to an authorized landfill. When maintaining closed systems such as storm sewer pipes and drains, WPD vacuum trucks remove material and transport it to a WPD maintenance facility where the material is allowed to dewater in designated areas. The solids are taken to an authorized landfill.

ARR and PWD take all litter and debris picked up from the right of way and streets to an authorized landfill.

#### iv. Pesticide, Herbicide and Fertilizer Application

#### Status of Implementation and Compliance

The Integrated Pest Management (IPM) Program is a Citywide program that coordinates educational outreach activities and provides information to Texas Department of Agriculture licensed pesticide applicators, retail nurseries, the landscaping community, City land managers and staff, and the public to promote responsible pesticide, herbicide, and fertilizer management practices. The IPM Program is managed by WPD.

IPM plans are required to be submitted to WPD for review when one or more of the following conditions exist:

- as required in the land development review process
- when required by a City Board or City Council
- when land development occurs over the Barton Springs Zone
- when written into a development agreement
- on intensive landscape management sites such as athletic fields and golf courses

During the reporting period, the following activities were accomplished:

## MCM 4 Pollution Prevention and Good Housekeeping for Municipal Operations FY22

Pesticide, Herbicide, and Fertilizer Application

		- ,	1-1	
Activity/BMP	Quantifiable Target	Achievement	Completion	Department
IPM Plan	Review 100% of IPM	108 plans	September	WPD
Review	plans submitted	reviewed	30, 2022	
	through the	108 plans		
	development review	received		
	process.			
Distribute	10 locations	Distributed	September	WPD
Grow Green		information at 56	30, 2022	
educational		locations		
information				
Educate	1 class	Two class(es)	September	WPD
Landscape		held on Harmful	30, 2022	
Professionals		Algae in Austin's		
		Water related to		
		Lawn Care –		
		October; Grow		
		Green to Keep		
		Our Water Clean		
		May 2022		

- WPD Education staff distributed brochures and other IPM materials to the public, retailers, and City locations; all outreach materials are available at www.growgreen.org
   The Grow Green website received 128,976 hits during this period.
- Pest-related questions from citizens are responded to with a phone call or an email.
- Provided Structural Pest Control Service support:
  - Austin Water's Center for Environmental Research, a partnership of the City of Austin, The University of Texas at Austin, and Texas A&M University hosted the Texas Department of Agriculture Structural Pest Control Service's Austin area exams and classes on Texas A&M AgriLife Extension Service Agricultural & Environmental Safety Structural Pesticide Applicator Training (Technician) (Dr. Renchie) March 2, 2022 April 6, 2022 July 20, 2022 September 7, 2022 Texas A&M AgriLife Extension Service Agricultural & Environmental Safety Lawn & Ornamental (Landscape Maintenance) (Dr. Matocha) May 4, 2022 August 17, 2022 November 2, 2022 Texas A&M AgriLife Extension Service Agricultural & Environmental Safety Vegetation Management Category Training (Dr. Matocha) May 11, 2022 October 5, 2022

Texas A&M AgriLife Extension Service Agricultural & Environmental Safety Pest Category (Dr. Jones) March 23, 2022 June 15, 2022 August 31, 2022 Texas A&M AgriLife Extension Service Agricultural & Environmental Safety Termite Category (Dr. Jones) March 24, 2022 June 16, 2022 September 1, 2022 .These Structural Pest Control Service classes and exams are provided for Austin area pest control and landscape management businesses, local school district employees and local governmental agency staff involved in pest control and landscape maintenance. Structural Pest Control Service training emphasizes the use of Integrated Pest Management for pest control, termite control, structural fumigation and weed control to reduce the use of chemicals in the environment.

- Collaborated with the Texas A&M AgriLife Extension, Travis County on a Texas
   Department of Agriculture continuing education units training with focus on urban
   pest issues including landscape pest management, herbicides, and invasive brush
   control, minimizing pest pressures in turfgrass, turf diseases, oak wilt, and laws and
   regulations.
- Administered the internal IPM Program, providing guidance to various City departments related to pest management activities.

No changes to the SWMP related to MCM4 programs are being proposed at this time.

Name	Address	Department
Balcones Water Reclamation	11207 Spicewood Parkway, Austin 78750	Austin Water (AW)
Brushy Creek Regional East WWTP	3939 Palm Valley Boulevard, Round Rock 78665	AW
BRA-LCRA Brushy Creek West WWTP	1114 East Austin Avenue, Round Rock 78664	AW
Dessau WWTP	1601 Fish Lane, Austin 78753	AW
Hornsby Bend BMP	2210 South FM 973, Austin 78725	AW
Lost Creek WRP	6104 1/2 Turtle Point Road, Austin 78746	AW
PDC	6310 Willhelmina Delco Drive, Austin 78752	AW
PDC 210	6310 Willhelmina Delco Drive, Austin 78752	AW
Pearce Lane WWTP	16050 1/2 Pearce Lane, Del Valle 78617	AW
River Place WRP	8825 Big View Drive, Austin 78730	AW
South Austin Regional WWTP	1017 Fallwell Lane, Del Valle 78617	AW
Taylor Lane WWTP	7535 Taylor Lane, Manor 78653	AW
Thoroughbred Farms WWTP	8520 Citation Avenue Austin 78719	AW
Walnut Creek WWTP	7113 FM 969 Austin 78724	AW
Wild Horse Ranch WWTP	10621 Blue Bluff Lane Manor 78653	AW
COA Transporter	625 E 10th Street, STE 315,Austin 78701	AW
Albert R David WTP	3500 West 35th St 78703	AW
Berl L Handcox, Sr. WTP	6800 N FM 620 78726	AW
Albert H Ulrich WTP	1000 Forest View Dr 78746	AW
Emma Long Metro Park WTP	1706 City Park Rd 78730	AW
Waller Creek Center	625 E 10th Street 78701	AW
Glen Bell Service Center	4907 S Industrial Dr 78744	AW
Govalle Occupational & Development Center	911 Linger Lane 78721	AW
Webberville Service Center	2600 Webberville Rd 78702	AW
Tim Louviere Service Center	6301 B Harold Ct 78721	AW
North Service Center	901 Koenig Lane 78756	AW
Chicon	411 Chicon, Austin	Watershed Protection Department (WPD)

Waller Creek Tunnel	500 E. 12 <sup>th</sup> St, Austin 78701	WPD
Harold Court	6301 Harold Court, Austin 78721(Bldg C,H,E)	WPD
E 5th	2001 E. 5 <sup>th</sup> St, 78702	WPD
Sherman Lane	901 Dalton Lane Austin 78742	WPD
Dalton Lane	901 Dalton Lane Austin 78742	Public Works Department (PWD)
Meinardus	4411-A Meinardus Drive Austin 78744	PWD
Harold Court	6301 Harold Court Austin 78721	PWD
Kramer Lane	2412 Kramer Lane Austin 78758	PWD
Hornsby Bend Biosolids Management Plant	2210 FM 973, Austin 78725	Austin Resource Recovery (ARR)
Closed FM 812 landfill	10108 FM 812, Austin 78719	ARR
RRDOC	3810 Todd Lane, Austin 78744	ARR
RRDOC	2514 Business Center Drive, Austin 78744	ARR
Todd Lane	4108 Todd Lane	ARR
FS0031	5507 Fm 2222 Rd, Austin 78731	Austin Fire Department (AFD)
FS0002	506 W M LK Blvd,Austin 78701	AFD
FS0007	201 Chicon St, Austin 78702	AFD
FS0030	1021 W Braker Ln, Austin 78758	AFD
FS0040	12711 Harrisglenn Dr, Austin 78753	AFD
FS0023	1330 E Rundberg Ln, Austin 78753	AFD
FS0035	5500 Burleston Rd, Austin 78744	AFD
FS0010	3009 Windsor Rd, Austin 78703	AFD
FS0015	829 Airport Blvd, Austin 78702	AFD
FS0043	11401 Escarpment Blvd, Austin 78749	AFD
FS0001	401 E 5th St, Austin 78701	AFD
FS0006	1705 S Congress Ave, Austin 78704	AFD
FS0011	1691 Kinney Ave, Austin 78704	AFD
FS0044	11612 Four Iron Dr, Austin 78613	AFD
FS0026	6702 Wentworth Dr, Austin 78724	AFD

FS0039	7701 River Place Blvd, Austin 78726	AFD
FS0027	5401 Mc Carty Ln, Austin 78749	AFD
FS0016	7000 Reese Ln, Austin 78757	AFD
FS0022	5309 E Riverside Dr, Austin 78741	AFD
FS0003	201 W 30th St, Austin 78705	AFD
FS0034	10041 Lake Creek Pkwy, Austin 78729	AFD
FS0036	500 Ralph Ablanedo Dr, Austin 78748	AFD
FS0019	5211 Balcones Dr, Austin 78731	AFD
FS0024	5811 Nuckols Crossing, Austin 78744	AFD
FS0029	3704 Deer Ln, Austin 78749	AFD
FS0014	4305 Airport Blvd, Austin 78723	AFD
FS0008	8989 Research Blvd, Austin 78758	AFD
FS0041	11205 Harris Branch Pkwy, Austin78754	AFD
FS0004	1000 Blanco St, Austin 78703	AFD
FS0037	8700 W Sh 71, Austin 78735	AFD
FS0020	6601 Manchaca Rd, Austin 78745	AFD
FS0018	6369 Berkman Dr, Austin 78723	AFD
FS0033	9409 Bluegrass Dr, Austin 78759	AFD
FS0012	2109 Hancock Dr, Austin 78756	AFD
FS0045	9421 Spectrum Dr, Austin 78717	AFD
FS0042	2434 Cardinal Loop, Austin 78617	AFD
FS0028	2410 W Parmer Ln, Austin 78727	AFD
FS0025	5228 Duval Rd, Austin 78727	AFD
FS0009	4301 Speedway, Austin 78751	AFD
FS0038	10111 Anderson Mill Rd, Austin 78750	AFD
FS0032	2804 Montebello Rd, Austin 78746	AFD
FS0021	4201 Spicewood Springs Rd, Austin 78759	AFD
FS0005	1201 Webberville Rd, Austin 78721	AFD
FS0017	4128 S 1st St, Austin 78745	AFD
Service Center 05	714 East 8th Street, Austin 78701	Fleet Services

Service Center 06	1182 Hargrave St, Austin 78702	Fleet Services
Service Center 13	2412 Kramer Ln, Bldg A, Austin 78758	Fleet Services
Service Center 01	6301-A Harold Court, Austin 78721	Fleet Services
Service Center 08	4411-D Meinardus, Austin 78744	Fleet Services
Service Center 11	6301-J Harold Court, Austin Texas 78721	Fleet Services
Service Center 12	4108 Todd Lane, Austin Texas 78744	Fleet Services
Hielscher Tract Greenbelt	6801 La Crosse Ave., Austin 78739	Parks and Recreation Department
Tom Lasseter-South Lamar Neighborhood Park	3000 Del Curto Rd., Austin 78704	PARD
Walnut Creek Sports Park	7800 Johnny Morris Rd., Austin 78724	PARD
Edward Rendon Sr. Metro Park at Festival Beach	2101 Jesse E Segovia St., Austin 78702	PARD
Copperfield Neighborhood Park	1425 E Yager Ln., Austin 78753	PARD
Eastwoods Neighborhood Park	3001 Harris Park Ave., Austin 78705	PARD
Deer Park at Maple Run Preserve	4929 Davis Ln., Austin 78749	PARD
Manuel and Robert Donley Pocket Park	2301 Haskell St., Austin 78702	PARD
Brushy Creek Greenbelt	16533 Along Creek Cv. Austin 78717	PARD
Williams School Park	605 Blue Valley Dr., Austin 78748	PARD
North Star Greenbelt	11701 Tallow Field Way, Austin 78758	PARD
Montopolis Practice Fields	901 Vasquez St., Austin 78741	PARD
Murchison Pool	7022 Hart Ln., Austin 78731	PARD
Little Stacy Neighborhood Park	1500 Alameda Dr., Austin 78704	PARD
Gracywoods Neighborhood Park	12133 Metric Blvd., Austin 78758	PARD
Covert Park at Mount Bonnell	3800 Mount Bonnell Rd., Austin 78731	PARD
Lott Pocket Park	1180 Curve St., Austin 78702	PARD
Margaret Hoffman Oak Park	315 W Cesar Chavez St., Austin 78701	PARD
North Acres Greenbelt	1112 Hermitage Dr., Austin 78753	PARD
Mary Dawson Pocket Park	650 Dawson Rd., Austin 78704	PARD
Metz Neighborhood Park	2407 Canterbury St., Austin Texzas 78702	PARD
Barwood Neighborhood Park	606 Barwood Prk., Austin 78753	PARD
Millennium Center	1156 Hargrave St., Austin 78702	PARD
Symphony Square	1101 Red River St., Austin 78701	PARD

Tanglewood Neighborhood Park	11409 Rustic Rock Dr., Austin 78750	PARD
Tarrytown Neighborhood Park	2106 Tower Dr., Austin 78703	PARD
Trailhead Neighborhood Park	10984 Boulder Ln., Austin 78726	PARD
Bauerle Ranch at Slaughter Creek Greenbelt	2700 Lynnbrook Dr., Austin 78748	PARD
Ron Rigsby Pocket Park	1110 Little Elm Park, Austin 78758	PARD
Harris Triangle	2409 Windsor Rd., Ausin, 78703	PARD
Burnett "Blondie" Pharr Tennis Center	4201 Brookview Rd. Austin 78722	PARD
Morris Williams Golf Course	3851 Manor Rd., Austin 78723	PARD
Old San Antonio District Park	12110 Old San Antonio Rd., Austin 78652	PARD
Oak Springs School Park	2806 Goodwin Ave., Austin 78702	PARD
Oertli Neighborhood Park	12613 Blaine Rd., Austin 78753	PARD
Oakwood Cemetery	1012 E 16th St., Austin 78702	PARD
Peace Point at Town Lake Metro Park	2200 S Lakeshore Blvd., Austin 78741	PARD
Mayfield Park	3805 W 35th St., Austin 78703	PARD
Norman School Park	3901 Tannehill Ln., Austin 78721	PARD
North Cat Mountain Greenbelt	6801 Cat Creek Trl., Austin 78731	PARD
Odom School Park	1001 Sahara Ave., Austin 78745	PARD
Onion Creek Greenbelt	7004 Onion Creek Dr., Austin 78744	PARD
Old Bakery and Emporium	1006 Congress Ave., Austin 78701	PARD
Onion Creek Metro Park	8652 Nuckols Crossing Rd., Austin 78744	PARD
Sendera Mesa Neighborhood Park	4717 Davis Ln., Austin 78749	PARD
Onion Creek Wildlife Sanctuary	4435 E SH 71, Austin 78617	PARD
Nicholas Dawson Neighborhood Park	704 W James St., Austin 78704	PARD
Cherrywood Pocket Park	1600 E 34th St., Austin 78722	PARD
Dottie Jordan Neighborhood Park	2803 Loyola Ln., Austin 78723	PARD
Gregg Hill Park at Shoal Creek Greenbelt	4105 Jefferson St., Austin 78731	PARD
Janet Long Fish Park @ Harris Branch Greenbelt	13840 Dessau Rd., Austin 78660	PARD
Duncan Neighborhood Park	900 W 9th St., Austin 78701	PARD
Givens District Park	3811 E 12th St., Austin 78721	PARD
A.B. Dittmar Neighborhood Park	1009 W Dittmar Rd., Austin 78748	PARD
Gaines Greenbelt	4800 S Mopac Expy., Austin 78735	PARD

Gustavo "Gus" L. Garcia District Park	1201 E Rundberg Ln., Austin 78753	PARD
Onion Creek Soccer Complex	5600 E William Cannon Dr., Austin 78744	PARD
Mary Ireland Graves Dougherty Arts Center	1110 Barton Springs Rd., Austin 78704	PARD
Ellen Higgins Pocket Park	2711 Cameron Loop, Austin 78745	PARD
Colorado/Walnut Greenbelt	8001 Delwau Ln., Austin 78725	PARD
Alamo Pocket Park	2100 Alamo St., Austin 78722	PARD
Andrews School Park	2303 Loyola Ln., Austin 78723	PARD
Austin's Colony Neighborhood Park	14501 Lippincott St. Austin 78725	PARD
Comal Pocket Park	300 Comal St., Austin 78702	PARD
Legend Oaks Neighborhood Park	7724 Escarpment Blvd., Austin 78749	PARD
Brush Square (O. Henry Museum)	409 E 5th St., Austin 78701	PARD
Oak View Neighborhood Park	10902 Oak View Dr., Austin 78759	PARD
Northwest Balcones Neighborhood Park	10225 Talleyran Dr., Austin 78750	PARD
Northwest Recreation Center	2913 Northland Dr., Austin 78731	PARD
Lucy Read School Park	7509 Silvercrest Dr., Austin 78757	PARD
North Oaks Neighborhood Park	820 Plaza Dr., Austin 78753	PARD
Ortega School Park	5308 Chico St., Austin 78721	PARD
Pecan Springs School Park	3312 Rogge Ln., Austin 78723	PARD
Hubert C. Schroeter Neighborhood Park	11701 Big Trl., Austin 78759	PARD
Downs Mabson Fields	2816 E 12th St., Austin 78702	PARD
Dove Springs District Park	5801 Ainez Dr., Austin 78744	PARD
Latta Branch Greenbelt	7910 Beckett Rd., Austin 78749	PARD
Lamar Senior Activity Center	2874 Shoal Crest Ave., Austin 78705	PARD
Kennemer Pool	1031 Payton Gin Rd., Austin 78758	PARD
Goat Cave Karst Nature Preserve	3900 Deer Ln., Austin 78749	PARD
Jimmy Clay Golf Course	5400 Jimmy Clay Dr., Austin 78744	PARD
J.J. Seabrook Greenbelt	2000 Pershing Dr., Austin 78723	PARD
Oakwood Annex Cemetery	1509 E MLK Jr Blvd., Austin 78702	PARD
Hancock Golf Course	811 E 41st St., Austin 78751	PARD
John Trevino Jr. Metro Park at Morrison Ranch	9501 FM 969 Rd., Austin 78725	PARD
Hall/Goodnight Planting Strip	6305 Hall St., Austin 78757	PARD

Shinoak Valley Greenbelt	3900 Dry Creek Dr., Austin 78731	PARD
Meadow Lea Pocket Park	7300 S Congress Ave., Austin 78745	PARD
East Bouldin Creek Greenbelt	901 Bouldin Ave., Austin 78704	PARD
Heritage Oaks Neighborhood Park	2100 Parker Ln., Austin 78741	PARD
Sir Swante Palm Neighborhood Park	200 N IH 35 Svrd SB, Austin 78701	PARD
Shoal Beach at Town Lake Metro Park	707 W Cesar Chavez St., Austin 78701	PARD
Evergreen Cemetery	3300 E 12th St., Austin 78721	PARD
Conley-Guerrero Senior Activity Center	808 Nile St., Austin 78702	PARD
Highland Neighborhood Park and Reznicek Fields	403 W St Johns Ave., Austin 78752	PARD
Dick Nichols District Park	8011 Beckett Rd., Austin 78749	PARD
Kendra Page Neighborhood Park	2203 Blue Meadow Dr., Austin 78744	PARD
Joslin Neighborhood Park	2106 Cimaron Trl., Austin 78745	PARD
Eilers (Deep Eddy) Neighborhood Park	401 Deep Eddy Ave., Austin 78703	PARD
Mabel Davis District Park	3427 Parker Ln., Austin 78741	PARD
Emma Long Metro Park	1600 City Park Rd., Austin 78730	PARD
Elizabet Ney Museum	304 E 44th St., Austin 78751	PARD
South Boggy Creek Greenbelt	7701 Circle S Rd., Austin 78745	PARD
Southern Walnut Creek Greenbelt	6013 Loyola Ln, Austin 78724	PARD
Southland Oaks Neighborhood Park	3505 Green Emerald Ter., Austin 78739	PARD
Springbrook Park	1800 Picadilly Rd., Pflugerville, 78664	PARD
Waller Creek Greenbelt	703 E 6th St., Austin 78701	PARD
Walnut Creek Metro Park	12138 N Lamar Blvd, Austin 78758	PARD
Oakhill Neighborhood Park	5408 Southwest Pkwy., Austin 78735	PARD
Walsh Boat Landing	1600 Scenic Dr., Austin 78703	PARD
St. Edwards Greenbelt	7301 Spicewood Springs Rd., Austin 78750	PARD
Wooldridge Square	900 Guadalupe St., Austin 78701	PARD
Colorado River Park WIIdlife Sanctuary	5827 Levander Loop, Austin 78702	PARD
Little Zilker Neighborhood Park	2016 Bluebonnet Ln., Austin 78704	PARD
Musket Valley Neighborhood Park	11605 Bachman Dr., Austin 78754	PARD
MLK Station Neighborhood Park	2907 E MLK Jr Blvd., Austin 78702	PARD

Georgian Acres Neighborhood Park	500 E Powell Ln., Austin 78753	PARD
Upper Bull Creek Greenbelt	7800 Spicewood Springs Rd., Austin 78759	PARD
Longview Neighborhood Park	7609 Longview Rd., Austin 78745	PARD
Colony Park District Park	7201 Colony Loop Dr., Austin 78724	PARD
Waller Beach at Town Lake Metro Park	30 East Ave., Austin 78701	PARD
Davis Hill Neighborhood Park	3402 Davis Ln., Austin 78745	PARD
Circle C Ranch on Slaughter Creek	6301 W Slaughter Ln., Austin 78739	PARD
Caswell Tennis Center	2312 Shoal Creek Blvd., Austin 78705	PARD
George Washington Carver Museum	1161 Angelina St., Austin 78702	PARD
Canyon Vista Pool	8455 Spicewood Springs Rd., Austin 78750	PARD
Buttermilk Branch Greenbelt	7501 Bethune Ave., Austin , 78752	PARD
Bull Creek District Park	6701 Lakewood Dr., Austin 78731	PARD
Louis René Barrera Indiangrass Wildlife		
Sanctuary	9138 Blue Bluff Rd., Austin 78724	PARD
Shoal Creek Greenbelt	2600 N Lamar Blvd., Austin 78705	PARD
East Boggy Creek Greenbelt	5609 Stuart Cir., Austin 78721	PARD
Silk Oak Neighborhood Park	3204 Silk Oak Dr., Austin 78748	PARD
Doss School Park	7013 Northledge Dr., Austin 78731	PARD
South Austin Island	2205 S Congress Ave., Austin 78704	PARD
Hill School Park	8405 Tallwood Dr., Austin 78759	PARD
South Austin Neighborhood Park	1100 Cumberland Rd., Austin 78704	PARD
International Shores at Town Lake Metro Park	1800 S Lakeshore Blvd., Austin 78741	PARD
Hartford Triangle	1605 Ethridge Ave., Austin 78703	PARD
Hartford Planting Strip	2516 Hartford Rd., Austin 78703	PARD
The Circle Greenbelt	1300 The Circle, Austin 78704	PARD
South Austin Tennis Center	1000 Cumberland Rd., Austin 78704	PARD
Zilker Metro Park	2100 Barton Springs Rd., Austin 78746	PARD
Mary Moore Searight Metro Park	907 W Slaughter Ln., Austin 78748	PARD
Haskell House	1705 Waterston Ave., Austin 78703	PARD
Heath Eiland and Morgan Moss BMX Skate Park	1213 Shoal Creek Blvd., Austin 78701	PARD
William H. Russell Karst Preserve	3705 Deer Ln., Austin , 78749	PARD

Beverly S. Sheffield Northwest District Park	7000 Ardath St., Austin 78757	PARD
Crestland Triangle	715 W Crestland Dr., Austin 78752	PARD
Barton Creek Wilderness Park	3918 S Mopac Expy Svrd SB, Austin 78746	PARD
Barton Creek Greenbelt	3753 S Capital of Hwy., Austin 78746	PARD
Barrow Nature Preserve	7515 Step Down Cv., Austin 78731	PARD
Michael Butler Park at Town Lake Metro Park	1000 Barton Springs Rd. Austin 78704	PARD
Big Walnut Creek Nature Preserve	9221 E US 290 Hwy EB, Austin 78724	PARD
City of Austin/YMCA North Austin Community Rec Center	1000 W Rundberg Ln., Austin 78758	PARD
Bellingham Meadows Greenbelt	7601 E Parmer Ln., Austin 78653	PARD
Palma Plaza Pocket Park	1524 Palma Plz., Austin 78703	PARD
St. John Pocket Park	889 Wilks Ave., Austin 78752	PARD
Wooten Neighborhood Park	1500 Dale Dr., Austin 78757	PARD
Walter E. Long Metro Park	6620 Blue Bluff Rd., Austin 78724	PARD
Waterloo Neighborhood Park	500 E 12th St., Austin 78701	PARD
Boggy Creek Greenbelt	1114 Nile St., Austin , 78702	PARD
Blunn Creek Nature Preserve	1200 St. Edwards Dr., Austin 78704	PARD
Blunn Creek Greenbelt	1901 East Side Dr., Austin 78704	PARD
West Austin Neighborhood Park	1317 W 10th St., Austin 78703	PARD
Wooldridge School Park	1410 Norseman Ter., Austin 78758	PARD
Wunneburger Neighborhood Park	11901 Old San Antonio Rd., Austin 78652	PARD
Yates Pocket Park	6015 Felix Ave., Austin 78741	PARD
Grand Meadow Neighborhood Park	8022 Thaxton Dr., Austin 78747	PARD
Heron Hollow Pocket Park	801 Payton Gin Rd., Austin 78758	PARD
Wells Creek Greenbelt	13120 Metric Blvd., Austin 78727	PARD
Barrington School Park	400 Cooper Dr., Austin 78753	PARD
Williamson Creek West Greenbelt	6310 Brush Country Rd., Austin 78749	PARD
Williamson Creek East Greenbelt	4618 E William Cannon Dr., Austin 78744	PARD
Barton Hills School Park	2009 Homedale Dr., Austin 78704	PARD
Battlebend Springs Neighborhood Park	121 Sheraton Ave., Austin 78745	PARD
Houston School Park	5506 Tallow Tree Dr., Austin 78744	PARD

Ridgeline Neighborhood Park	2701 S Lakeline Blvd., Austin 78613	PARD
Bartholomew District Park	5201 Berkman Dr., Austin 78723	PARD
Balcones District Park	12017 Amherst Dr., Austin 78759	PARD
Austin Recreation Center	1301 Shoal Creek Blvd., Austin 78701	PARD
Austin High Tennis Center	1717 W Cesar Chavez St., Austin 78703	PARD
Archstone Pocket Park	4308 Staggerbrush Rd., Austin 78749	PARD
Stephenson Nature Preserve & Outdoor Education Center	7501 Longview Rd., Austin 78745	PARD
Gillis Neighborhood Park	2410 Durwood St., Austin 78704	PARD
Marble Creek Greenbelt	6605 E William Cannon Dr., Austin 78744	PARD
Lewis Mountain Ranch Neighborhood Park	8206 Lewis Mountain Dr., Austin 78737	PARD
Brook Crest Neighborhood Park	5932 E Stassney Ln., Austin 78744	PARD
Central Maintenance Complex at Town Lake Metro Park	2525 S Lakeshore Blvd., Austin 78741	PARD
Shipe Neighborhood Park	4400 Avenue G, Austin 78751	PARD
Sparky Pocket Park	3701 Grooms St., Austin 78705	PARD
Slaughter Creek Greenbelt	10003 S 1st St., Austin 78748	PARD
Michael Butler Shores at Town Lake Metro Park	200 S Lamar Blvd., Austin , 78704	PARD
Auditorium Shores at Town Lake Metro Park	800 W Riverside Dr., Austin 78704	PARD
Springdale Neighborhood Park	1175 Nickols Ave., Austin 78721	PARD
Springwoods Neighborhood Park	9117 Anderson Mill Rd., Austin 78729	PARD
St. Elmo School Park	4312 S 1st St., Austin 78745	PARD
Tahoe Trail Pocket Park	5205 Tahoe Trl., Austin 78745	PARD
Steck Valley Greenbelt	8403 Adirondack Trl., Austin 78759	PARD
Swede Hill Pocket Park	907 E 14th St., Austin 78702	PARD
Old Moore's Crossing Neighborhood Park	7420 Apperson St., Austin 78617	PARD
South Austin Senior Activity Center	3911 Menchaca Rd., Austin 78704	PARD
James A. Garrison District Park	6001 Menchaca Rd., Austin 78745	PARD
Big Stacy Neighborhood Park	700 E Live Oak St., Austin 78704	PARD
Commons Ford Ranch Metro Park	614 N Commons Ford Rd., Austin 78733	PARD
Mary Frances Baylor Clarksville Pocket Park	1811 W 11th St., Austin 78703	PARD

Brentwood Neighborhood Park	6710 Arroyo Seco, Austin 78757	PARD
Agave Neighborhood Park	5900 Sendero Hills Pkwy., Austin 78724	PARD
Pickfair Pocket Park	10904 Pickfair Dr., Austin 78750	PARD
Piney Bend Neighborhood Park	8601 Piney Creek Bnd., Austin 78745	PARD
Kealing School Park	1500 Rosewood Ave., Austin 78702	PARD
Lower Bull Creek Greenbelt	7806 N Capital of Texas Hwy., Austin 78731	PARD
Parque Zaragoza Neighborhood Park	2608 Gonzales St., Austin 78702	PARD
Patterson Neighborhood Park	4200 Brookview Rd., Austin 78722	PARD
Cherry Creek Neighborhood Park	3403 Silk Oak Dr., Austin 78748	PARD
Maggie Boatright Area of the Bull Creek Greenbelt	6958 Spicewood Springs Rd., Austin 78759	PARD
Gaines Park at Barton Creek Greenbelt	3918 S Mopac Expy Svrd., Austin 78746	PARD
Civitan Neighborhood Park	513 Vargas Rd., Austin 78741	PARD
Stratford Overlook Greenbelt	3006 Stratford Dr., Austin 78746	PARD
T.A. Brown Neighborhood Park	520 Northway Dr., Austin 78752	PARD
Colorado River Greenbelt	7503 Shelton Rd., Austin 78725	PARD
Mountain View Neighborhood Park	9000 Middlebie Rd., Austin 78750	PARD
Montopolis Neighborhood Park	1200 Montopolis Dr., Austin 78741	PARD
Vic Mathias Shores at Town Lake Metro Park	700 W Riverside Dr., Austin 78704	PARD
Westcreek Pocket Park	6044 Westcreek Dr., Austin 78749	PARD
Williamson Creek Central Greenbelt	5120 S 1st St., Austin 78745	PARD
West Bouldin Creek Greenbelt	1200 S 6th St., Austin 78704	PARD
Brownie Neighborhood Park	10000 Brownie Dr., Austin 78753	PARD
Caldwell Treaty Oak Park	507 Baylor St., Austin 78703	PARD
Davis/White Northeast Neighborhood Park	6705 Crystalbrook Dr., Austin 78724	PARD
Umlauf Sculpture Garden	605 Azie Morton Rd., Austin 78704	PARD
Norwood Tract at Town Lake Metro Park	1009 Edgecliff Ter., Austin 78704	PARD
Longhorn Shores at Town Lake Metro Park	60 S Pleasant Valley Rd., Austin 78741	PARD
Gaines Creek Neighborhood Park	4801 Republic of Blvd., Austin 78735	PARD
Gullett School Park	3105 Hunt Trl., Austin 78757	PARD
Lakeshore at Town Lake Metro Park	2200 S Lakeshore Blvd., Austin 78741	PARD

Holly Shores at Town Lake Metro Park	2711 Canterbury St., Austin 78702	PARD
Theckla Button Park	5613 Joe Sayers Ave., Austin 78756	PARD
Texas Oaks Neighborhood Park	9400 Oaks Dr., Austin 78748	PARD
Scenic Brook Pocket Park	7300 Oak Meadow Dr., Austin 78736	PARD
Schieffer Tract	3404 Hycreek Dr., Austin 78723	PARD
Buttermilk Neighborhood Park	7500 Blessing Ave., Austin 78752	PARD
College Row Pocket Park	1901 E 11th St., Austin 78702	PARD
Wood Street Settlement Button Park	702 Wood St., Austin 78703	PARD
Hill Country View Neighborhood Park	6901 Pasture Rd., Austin 78749	PARD
Upper Little Walnut Creek Greenbelt	8512 N IH 35 SVRD SB, Austin 78753	PARD
Davis Spring Special Park	9819 Neenah Ave., Austin 78717	PARD
Red Bluff Nature Preserve	5607 Harold Ct., Austin 78721	PARD
Rinard Creek Greenbelt	10625 1/2 Bradshaw Rd., Austin 78747	PARD
Country Club Creek Greenbelt	3109 Burleson Rd., Austin 78741	PARD
Elroy Neighborhood Park	7527 Elroy Rd., Austin 78617	PARD
Forest North Neighborhood Park	13320 Lyndhurst St., Austin 78729	PARD
Veterans Pocket Park	2200 Veterans Dr., Austin 78703	PARD
Zilker Nature Preserve	301 Nature Center Dr., Austin 78746	PARD
Decker Tallgrass Prairie Preserve	8001 Decker Ln., Austin 78724	PARD
Stillhouse Hollow Nature Preserve	7810 Sterling Dr., Austin 78731	PARD
Stoney Ridge Neighborhood Park	7000 Moores Crossing Blvd., Austin 78617	PARD
Riata Neighborhood Park	12401 Riata Trace Pkwy., Austin 78727	PARD
Ricky Guerrero Neighborhood Park	2006 S 6th St., Austin 78704	PARD
Harris Branch Neighborhood Park	11200 Farmhaven Rd., Austin 78754	PARD
Georgian Pocket Park	8803 Georgian Dr., Austin 78753	PARD
Lantana Neighborhood Park	7206 Rialto Blvd., Austin 78735	PARD
Dry Creek Greenbelt	6100 Constellation Cir., Austn, 78617	PARD
Astor Place Greenbelt	1716 Astor Pl., Austin 78721	PARD
Grey Rock Golf Course	7401 SH 45 EB, Austin 78739	PARD
Chestnut Pocket Park	2207 E 16th St., Austin 78702	PARD
Tannehill Branch Greenbelt	2403 E 51st St., Austin 78723	PARD

Pan American Neighborhood Park	307 Chicon St., Austin 78702	PARD
Earl J. Pomerleau Pocket Park	1906 Patton Ln., Austin 78723	PARD
Govalle Neighborhood Park	5200 Bolm Rd., Austin 78721	PARD
Bolm District Park	6700 Bolm Rd., Austin 78725	PARD
Pastor Edward Clarence Craig Jr. Neighborhood Park	4800 Copperbend Blvd., Austin 78744	PARD
Great Hills Neighborhood Park	10801 Sierra Oaks, Austin 78759	PARD
Convict Hill Quarry Neighborhood Park	6511 Convict Hill Rd., Austin 78749	PARD
Cook School Park	1505 Cripple Creek Dr., Austin 78758	PARD
Ponciana Neighborhood Park	5201 Freidrich Ln., Austin 78744	PARD
Lawrence Street Pocket Park	1805 Lawrence St., Austin 78741	PARD
Cunningham School Park	6213 Buffalo Pass, Austin 78745	PARD
Perry Neighborhood Park	4800 Fairview Dr., Austin 78731	PARD
Austin Memorial Park Cemetery	3000 Hancock Dr., Austin 78731	PARD
Triangle Commons Neighborhood Park	722 W 46th St., Austin 78751	PARD
Northern Walnut Creek Greenbelt	2611 Park Bend Rd., Austin 78758	PARD
Alderbrook Pocket Park	12444 Lamplight Village Ave., Austin 78758	PARD
Harpers Branch Creek Greenbelt	1405 Kenwood Ave., Austin 78704	PARD
Adams-Hemphill Neighborhood Park	201 W 30th St., Austin 78705	PARD
Ryan Planting Strip	6900 Ryan Dr., Austin 78757	PARD
Armadillo Neighborhood Park	910 Armadillo Rd., Austin 78745	PARD
Red Bud Isle	3401 Red Bud Trl., Austin 78746	PARD
Meadowview Triangle	414 W Crestland Dr., Austin 78752	PARD
Republic Square	422 Guadalupe St., Austin 78701	PARD
Bailey Neighborhood Park	1101 W 33rd St., Austin 78705	PARD
Scofield Farms Neighborhood Park	12901 Scofield Farms Dr., Austin 78727	PARD
Seiders Springs at Shoal Creek Greenbelt	1380 W 34th St., Austin 78731	PARD
Poquito Creek Greenbelt	1141 Poquito St., Austin 78702	PARD
Grackle Green Button Park	2700 Drury Ln., Austin 78722	PARD
Little Walnut Creek Greenbelt	6201 Springdale Rd., Austin 78723	PARD
Harris Branch Greenbelt	Montgomery St., Austin 78653	PARD

Fort Branch Creek Greenbelt	1143 Lott Ave., Austin 78721	PARD
Red Bluff Neighborhood Park	5805 Harold Ct., Austin 78721	PARD
Metcalfe Pocket Park	2648 Metcalfe Rd., Austin 78741	PARD
Woodland Pocket Park	1810 Woodland Ave., Austin 78741	PARD
Woodrow Pocket Park	5811 Woodrow Ave., Austin 78756	PARD
Mustang Button Park	6001 Guadalupe St., Austin 78752	PARD
Cooper Neighborhood Park	7410 Cooper Ln., Austin 78745	PARD
Westenfield Neighborhood Park	2008 Enfield Rd., Austin 78703	PARD
Carson Ridge Pocket Park	2405 Montopolis Dr., Austin 78741	PARD
Yett Creek Neighborhood Park	12538 Riata Vista Cir., Austin 78727	PARD
Clawson Neighborhood Park	3701 Clawson Rd., Austin 78704	PARD
Pillow School Park	8500 Rockwood Ln., Austin 78757	PARD
Pioneer Crossing Neighborhood Park	11544 Samsung Blvd., Austin 78754	PARD
Plummers Cemetery	1150 Blk of Springdale Rd., Austin 78721	PARD
Quail Creek Neighborhood Park	1101 Mearns Meadow Dr., Austin 78758	PARD
Ramsey Neighborhood Park	4301 Rosedale Ave., Austin 78756	PARD
Pease District Park	1100 Kingsbury St., Austin 78703	PARD
Marble Creek Neighborhood Park	6704 Zequiel Dr., Austin 78744	PARD
Reed Neighborhood Park	2614 Pecos St., Austin 78703	PARD
Reilly School Park	6001 Guadalupe St., Austin 78752	PARD
Rialto Neighborhood Park	7025 Rialto Blvd., Austin 78735	PARD
Ridge Oak Triangle	4621 Lake Vw., Austin 78731	PARD
Roberta Crenshaw Overlook at Shoal Beach at Town Lake Metro Park	201 W Cesar Chavez St., Austin 78701	PARD
Rosewood Neighborhood Park	2300 Rosewood Ave., Austin 78702	PARD
Roy G. Guerrero Colorado River Metro Park	400 Grove Blvd., Austin 78741	PARD
Roy Kizer Golf Course	5400 Jimmy Clay Dr., Austin 78744	PARD
Salt Springs Neighborhood Park	6401 E William Cannon Dr., Austin 78744	PARD
Sanchez School Park	64 Waller St., Austin 78702	PARD
Moccasin Neighborhood Park	6700 Halesboro Dr., Austin 78736	PARD
Williamson Creek West Greenbelt at Lantana	7259 Rialto Blvd., Austin 78735	PARD

Jamestown Neighborhood Park	8323 Jamestown Dr., Austin 78758	PARD
Volma Overton, Sr. Shores at Town Lake Metro		
Park	1200 W Cesar Chavez St., Austin 78703	PARD

#### e. MCM 5: Industrial and High-Risk Runoff

## i. Priorities and Procedures for Inspections and Implementing Control Measures

#### Status of Implementation and Compliance

The Watershed Protection Department (WPD), Austin Fire Department (AFD), Development Services Department, and Austin Water Utility (AW) implement industrial facility permitting and inspection programs that are supported by enforcement protocols. Details surrounding these programs have been established in the SWMP and accomplishments for each of the programs are discussed below.

### Watershed Protection Department

#### Status of Implementation and Compliance

#### Stormwater Discharge Permit Program

Specific commercial and industrial operations within the City of Austin full purpose jurisdiction are permitted to ensure compliance with City Codes that protect water quality. WPD also inspects entities covered under the program. Inspectors locate, verify, and monitor plumbing connections to the City storm sewer system and receiving waterways to prevent illegal discharges of commercial or industrial wastes. Inspectors also observe waste storage, handling, and disposal practices as well as verify and recommend best management practices to prevent pollutant discharges. The operational condition of water quality controls such as oil/grit separators, stormwater conveyances and ponds, and hazardous material interceptors are assessed.

#### TPDES Multi-Sector General Permit (MSGP) Inspection Program

WPD maintains records obtained from TCEQ Central Registry of facilities that have obtained coverage under the MSGP by submitting a Notice of Intent (NOI) or No Exposure Certification (NEC) to the TCEQ. WPD tracks permitted facilities that are discharging to the City's MS4 within the Austin full purpose jurisdiction.

Inspections are conducted by WPD staff of permitted NOI and NEC facilities on a routine basis. WPD also conducts desktop reviews of businesses that have submitted information to the State Comptroller's Office indicating that they are operating under a Standard Industrial Classification (SIC) that requires TPDES MSGP coverage. Facilities that appear to require coverage under the TPDES MSGP are scheduled for inspection.

The City does not conduct industrial and high-risk monitoring at these facilities and instead has chosen the option in the permit to conduct inspections at permitted facilities that maintain either an NOI or NEC.

#### Municipal Landfills Program

WPD is responsible for tracking remediation activities at selected sites. During the reporting period, WPD continued monitoring and mitigation activities when warranted at the following locations:

- Lott Avenue Dump Site This small dumping area was discovered in early 2010 as a
  result of a citizen complaint regarding trash in a tributary of Fort Branch Creek. After
  large areas of surface dumping were removed from the stream channel by WPD; buried
  waste was discovered in the banks of the creek in several areas. The waste appears to
  be ash from burned municipal-type waste. In 2012, the City began the design phase of
  remediation for the site and in FY22, the streambank stabilization waste removal project
  was completed.
- Butler Landfill The Butler Landfill is located on City parkland on the southern shore of Lady Bird Lake near the MoPac Expressway Bridge. The landfill was operated by the City from 1948 to 1967 exclusively for municipal waste. On May 6, 2022, the Texas Commission on Environmental Quality (TCEQ) issued an authorization to disturb the Butler Landfill. The City, working with contractor C3 Presents, initiated maintenance repairs of erosion of the landfill covering in July 2022.

During the reporting period, the following activities were accomplished:



### MCM 5 Industrial and High-Risk Runoff FY22 Stormwater Inspection Program

Activity/BMP	Quantifiable Target	Achievement	Completion	Department
Landfill Complaint Investigations	Respond to 100% of landfill complaints received	0 complaint investigations conducted 0 complaints received	September 30, 2022	WPD
City Stormwater Discharge Permit (High Risk Facilities)	Issue COA Stormwater Discharge Permit to 100% of identified high-risk operations in full purpose area	918 stormwater discharge permits issued (100%)	January 31, 2022	WPD
,	Inspect 10% of facilities with a City Stormwater Discharge Permit	133 stormwater discharge permit inspections conducted (15%)	September 30, 2022	WPD
TPDES TXR050000 and TXG110000	Inspect 20% of facilities with NOI or NEC	16 NOI inspections conducted (23%) 16 NEC inspections conducted (39%)	September 30, 2022	WPD
(Industrial Facilities)	Screen 100 unpermitted businesses from Comptroller's list for permit eligibility.	167 unpermitted businesses screened from Comptroller list		WPD

#### Summary of enforcement actions

- 3 Notices of Violation issued
- 0 Citations issued
- 0 Referrals to other enforcement agencies

Approximately 269.7 gallons and 0.05 cubic yards of pollutants were recovered as a result of inspections. There were no illicit plumbing connections detected and corrected during inspections by staff.

#### **Development Services Department**

#### Status of Implementation and Compliance

#### Underground Storage Tank (UST) Leak Protection Program

DSD continued to focus efforts on all permittable facilities with USTs found within the Barton Spring Zone (BSZ) and the full purpose city jurisdiction. DSD conducted inspections of identified facilities and new construction to ensure compliance with City Water Quality Code. Inspectors review the implementation of Best Management Practices (BMPs) for proper storage, monitoring, and leak detection activities. DSD recommended BMPs and provided educational materials applicable to each operation during permit renewals.

#### DSD UST Inventory for FY 22

55 UST Construction Permits110 UST Renewal Applications0 Identified USTs16 New USTs Installed

During the reporting period, the following activities were accomplished:

	MCM 5 Industrial and High-Risk Runoff FY22  Stormwater Inspection Program			
Activity/BMP	Quantifiable Target	Achievement	Completion	Department
Underground Storage Tank Construction Permits Reviewed	Review all UST Construction permits within 30 days	100% UST Construction permits reviewed within 30 days	September 30, 2022	DSD
UST Renewal Application (every 3 years)	Review all UST renewal applications within 30 days	85% UST renewal applications reviewed within 30 days	September 30, 2022	DSD
UST Facility Inspections	Inspect 90% UST facilities annually.	100% Inspections conducted	September 30, 2022	DSD
New UST Construction Inspections	Inspect 90% New UST installations annually.	100% new UST inspections conducted	September 30, 2022	DSD

#### Summary of enforcement actions

- 429 Notices of Violation issued
- 0 Citations issued
- 0 Enforcement actions over the BSRZ
- 1 Referrals to TCEQ

The New England Interstate Water Pollution Control Commission (NEIWPCC) gathered for the National Tanks Conference in Pittsburg, PA in September. The event brings together hundreds of underground storage tank (UST) / Leaking Petroleum Storage Tank (LPST) professionals, including tank inspectors, cleanup specialists, state, tribal, and territorial employees, federal regulators, and industry representatives. A Division Manager, Environmental Supervisor, and Sr. Inspection Specialist attended the conference for DSD. While there, they networked with industry professionals to learn about emerging issues, policy changes, new equipment, and UST site case studies. Staff shared valuable information learned to ensure the continuation of providing excellent, knowledgeable service to customers.

#### Austin Fire Department

#### Status of Implementation and Compliance

#### Aboveground Hazardous Materials Permit Program

AFD is responsible for the inspection and permitting (three-year permit term) of facilities that store or handle hazardous materials. During inspections, AFD reviews the facility's hazardous material storage, handling, and disposal practices and enforces City and International Fire Code (IFC) requirements.

AFD Aboveground Hazardous Materials Permit Program Inventory for FY22

3367 Permitted Locations

630 Tier II Permitted Sites

During the reporting period, the following activities were accomplished:

MCM 5 Industrial and High-Risk Runoff FY22  Stormwater Inspection Program				
Activity/BMP	Quantifiable Target	Achievement	Completion	Department
Inspections of locations with Hazardous Materials Permits	Inspect 300 locations	437 inspections conducted	September 30, 2022	AFD
Investigation of complaints at locations without and with Hazardous Material Permits.	Investigate 100% of all complaints	8 complaint investigations conducted 8 complaints received	Immediately to within five business days of the report, based on the severity reported by the complainant.	AFD

#### Summary of enforcement actions

746 Notices of Violation issued

0 Citations issued

#### ii. Industrial and High-Risk Inspection Program

The City of Austin does not conduct industrial and high-risk monitoring at facilities and instead conducts inspections at permitted facilities maintaining either an NOI or NEC. Inspections will be conducted once per permit term to verify compliance with TXR050000. Please refer to the section above *Priorities and Procedures for Inspections and Implementing Control Measures* for further information on the industrial inspection program.

No changes to the SWMP related to MCM5 programs are being proposed at this time.

#### f. MCM 6: Construction Site Stormwater Runoff

#### i. Requirements for Structural and Non-Structural BMPs

#### Status of Implementation and Compliance

Development Services Department (DSD) staff continued the site plan review program functions within the City's planning jurisdiction (see MCM2). DSD environmental inspection staff inspects permitted site development plans, subdivision, and utility construction projects within the City full purpose areas and the ETJ for compliance with water quality regulations. Inspectors review compliance with water quality zones, impervious cover limitations, erosion and sedimentation controls, site disturbance areas, permanent final stabilization, cut and fill, water quality controls, spoil disposal, storm sewer discharges, wastewater restrictions, and roadway requirements.

#### ii. Inspection of Construction Sites and Enforcement Requirements

#### Status of Implementation and Compliance

DSD staff is responsible for inspecting construction projects to ensure compliance with plans approved by the City based on code and criteria manual requirements. There are several "called" inspections during construction that the contractor schedules with DSD. These may include pre-construction, pre-pour, interim tree, and final inspections. Routine commercial and residential inspections are also conducted during active construction.

#### DSD Construction Inspection Inventory during FY22

1359 active commercial sites

893 active residential sites

During the reporting period, the following activities were accomplished:

B	OFAI	(A)
$\left( \cdot \right)$	M	) <u>,</u> )
13	ONDED	333/

## MCM 6 - Construction Site Stormwater Runoff FY22

Activity/BMP	Quantifiable Target	Achievements	Completion	Department
Routine Inspections	Monthly inspections of 80% active commercial sites	99% commercial site inspections conducted (15993)	September 30 <sup>th</sup> , 2022	DSD
Routine Inspections	Monthly inspections of 80% active residential sites	71% residential site inspections conducted (10679)	September 30 <sup>th</sup> , 2022	DSD
Complaints	Respond within 24 hours (or next business day) to 90% complaints	1062 complaint inspections	September 30 <sup>th</sup> , 2022	DSD
Pre- construction Meeting	Conduct pre- construction meeting within 3 business days of request	100% pre- construction meetings held in 3 business days	September 30 <sup>th</sup> , 2022	DSD

#### Summary of enforcement actions

- 234 Stop Work Orders issued
- 2 Misdemeanor Citations issued
- 358 Misdemeanor Affidavits filed to Municipal court for Environmental and Sound Enforcement 373 Referrals to other enforcement agencies

Trending national staffing shortages have affected DSD. DSD had to hire staff that require more training. Environmental complaints and monthly inspections have increased significantly (complaints up 114% from FY21) which has affected the inspection of active residential sites. Staff development has improved from previous years and commercial monthly inspections performance has increased.

#### iii. Education and Training for Construction Site Operators

#### Status of Implementation and Compliance

The City continues to provide educational information related to storm water management techniques such as erosion and sedimentation controls, construction sequencing, permanent water quality controls, and site restoration activities.

DSD continues to regularly meet with the Home Builders Association and the Infill Coalition Association. DSD also meets in-person with contractors when they call for assistance.

Monthly meetings with WPD, Arborist, Water Quality Review, Environmental Review and SSI were established and continue to occur. Presentations were provided to stakeholders and the community providing further engagement and educational opportunities..

The City hosts Austin Environmental Inspections Lunch and Learn on a bi-monthly basis for all citizens and stakeholders. The sessions include interactive presentations related to erosion and sedimentation controls, construction site stabilization, water quality resources, tree protection, and environmental enforcement.

#### iv. Notification of Requirements to Construction Site Operators

#### Status of Implementation and Compliance

A Pre-Construction meeting is conducted with the owner's representative, engineer, contractor, and relevant inspection staff. All parties review and discuss details and requirements of construction phase activities. DSD staff reviews the approved erosion and sediment control plan and confirms the placement of all approved temporary and permanent Best Management Practices (BMPs) which include erosion controls, water quality structures, drainage features, and permanent stabilization.

During the reporting period, DSD continued to conduct Pre-Con meetings with developers and construction site operators and provided a Pre-Con handout (see following page) during the one-on-one pre-construction meeting. On May 5, 2022, the MS4 Coordinator attended a DSD pre-con and WPD retention irrigation pre-con at the new H-E-B project on Nutty Brown Road. DSD met with site owners, contractors, engineers, and consultants and verbally reviewed the requirements on the Pre-Con checklist. TCEQ Construction General Permit and City permit statuses were verified at the beginning of the meeting. The thorough pre-con review covered SWP3 requirements, postings, inspection frequency, etc. WPD covered expectations and reviewed the plan sheets with engineers and contractors.

No changes to the SWMP related to MCM6 programs are being proposed at this time.



## 6310 Wilhelmina Delco Dr. Austin, Texas 78752

http://www.austintexas.gov/environmentalinspections

# Pre-Construction Meeting Handout (Commercial Sites & Subdivisions)

Date:	
Site Name:	_
Site Address:	-
Permit Number:	-
TPDES: txr	
Environmental Inspector:	
Acknowledgement that Pre-Construction Handout was reviewed by a City of Austin Envi	ronmental Inspector
Date:	
Superintendent Name:	
Superintendent Signature:	

### **City of Austin Pre-Construction Checklist**

## ENVIRONMENTAL INSPECTIONS COMMERCIAL SITES & SUBDIVISIONS



#### **Pre-Construction Meeting Requirements**

110-00	mistraction recetting requirements
	All permits must be approved, released and signed by Land Use Review
	Acquire a Barton Springs Zone (BSZ) operating permit, if required
	All applicable permits and notices must be posted at site entrance or location visible to the public
	Copy of approved plans on site
	Appropriate phase of temporary Erosion and Sedimentation Controls (ESC) must be installed per plans
	Tree protection must be installed per plans prior to clearing and grading activities
	<ul> <li>Changes to Tree Protection Plan must be approved by the Development Assistance Center (DAC)</li> </ul>
	<ul> <li>Where trees are to be fertilized prior to construction activity, documentation is required prior to</li> </ul>
	the pre-construction meeting
	*The City of Austin encourages the preservation of trees and under-story plants that are not specifically
	designated for preservation on approved plans*
Storm	Water Pollution Prevention Plan (SWP3) Requirements
	SWP3 shall be accessible on site, or a posted Construction Site Notice (CSN) must describe the location
	of the SWP3 if off site
	SWP3 must be made readily available upon request, or no later than within 24 hours if stored off site
	An owner representative is required to inspect controls daily and log entries
	<ul> <li>Every 14 days, and within 24 hours after a ½" or greater rainfall event</li> </ul>
	OR
	<ul> <li>Once weekly regardless of a rainfall occurrence</li> </ul>
	Owner representative can be a Licensed Engineer, a person supervised by a Licensed Engineer, a
	Certified Inspector, or an Inspector in Training (IT)
	Update site map and other SWP3 information as site conditions change
	Provide electronic copies of SWP3 reports immediately upon the request of the Environmental Inspector
	Environmental Inspector will perform SWP3 audits biannually or as deemed necessary
Tempo	orary Erosion and Sediment Controls (ESC) and other BMPs
	ESCs shall be phased for effectiveness and maintained throughout the life of the permit
	Minor adjustments can be made to the ESC plan without a site plan correction/ revision at the discretion
	of the Environmental Inspector
	Environmental Inspector shall request the installation of additional controls, if deemed necessary
	Rough cut ponds shall serve as temporary sediment traps- constructed as the first item in the Sequence
	of Construction
	Install and maintain Construction Site Entrance to prevent tracking- if tracking occurs off site take
	corrective action immediately
	Any off site discharge of water must comply with City Code (contact Environmental Inspector prior to
	de-watering activities)
	<ul> <li>Settling tanks, filter bags, or pits recommended</li> </ul>
	A de-watering plan may be required
	Install lined concrete wash-out area- properly dispose of materials once solidified
	Perform dust control measures as needed
	Maintain good housekeeping at all times and keep trash and debris contained
	Keep oil, hazardous material, and other liquids labeled, covered, and stored on secondary containment
	Store port-o-johns on level ground, outside of drainage pathways, ROW, and Critical Root Zones

☐ Initiate temporary/ permanent stabilization when construction ceases in disturbed area for more than

14 days

Constru	uction Activity Requirements
	Construction activity must follow the Sequence of Construction in approved site plan
	Limits of Construction (LOC), haul roads, staging & other designated areas must follow approved plans
	Construction adjacent to creeks shall comply with requirements for construction in waterways
	Coordinate with other departments for approval to construct within drainage easements, floodplain,
	setbacks, ROW, etc.
	Development must be consistent with approved plans- any changes, additions, and/ or deletions will
	require all site plan corrections/ revisions to show as-built conditions
	Any spoil/ fill material disposed off-site within the city limits out to 5-mile Extra Territorial Jurisdiction
	(ETJ) of Austin must be disposed of at a permitted site
	<ul> <li>Notify Environmental Inspector prior to disposal</li> </ul>
	<ul> <li>Retain copy of disposal site permit and receipt</li> </ul>
	All on-site temporary and permanent fill areas must comply with the location, depth, and limits on
	approved site plan
	All Water Quality Facilities must be constructed per approved site plan
	o Environmental Inspector shall be notified to conduct benchmark inspections, or contractor shall
	uncover and allow viewing of all components not seen during construction (upon request)
	<ul> <li>Water Quality facilities must be complete, functional, and revegetated prior to final inspection</li> </ul>
	Spills less than 5 gallons is the site operator's responsibility
	<ul> <li>Contact City of Austin Spill Response (and TCEQ if applicable) for spills that are 5 gallons or more</li> </ul>
Project	Acceptance
	All site plan corrections/ revisions must be approved
	Submit an approved Engineer's Concurrence Letter (ECL)
	Final inspection conducted by Environmental Inspector within approximately 48 hours of approved ECL
	submittal
	Final inspection punch list items complete
	Water Quality structures complete and fully functional
	Temporary Certificate of Occupancy (TCO) may be issued prior to final stabilization, with the approval of
	the Environmental Inspector
	Certificate of Occupancy (CO) or Certificate of Compliance (CC) shall be issued once final stabilization
	requirements are satisfied, or a Developer's Contract is in place
	Final Stabilization requirements satisfied
	$\circ$ 95% revegetation, 1 ½ " tall grass, per approved permanent seed mix/ sod on site plan
	AND/ OR
	<ul> <li>Landscape requirements met according to approved site plan</li> </ul>
	<ul> <li>Provide Landscape Concurrence Letter</li> </ul>
	<ul> <li>Utilization of appropriate top soil</li> </ul>
	<ul> <li>No bare areas exceeding 10 SF</li> </ul>
	<ul> <li>Cool season and annual grasses will not be accepted as permanent revegetation</li> </ul>
	Temporary ESC and accumulated sediment must be removed from site
	Developer's Contract in place if final stabilization not complete at end of project
	Developer's contract issued for a 4 month period
	o If executed between Sep. 15 <sup>th</sup> and Dec. 15 <sup>th</sup> and requiring Bermuda grass, developer/ owner can
	request 1, 4 month extension
	<ul> <li>If executed for a project requiring native grasses, developer/ owner can request 1, 8 month</li> </ul>
	extension
	Fiscal Release (ESC fiscal will not be released until final permanent stabilization requirements have been satisfied)

#### **Violations and Enforcement Procedures**

- ☐ Violations will be handled as followed
  - Verbal warning
  - Written warning with re-inspection fee
  - o Stop Work Order (SWO) with re-inspection fee (officially initiating the enforcement process)
  - o Citation and criminal penalties up to \$2000 per day per violation
  - SWO and/ or Citation may result in all associated permits being placed on hold allowing no further work or inspections until issues are resolved
  - \*Environmental Inspector can bypass or duplicate any of these steps at their discretion, depending on the severity of the violation\*
  - \*\*Priority violations may result in an immediate Stop Work Order (SWO) or issuance of a citation\*\*
- ☐ A re-inspection fee will be issued if the Environmental Inspector has to make repeat site visits for:
  - o Pre-construction Meetings
  - Non-permitted Sites
  - Release of a Violation or Stop Work Order (SWO)
  - o Release of an Ordinance Violation
  - Inspection of Water Quality Facility
  - o Final Inspection
  - Complying with terms of Developer's Contract
- ☐ Examples of Routine Violations
  - o Failure to perform maintenance and/ or repair temporary ESC after disturbance or rainfall event, or as directed by the Environmental Inspector
  - o Failure to make plan revisions to temporary ESC as directed by Environmental Inspector
  - o Tracking of soil, base materials, gravel, or paving materials onto roadway
  - o Failure to maintain tree protection
  - o Failure to maintain good housekeeping
- □ Examples of Priority Violations
  - o No permit for development or other related construction activities
  - Failure to have pre-construction meeting
  - o Failure to follow Sequence of Construction
  - o Any disturbance outside Limits of Construction
  - Clearing, grading, or filling beyond what is delineated on approved site plan resulting in damage to trees, natural areas, Critical Environmental Features (CEFs), or immediate water quality degradation
  - Occupancy of a building, parking lot, or proposed improvements prior to final inspection and release from Environmental Inspector
  - o Removal of protected trees without a permit
  - Offsite discharge of silt or other pollutants, particularly in the Barton Springs Zone (BSZ)
  - Failure to comply with a Stop Work Order (SWO)

#### **ATTACHMENT 1**



#### **City of Austin Contacts/ Other Information**

Development Assistance Center (DAC): 512-974-6370

http://www.austintexas.gov/department/development-assistance-center

Land Use Review: 3-1-1

http://austintexas.gov/department/land-use-review

Community Tree Preservation: 3-1-1

http://austintexas.gov/department/community-tree-preservation

City Arborist Information: 3-1-1 <a href="http://austintexas.gov/cityarborist">http://austintexas.gov/cityarborist</a>

Building Plan Review: 3-1-1

http://austintexas.gov/buildingreview

Building Inspections: 3-1-1

http://austintexas.gov/page/building-inspections

Building Permits Service Center: 3-1-1

http://austintexas.gov/department/building-permits

Sites & Subdivisions Inspections: 3-1-1

http://www.austintexas.gov/page/commercial-site-and-subdivision-inspections

Right-of-Way Inspection: 512-974-7828

https://austintexas.gov/rowman

Public Works Department: 512-974-7065

http://www.austintexas.gov/department/public-works

Austin Water Utility: 512-972-1000

http://www.austintexas.gov/department/water

Watershed Protection: 512-974-3350

http://www.austintexas.gov/department/watershed-protection

Landscape Inspections: 512-974-6486

http://www.austintexas.gov/environmentalinspections

Integrated Pest Management: 512-974-2581

http://www.austintexas.gov/imp

Spills Response: 512-974-2550

http://www.austintexas.gov/content/spills-and-response

City of Austin Municipal Code:

https://library.municode.com/TX/Austin

**Barton Springs Zone Operating Permits:** 

https://www.austintexas.gov/sites/default/files/files/Planning/Applications Forms/Barton Springs Zone Annual Operating Permit.pdf

Frank Delaplane: 512-974-2124

Justin Rolen: 512-974-3047

#### **Void and Water Flow Mitigation Rule Summary & Contact Information**

Section 1.12.0 of the Environmental Criterial Manual Item No. 658S of the Standard Specifications Manual Item Nos. 658S-1 through 658S-7 of the Standard Details Manual

#### City of Austin contacts for rule questions:

Environmental Resource Management Watershed Protection Department

Scott Hiers Saj Zappitello

Phone: 512-974-1916 Phone: 512-974-1977

Email: <a href="mailto:scott.hiers@austintexas.gov">saj.zappitello@austintexas.gov</a>

Lindsey Sydow Radmon Rice

Phone: 512-974-2746 Phone: 512-974-3429

Email: <u>lindsey.sydow@austintexas.gov</u> Email: <u>radmon.rice@austintexas.gov</u>

Effective Date: April 22, 2008

Where is it applied? City of Austin limits and ETJ

#### For more information:

Visit <a href="http://www.austintexas.gov/">http://www.austintexas.gov/</a> (The City of Austin website) Click 'Development', under 'Residents' click 'Online Tools & Resources'.

For online posting of the rules: under City Codes, choose 'Technical Criteria Manuals', click on 'Environmental Criteria Manual', go to Section 1.12.0.

For City of Austin Standard Specifications Item No. 658S and Standard Details: go to Standard Spec, Series 600, and Standards, Series 600.

For more information: a printed summary of FAQs is available from your Environmental Inspector by request.



#### **ATTACHMENT 2**

#### **TCEQ Fact Sheet**

Texas Commission on Environmental Quality (TCEQ) Construction General Permit No. TXR150000

#### What Activities Need TCEQ Construction General Permit (CGP) Coverage?

You need permit coverage if:

- Your construction activities will disturb one or more acres, or
- Less than one acre is disturbed, but your site is part of a larger common plan of development or sale with the potential to cumulatively disturb one or more acres.

#### Who's Responsible for Getting Permit Coverage?

**T**itle to the property does *not* determine permitting obligations.

It is the **operator** that is responsible for obtaining permit coverage. The operator is the party or parties that either individually or taken together meet the following two criteria:

- They have operational control over the site specifications (including the ability to make specification modifications);
- They have day-to-day operational control of those activities at the site necessary to ensure compliance with plan requirements and permit conditions (e.g. are authorized to carry out activities identified in the plan).

At a typical commercial construction site, the owner will meet the first criteria of an "operator" and the general contractor(s) will meet the second criteria. If so, both the owner and the general contractor(s) must obtain permit coverage.

At a residential development, a developer may construct roads and install utilities, while builders do construction on individual lots. The developer and the builder will both meet the criteria of an "operator" and must obtain permit coverage.

A builder who controls his own plans and specifications, disturbs less than 1 acres but is part of a larger common plan of development of sale (e.g. a subdivision), must still obtain permit coverage.

#### What Will You Need To Do?

#### **Large Construction Sites**

If you operate a construction project that will disturb 5 or more acres you must:

- Obtain a copy of the TCEQ CGP (TPDES Permit no. TXR150000),
- Develop and implement a Storm Water Pollution Prevention Plan (SWP3) covering the entire site or all portions of the site for which you are the operator,
- Complete and submit a Notice of Intent (NOI) to TCEQ and forward a copy of the NOI to the City of Austin (the local MS4) prior to the commencement of construction, and
- Post copy of the CSN at the work site, or a construction sign that includes your permit number, a contact name and phone number, a project description and the location of the SWP3.

FACT SHEET-0603Rev2014

#### **Small Construction Sites**

#### If you operate a construction project that will disturb 1 or more acres, but less than 5 acres, you must:

- Obtain a copy of the TCEQ CGP (TPDES Permit no. TXR150000),
- Develop and implement a Storm Water Pollution Prevention Plan (SWP3) covering the entire site or all portions of the site for which you are the operator,
- Complete and post a construction site notice,
- Forward a copy of the construction site notice to the City of Austin (the local MS4) prior to the commencement of construction.

Unless notified to the contrary, operators are authorized to discharge storm water from construction activities under the terms and conditions of the permit, (7 days) after the date that the NOI is postmarked or if utilizing electronic submittal, prior to commencing construction activities.

**Note:** Construction projects that disturb less than 1 acre, but are part of a common plan development that will disturb 5 or more acres, must follow the guidance for **large construction sites**. If the construction project is part of a common plan of development will disturb 1 or more acres, but less than 5 acres, the guidance for **small construction sites** must be followed.

**Note:** Erosion and Sedimentation Control Plans required by the City of Austin **are not substitutes** for the TCEQ required Storm Water Pollution Prevention Plans (SWP3).

#### Where do you submit your information?

#### The completed NOI must be mailed to the following address:

Texas Commission on Environmental Quality (TCEQ)

**Wastewater Permitting Section** 

Storm Water & Pretreatment Team; MC - 228

P.O. Box 13087

Austin, Texas 78711-3087

An application fee of \$325 or \$225-Electronic, must be submitted with each NOI and the application fee should be submitted separately to one of the following addresses:

#### By Regular U.S. Mail:

Texas Commission on Environmental Quality (TCEQ)

**Financial Administration Division** 

Revenue Section MC-214

P.O. Box 13087

Austin, TX 78711-3087

#### By Electronic Steers:

Texas Commission on Environmental Quality (TCEQ)

www.tceq.state.tx.us/steers

**Steers Participation Agreement Form** 

### A copy of the NOI and the Construction Site Notice must be mailed to the City of Austin at the following address:

Lee C. Lawson City of Austin - WPD/FOD P.O. Box 1088 Austin, Texas 78767

#### **How Can You Get More Information?**

Information, forms and documents are available through the TCEQ storm water web site at www.tceq.state.tx.us.

#### Additional guidance can also be obtained by calling Lee C. Lawson at 974-3348.

**Note:** The City of Austin has provided this information for **educational purposes only**. The City of Austin does not enforce the TCEQ Construction General Permit requirements.



# 6310 Wilhelmina Delco Dr. Austin, Texas 78752

http://www.austintexas.gov/environmentalinspections

# Pre-Construction Meeting Handout (Residential Sites)

Date:	
Site Name:	
Site Address:	
Permit Number:	-
TPDES: txr	
Environmental Inspector:	
Acknowledgement that Pre-Construction Handout was reviewed by a City of Austin Enviro	onmental Inspector:
Date:	
Superintendent Name:	
Superintendent Signature:	

### **City of Austin Pre-Construction Checklist**

## ENVIRONMENTAL INSPECTIONS RESIDENTIAL SITES



#### **Pre-Construction Meeting Requirements**

	<u> </u>
	All permits must be approved, released and signed by Residential Plan Review
	Site plan exemption must be approved for any cut/fill or retaining walls over 4', or permit issued by the
	Development Assistance Center (DAC) (if applicable)
	All applicable permits and notices posted at site entrance or location visible to the public
	<ul> <li>Sites with disturbance over 1 acre are subject to Texas Commission on Environmental Quality</li> </ul>
	(TCEQ) rules and regulations
	Erosion and Sedimentation Controls (ESC) must be installed prior to clearing and grading activities
	Tree protection must be installed prior to clearing and grading activities
	All controls must be inspected and approved before any construction activities can commence, including
	forming for layout
	*The City of Austin encourages the preservation of trees and under-story plants that are not specifically
	designated for preservation on approved plans*
Storm	Water Pollution Prevention Plan (SWP3) Requirements (for disturbance over 1 acre)
	SWP3 shall be accessible on site, or a posted Construction Site Notice (CSN) must describe the location
	of the SWP3 if off site
	SWP3 must be made readily available upon request, or no later than within 24 hours if stored off site
	An owner representative is required to inspect controls daily and log entries
	Every 14 days, and within 24 hours after a ½" or greater rainfall event
	OR
	Once weekly regardless of a rainfall occurrence
	Owner representative can be a Licensed Engineer, a person supervised by a Licensed Engineer, a
	Certified Inspector, or an Inspector in Training (IT)
	Update site map and other SWP3 information as site conditions change
	Provide electronic copies of SWP3 reports immediately upon the request of the Environmental Inspector
	Environmental Inspector will perform SWP3 audits biannually or as deemed necessary
	Environmental inspector will perform 5wi 5 addits biaimdaily or as deemed necessary
Tempo	rary Erosion and Sediment Controls (ESC) and other BMPs
	Environmental Inspector shall request minor adjustments to the ESC, or the installation of additional
	controls, if deemed necessary
	ESC must be maintained throughout the life of the permit
	Site entrance shall be stabilized, and/ or controls must be in place to prevent tracking- if tracking occurs
	off site take corrective action immediately
	Any off site discharge of water must comply with City Code (contact Environmental Inspector prior to
	de-watering activities)
	<ul> <li>Settling tanks, filter bags, or pits recommended</li> </ul>
	<ul> <li>A de-watering plan may be required</li> </ul>
	Install lined concrete wash-out area- properly dispose of materials once solidified
	Perform dust control measures as needed
	Maintain good housekeeping at all times and keep trash and debris contained
	Keep oil, hazardous material, and other liquids labeled, covered, and stored on secondary containment
	Store port-o-johns on level ground, outside of drainage pathways, ROW, and Critical Root Zones
	o No encroachment on ESC
	Initiate temporary/ permanent stabilization when construction ceases in disturbed area for more than
	14 days

Constr	uction Activity Requirements		
	Access and construction activities must stay within permitted plan set and/ or property boundaries		
	Construction adjacent to creeks shall comply with requirements for construction in waterways		
	Coordinate with other departments for approval to construct within drainage easements, floodplain,		
	setbacks, ROW, etc.		
	Material stockpiles must be outside of drainage pathways, ROW, and Critical Root Zones		
	o No encroachment on ESC		
	Any spoil/ fill material disposed off-site within the city limits out to 5-mile Extra Territorial Jurisdiction		
	(ETJ) of Austin must be disposed of at a permitted site		
	All on-site temporary and permanent fill areas must comply with permit terms		
	All Water Quality Facilities must be constructed per approved plans, if applicable		
	Spills less than 5 gallons is the site operator's responsibility		
	<ul> <li>Contact City of Austin Spill Response (and TCEQ if applicable) for spills that are 5 gallons or more</li> </ul>		
<u>Permit</u>	Close-Out		
	Fees paid/ violations lifted		
	☐ Site and surrounding areas free of sediment		
	□ Water Quality structures complete and fully functional (if applicable)		
	ESCs in place until permanent vegetation has been established		
	Temporary Certificate of Occupancy (TCO) may be issued prior to final stabilization		
	<ul> <li>Contact Environmental Inspector to clear 600 environmental inspection</li> </ul>		
	Final Stabilization requirements satisfied		
	o 95% revegetation		
	<ul> <li>Utilization of appropriate top soil</li> </ul>		
	<ul> <li>No bare areas exceeding 10 SF</li> </ul>		
	<ul> <li>Cool season and annual grasses will not be accepted as permanent revegetation</li> </ul>		
	<ul> <li>Temporary ESC and accumulated sediment must be removed from site</li> </ul>		
	Contact Environmental Inspector for final 602 environmental inspection		
	Issuance of Certificate of Occupancy (CO)		

#### **Violations and Enforcement Procedures**

- ☐ Violations will be handled as followed
  - Verbal warning
  - Written warning with re-inspection fee
  - o Stop Work Order (SWO) with re-inspection fee (officially initiating the enforcement process)
  - o Citation and criminal penalties up to \$2000 per day per violation
  - SWO and/ or Citation may result in all associated permits being placed on hold allowing no further work or inspections until issues are resolved
  - \*Environmental Inspector can bypass or duplicate any of these steps at their discretion, depending on the severity of the violation\*
  - \*\*Priority violations may result in an immediate Stop Work Order (SWO) or issuance of a citation\*\*
- ☐ A re-inspection fee will be issued if the Environmental Inspector has to make repeat site visits for:
  - o Pre-construction Meetings
  - Non-permitted Sites
  - Release of a Violation or Stop Work Order (SWO)
  - o Release of an Ordinance Violation
  - o Inspection of Water Quality Facility
  - Final Inspection
- ☐ Examples of Routine Violations
  - Failure to perform maintenance and/ or repair temporary ESC after disturbance or rainfall event, or as directed by the Environmental Inspector
  - o Tracking of soil, base materials, gravel, or paving materials onto roadway
  - o Failure to maintain tree protection
  - Failure to maintain good housekeeping
- □ Examples of Priority Violations
  - No permit for construction activities
  - Failure to have pre-construction meeting
  - Any disturbance outside property boundaries
  - Clearing, grading, or filling resulting in damage to trees, natural areas, Critical Environmental Features (CEFs), or immediate water quality degradation
  - Occupancy of a building, parking lot, or proposed improvements prior to final inspection and release from Environmental Inspector
  - o Removal of protected trees without a permit
  - Offsite discharge of silt or other pollutants, particularly in the Barton Springs Zone (BSZ)
  - Failure to comply with a Stop Work Order (SWO)



#### **ATTACHMENT 1**

#### **City of Austin Contacts/ Other Information**

Development Assistance Center (DAC): 512-974-6370

http://www.austintexas.gov/department/development-assistance-center

Community Tree Preservation: 3-1-1

http://austintexas.gov/department/community-tree-preservation

City Arborist Information: 3-1-1 <a href="http://austintexas.gov/cityarborist">http://austintexas.gov/cityarborist</a>

Building Plan Review: 3-1-1

http://austintexas.gov/buildingreview

Building Inspections: 3-1-1

http://austintexas.gov/page/building-inspections

Building Permits Service Center: 3-1-1

http://austintexas.gov/department/building-permits

Sites & Subdivisions Inspections: 512-974-7161

(Driveways, Sidewalks, Utility Cuts)

http://www.austintexas.gov/page/commercial-site-and-subdivision-inspections

Right-of-Way Inspection: 512-974-7828

https://austintexas.gov/rowman

Austin Water Utility: 512-972-1000

http://www.austintexas.gov/department/water

Watershed Protection: 512-974-3350

http://www.austintexas.gov/department/watershed-protection

Spills Response: 512-974-2550

http://www.austintexas.gov/content/spills-and-response

City of Austin Municipal Code:

https://library.municode.com/TX/Austin



#### **ATTACHMENT 2**

#### **TCEQ Fact Sheet**

Texas Commission on Environmental Quality (TCEQ) Construction General Permit No. TXR150000

#### What Activities Need TCEQ Construction General Permit (CGP) Coverage?

You need permit coverage if:

- Your construction activities will disturb one or more acres, or
- Less than one acre is disturbed, but your site is part of a larger common plan of development or sale with the potential to cumulatively disturb one or more acres.

#### Who's Responsible for Getting Permit Coverage?

Title to the property does *not* determine permitting obligations.

It is the **operator** that is responsible for obtaining permit coverage. The operator is the party or parties that either individually or taken together meet the following two criteria:

- They have operational control over the site specifications (including the ability to make specification modifications);
- They have day-to-day operational control of those activities at the site necessary to ensure compliance with plan requirements and permit conditions (e.g. are authorized to carry out activities identified in the plan).

At a typical commercial construction site, the owner will meet the first criteria of an "operator" and the general contractor(s) will meet the second criteria. If so, both the owner and the general contractor(s) must obtain permit coverage.

At a residential development, a developer may construct roads and install utilities, while builders do construction on individual lots. The developer and the builder will both meet the criteria of an "operator" and must obtain permit coverage.

A builder who controls his own plans and specifications, disturbs less than 1 acres but is part of a larger common plan of development of sale (e.g. a subdivision), must still obtain permit coverage.

#### What Will You Need To Do?

#### **Large Construction Sites**

If you operate a construction project that will disturb 5 or more acres you must:

- Obtain a copy of the TCEQ CGP (TPDES Permit no. TXR150000),
- Develop and implement a Storm Water Pollution Prevention Plan (SWP3) covering the entire site or all portions of the site for which you are the operator,
- Complete and submit a Notice of Intent (NOI) to TCEQ and forward a copy of the NOI to the City of Austin (the local MS4) prior to the commencement of construction, and
- Post copy of the CSN at the work site, or a construction sign that includes your permit number, a contact name and phone number, a project description and the location of the SWP3.

FACT SHEET-0603Rev2014

#### **Small Construction Sites**

#### If you operate a construction project that will disturb 1 or more acres, but less than 5 acres, you must:

- Obtain a copy of the TCEQ CGP (TPDES Permit no. TXR150000),
- Develop and implement a Storm Water Pollution Prevention Plan (SWP3) covering the entire site or all portions of the site for which you are the operator,
- Complete and post a construction site notice,
- Forward a copy of the construction site notice to the City of Austin (the local MS4) prior to the commencement of construction.

Unless notified to the contrary, operators are authorized to discharge storm water from construction activities under the terms and conditions of the permit, (7 days) after the date that the NOI is postmarked or if utilizing electronic submittal, prior to commencing construction activities.

**Note:** Construction projects that disturb less than 1 acre, but are part of a common plan development that will disturb 5 or more acres, must follow the guidance for **large construction sites**. If the construction project is part of a common plan of development will disturb 1 or more acres, but less than 5 acres, the guidance for **small construction sites** must be followed.

**Note:** Erosion and Sedimentation Control Plans required by the City of Austin **are not substitutes** for the TCEQ required Storm Water Pollution Prevention Plans (SWP3).

#### Where do you submit your information?

#### The completed NOI must be mailed to the following address:

Texas Commission on Environmental Quality (TCEQ)

**Wastewater Permitting Section** 

Storm Water & Pretreatment Team; MC - 228

P.O. Box 13087

Austin, Texas 78711-3087

An application fee of \$325 or \$225-Electronic, must be submitted with each NOI and the application fee should be submitted separately to one of the following addresses:

#### By Regular U.S. Mail:

Texas Commission on Environmental Quality (TCEQ)

**Financial Administration Division** 

Revenue Section MC-214

P.O. Box 13087

Austin, TX 78711-3087

#### By Electronic Steers:

Texas Commission on Environmental Quality (TCEQ)

www.tceq.state.tx.us/steers

Steers Participation Agreement Form

### A copy of the NOI and the Construction Site Notice must be mailed to the City of Austin at the following address:

Lee C. Lawson
City of Austin - WPD/FOD
P.O. Box 1088
Austin, Texas 78767

#### **How Can You Get More Information?**

Information, forms and documents are available through the TCEQ storm water web site at www.tceq.state.tx.us.

#### Additional guidance can also be obtained by calling Lee C. Lawson at 974-3348.

**Note:** The City of Austin has provided this information for **educational purposes only**. The City of Austin does not enforce the TCEQ Construction General Permit requirements.

Site Name	Full Street Address
A & R Demolition	13201 FM 812 RD
CWS Brushy Creek	15222 N FM 620 RD
1000 GULLETT ST	1000 GULLETT ST
1000 RUTH AVE	1000 RUTH AVE
1001 LOTT AVE	1001 LOTT AVE
1001 WALTER ST	1001 WALTER ST
1003 BRASS ST	1003 BRASS ST
1003 KINNEY AVE	1003 KINNEY AVE
1003 TAFFY CT	1003 TAFFY CT
1004 ELLINGSON LN	1004 ELLINGSON LN
1004 KAREN AVE	1004 KAREN AVE
1006 E 7TH ST	1006 E 7TH ST
1006 WINSTED LN	1006 WINSTED LN
1007 E 45TH ST	1007 E 45TH ST
1007 MAUFRAIS ST	1007 MAUFRAIS ST
1008 BRASS ST	1008 BRASS ST
1008 W ANNIE ST	1008 W ANNIE ST
101 E CANYON CIR	101 E CANYON CIR
1010 E 7TH ST	1010 E 7TH ST
1011 KAREN AVE	1011 KAREN AVE
1011 W MARY ST	1011 W MARY ST
1012 SHELLEY AVE	1012 SHELLEY AVE
1019 W MILTON ST	1019 W MILTON ST
10204 ROCKING HORSE RD	10204 ROCKING HORSE RD
1022 ELLINGSON LN	1022 ELLINGSON LN
1023 E 43RD ST	1023 E 43RD ST
1023 E 45TH ST	1023 E 45TH ST
1025 ELLINGSON LN	1025 ELLINGSON LN
10300 Metropolitan Dr.	10300 METROPOLITAN DR
10400 Manchaca Rd.	10400 MENCHACA RD
105 ELKHART ST	105 ELKHART ST
106 W 55TH ST	106 W 55TH ST
107 LAGO VERDE DR	107 LAGO VERDE DR
107 W O DELL ST	107 W O DELL ST
108 ACRE YEATES TRACT / 8901 RAMIREZ LN	8901 RAMIREZ LN
108 COMAL ST	108 COMAL ST
10800 RIVER TER	10800 RIVER TER
109 HERGOTZ LN	109 HERGOTZ LN
10903 BUCKTHORN DR	10903 BUCKTHORN DR
10905 BUCKTHORN DR	10905 BUCKTHORN DR
1100 E PARMER LANE	1100 E PARMER LN
1100 GARDNER RD	1100 GARDNER RD
1100 W MARY ST	1100 W MARY ST
1100 W OLTORF ST	1100 W OLTORF ST
1101 HOLLY ST	1101 HOLLY ST
1101 JEWELL ST	1101 JEWELL ST
1101 KAREN AVE	1101 KAREN AVE
1101 MILFORD WAY	1101 MILFORD WAY
1101 SNOWY OWL CT	1101 SNOWY OWL CT
1101 SOUTHWOOD RD	1101 SOUTHWOOD RD

11013 OAK KNOLL DR	11013 OAK KNOLL DR
1103 CHERICO STREET BLDG 2 UNIT 1	1103 CHERICO ST Bunit 1
1103 CLERMONT AVE	1103 CLERMONT AVE
1104 MAUFRAIS ST	1104 MAUFRAIS ST
1104 TOYATH ST	1104 TOYATH ST
1105 S MEADOWS DR	1105 S MEADOWS DR
1105 W MONROE ST	1105 W MONROE ST
1106 MARIPOSA DR	1106 MARIPOSA DR
1106 S MEADOWS DR	1106 S MEADOWS DR
1106 SOUTHWOOD RD	1106 SOUTHWOOD RD
1108 SOUTHWOOD RD	1108 SOUTHWOOD RD
1109 ROMERIA DR	1109 ROMERIA DR
1109 W OLTORF ST	1109 W OLTORF ST
111 FRANKLIN BLVD BLDG 2	111 FRANKLIN BLVD Bldg 2
111 HERGOTZ LN	111 HERGOTZ LN
111 W O DELL ST	111 W O DELL ST
1110 3/4 FIESTA ST	1110-3/4 FIESTA ST
1111 MAHAN DR	1111 MAHAN DR
1111 MANSELL AVE	1111 MANSELL AVE
1111 MYRTLE ST	1111 MYRTLE ST
1111 W. 6th St. (old AISD)	1111 W 6TH ST
1111 WALTON LN	1111 WALTON LN
1112 HARVARD ST	1112 HARVARD ST
1112 S 5TH ST	1112 S 5TH ST
1112 STOBAUGH ST	1112 STOBAUGH ST
1112 STOBAUGH ST UNIT A	1112 STOBAUGH ST Unit A
1112 W ANNIE ST	1112 W ANNIE ST
1112 W. Annie Street	1112 W ANNIE ST
1113 W 31ST ST	1113 W 31ST ST
1113 WALTON LN	1113 WALTON LN
1114 STOBAUGH ST	1114 STOBAUGH ST
1115 GILLESPIE PL	1115 GILLESPIE PL
1115 W 31ST ST	1115 W 31ST ST
1116 RICHARDINE AVE	1116 RICHARDINE AVE
1116 WALTON LN	1116 WALTON LN
1117 BLUEBONNET LN	1117 BLUEBONNET LN
1117 LAWSON LN	1117 LAWSON LN
1117 PROSPECT AVE	1117 PROSPECT AVE
1118 WALTON LN	1118 WALTON LN
1118 WOODLAND AVE	1118 WOODLAND AVE
1119 FAIRMOUNT AVE	1119 FAIRMOUNT AVE
1120 DENFIELD ST	1120 DENFIELD ST
11209 CHARGER WAY *VOLUME BUILDER*	11209 CHARGER WAY
1121 1/2 HENNINGER ST	1121-1/2 HENNINGER ST
1121 GUNTER ST	1121 GUNTER ST
1121 HENNINGER ST	1121 HENNINGER ST
1121 PROSPECT AVE	1121 PROSPECT AVE
11213 CHARGER WAY *VOLUME BUILDER*	11213 CHARGER WAY
1122 LOTT AVE	1122 LOTT AVE
1125 TILLERY ST BLDG 1	1125 TILLERY ST Bldg 1
1125 TILLERY ST BLDG 4	1125 TILLERY ST Bldg 4

1206 LUNA ST	1206 LUNA ST
1206 SOUTHWOOD RD	1206 SOUTHWOOD RD
1207 CASEY ST	1207 CASEY ST
1207 CULLEN AVE	1207 CULLEN AVE
1207 DELANO ST	1207 DELANO ST
1207 GREENWOOD AVE	1207 GREENWOOD AVE
1207 PIEDMONT AVE	1207 PIEDMONT AVE
1208 GARNER AVE	1208 GARNER AVE
1208 HARVEY ST	1208 HARVEY ST
1208 HOLLY ST	1208 HOLLY ST
1208 NEWPORT AVE	1208 NEWPORT AVE
1208 PAYNE AVE BLDG 2	1208 PAYNE AVE Bldg 1
1208 RICHCREEK RD	1208 RICHCREEK RD
1208 S 5TH ST	1208 S 5TH ST
1209 ARCADIA AVE	1209 ARCADIA AVE
1209 ARCADIA AVE 1209 AZIE MORTON RD	1209 ARCADIA AVE 1209 AZIE MORTON RD
121 EL PASO ST	
	121 EL PASO ST
121 LAUREL LN	121 LAUREL LN
1210 BRENTWOOD ST, Unit 1 and Unit 2	1210 BRENTWOOD ST
1210 DELONEY ST	1210 DELONEY ST
1211 ALEGRIA RD	1211 ALEGRIA RD
1211 E 2ND ST	1211 E 2ND ST
1211 TAULBEE LN	1211 TAULBEE LN
12110-1/2 S IH 35 SERVICE ROAD SB	12110-1/2 S IH 35 SVRD SB
1212 E 7th Street Condos (W/R SP-2016-0402C)	1212 E 7TH ST
1212 ELEANOR ST	1212 ELEANOR ST
1212 PASADENA DR	1212 PASADENA DR
1212 PAYNE AVE	1212 PAYNE AVE
1212 TAYLOR ST	1212 TAYLOR ST
1213 DELONEY ST	1213 DELONEY ST
1214 ALEGRIA RD	1214 ALEGRIA RD
1214 PASADENA DR	1214 PASADENA DR
1216 DELANO ST	1216 DELANO ST
12217 N IH 35 SVRD NB	12217 N IH 35 SVRD NB
1227 DELANO ST	1227 DELANO ST
1229 DELANO ST	1229 DELANO ST
12308 ANTHOLOGY ST *PRODUCTION BUILDER*	12308 ANTHOLOGY ST
12309 CEDAR BEND CV	12309 CEDAR BEND CV
1231 DELANO ST	1231 DELANO ST
12315 BEDROCK TRL	12315 BEDROCK TRL
12321 CEDAR BEND CV	12321 CEDAR BEND CV
12325 CEDAR BEND CV	12325 CEDAR BEND CV
12329 CEDAR BEND CV	12329 CEDAR BEND CV
12511 CEDAR ST	12511 CEDAR ST
12885 PARK DR	12885 PARK DR
12890 PARK DR	12890 PARK DR
12900 SHORE VISTA DR	12900 SHORE VISTA DR
12908 MERIDIAN PARK BLVD	12908 MERIDIAN PARK BLVD
12914 PARK DR	12914 PARK DR
12916 MERIDIAN PARK BLVD	12916 MERIDIAN PARK BLVD
130 Blue Bluff Phase I	10346 BLUE BLUFF RD

130 RV Storage & Warehouse (W/R SP-2018-0311D)	5615 S FM 973 RD
1300 DARTER LN	1300 DARTER LN
1300 Dittmar	1322 W DITTMAR RD
1300 E. 5th Street	1300 E 5TH ST
1300 GEORGIAN ST	1300 GEORGIAN ST
1300 NORWOOD RD	1300 NORWOOD RD
1300 PEREZ ST	1300 PEREZ ST
1301 CORONA DR	1301 CORONA DR
1301 DELONEY ST	1301 DELONEY ST
1301 GARNER AVE	1301 GARNER AVE
1301 LUNA ST	1301 LUNA ST
1301 SINGLETON AVE	1301 SINGLETON AVE
1301 WALNUT AVE	1301 WALNUT AVE
1301 WEBBERVILLE RD	1301 WEBBERVILLE RD
1302 E 2ND ST	1302 E 2ND ST
1302 GARNER AVE	1302 GARNER AVE
1303 BERKSHIRE DR	1303 BERKSHIRE DR
1303 JUSTIN LN	1303 JUSTIN LN
1303 SINGLETON AVE	1303 SINGLETON AVE
1304 ALGUNO RD	1304 ALGUNO RD
1304 BOB HARRISON	1304 BOB HARRISON
1304 COMAL ST	1304 COMAL ST
1304 FOLTS AVE	1304 FOLTS AVE
1304 LAVACA STREET	LOT 1 BLK A OLD CITY SUBD
1304 NEWNING AVE	1304 NEWNING AVE
1304 RICHCREEK RD	1304 RICHCREEK RD
1305 JUSTIN LN	1305 JUSTIN LN
1305 W 42ND ST	1305 W 42ND ST
1305 WESTMOOR DR	1305 WESTMOOR DR
1306 E 3RD ST	1306 E 3RD ST
1306 ELTON LN	1306 ELTON LN
1306 FALCON CV	1306 FALCON CV
1308 E 13TH ST	1308 E 13TH ST
1308 TRAVIS HEIGHTS BLVD	1308 TRAVIS HEIGHTS BLVD
1308 W ST JOHNS AVE	1308 W ST JOHNS AVE
1309 BOB HARRISON	1309 BOB HARRISON
1309 CLIFFORD AVE	1309 CLIFFORD AVE
1309 CLIFFORD AVENUE	1309 CLIFFORD AVE
1309 JUSTIN LN	1309 JUSTIN LN
1309 LEONA ST	1309 LEONA ST
1309 PALO DURO RD	1309 PALO DURO RD
1310 CONCHO ST	1310 CONCHO ST
1310 RUTH AVE	1310 RUTH AVE
1311 DELONEY ST	1311 DELONEY ST
1311 RUTH AVE	1311 RUTH AVE
1311 WEBBERVILLE RD	1311 WEBBERVILLE RD
1312 E M FRANKLIN AVE	1312 E M FRANKLIN AVE
1314 WESTOVER RD	1314 WESTOVER RD
1317 WESTOVER RD	1317 WESTOVER RD
1319 BONHAM TER	1319 BONHAM TER
1319 Park Center	1319 PARK CENTER DR

1320 E APPLEGATE DR	1320 E APPLEGATE DR
13218 Shore Vista Dr.	13218 SHORE VISTA DR Bldg BD
1335 DELANO ST	1335 DELANO ST
13911 LAKE VIEW DR	13911 LAKE VIEW DR
1400 CHOQUETTE DR	1400 CHOQUETTE DR
1400 DRAKE AVE	1400 DRAKE AVE
1400 MOHLE DR	1400 MOHLE DR
1400 RANDY CIR	1400 RANDY CIR
1400 ROCKCLIFF RD	1400 ROCKCLIFF RD
14006 PANORAMA DR	14006 PANORAMA DR
1401 DWYCE DR	1401 DWYCE DR
1401 E 3RD ST	1401 E 3RD ST
1401 HOLLY ST	1401 HOLLY ST
1401 W 9TH ST	1401 W 9TH ST
1401 WALNUT AVE	1401 WALNUT AVE
1402 CHOQUETTE DR	1402 CHOQUETTE DR
1402 DRAKE AVE	1402 DRAKE AVE
1402 FOXTAIL CV	1402 FOXTAIL CV
1402 OXFORD AVE	1402 OXFORD AVE
1402 W 51ST ST	1402 W 51ST ST
1403 CHOQUETTE DR	1403 CHOQUETTE DR
1403 COMETA ST	1403 COMETA ST
1403 DWYCE DR	1403 DWYCE DR
1403 MERIDEN LN	1403 MERIDEN LN
1404 CRESTWOOD RD	1404 CRESTWOOD RD
1404 GARDEN ST	1404 GARDEN ST
1404 ROCKCLIFF RD	1404 ROCKCLIFF RD
1405 CRESTWOOD RD	1405 CRESTWOOD RD
1405 DWYCE DR	1405 DWYCE DR
1405 KENT LN	1405 KENT LN
1405 MARCUS PL	1405 MARCUS PL
1405 MINNIE DR	1405 MINNIE DR
1405 PEREZ ST	1405 PEREZ ST
1406 CAMELOT CIR BLDG 2	1406 CAMELOT CIR Bldg 2
1406 CHOQUETTE DR	1406 CHOQUETTE DR
1406 E 2ND STREET	1406 E 2ND ST
1406 FOLTS AVE	1406 FOLTS AVE
1406 S REDONDO DR	1406 S REDONDO DR
1406 WALDORF AVE BLDG 2	1406 WALDORF AVE Bldg 2
1407 BOULDIN AVE	1407 BOULDIN AVE Bldg 2
1407 DWYCE DR	1407 DWYCE DR
1407 E M FRANKLIN AVE	1407 E M FRANKLIN AVE
1407 JUSTIN LN	1407 JUSTIN LN
1407 RIDGEMONT DR	1407 JOSTIN LIN 1407 RIDGEMONT DR
1407 RIDGEMONT DR 1408 ARCADIA AVE	1407 RIDGEMONT DR
1408 CULLEN AVE	1406 ARCADIA AVE 1408 CULLEN AVE
1408 E. 6th Street (W/R SP-2017-0110C)	1408 COLLEN AVE
1408 GREENWOOD AVE	1408 GREENWOOD AVE
1409 E M FRANKLIN AVE	1409 E M FRANKLIN AVE
1703 L IVI I IVAINILIIN AV L	1411 E M FRANKLIN AVE
1409 GREENWOOD AVE	1409 GREENWOOD AVE
1700 OILLINNOOD AVE	1403 GILLINWOOD AVE

1409 SPRINGDALE ROAD	1409 SPRINGDALE RD
1411 CLIFFORD AVE	1411 CLIFFORD AVE
1411 HASKELL ST	1411 HASKELL ST
1411 HASKELL ST BLDG 3	1411 HASKELL ST Bldg 3
1411 HOLLY ST	1411 HOLLY ST
1411 RABB RD	1411 RABB RD
1412 ROMERIA DR	1412 ROMERIA DR
1412 W 51ST ST	1412 W 51ST ST
1413 CULLEN AVE	1413 CULLEN AVE
1413 W 51ST ST	1413 W 51ST ST
1414 ALAMEDA DR	1414 ALAMEDA DR
1414 ALGUNO RD	1414 ALGUNO RD
1414 NORTH ST	1414 NORTH ST
1415 DWYCE DR	1415 DWYCE DR
1415 W 10TH ST	1415 W 10TH ST
1416 FORT BRANCH BLVD	1416 FORT BRANCH BLVD
1416 W 51ST STREET	1416 W 51ST ST
1417 FAIRWOOD RD	1417 FAIRWOOD RD
1418 RIDGEMONT DR	1418 RIDGEMONT DR
1430 ROCKCLIFF RD	1430 ROCKCLIFF RD
14616 FLAT TOP RANCH RD	14616 FLAT TOP RANCH RD
14616 FLAT TOP RANCH ROAD	14616 FLAT TOP RANCH RD Bldg BD
15000 FLAT TOP RANCH RD	15000 FLAT TOP RANCH RD
1501 BRANDT DR	1501 BRANDT DR
1501 DAMON RD	1501 DAMON RD
1501 ROCKMOOR AVE	1501 ROCKMOOR AVE
15012 FLAT TOP RANCH RD	15012 FLAT TOP RANCH RD
1502 JULIET ST	1502 JULIET ST
1503 ALTA VISTA AVE	1503 ALTA VISTA AVE
1503 DEXTER ST	1503 DEXTER ST
1503 NEWTON ST	1503 NEWTON ST
1504 RUTH AVE	1504 RUTH AVE
1505 HILLMONT ST	1505 HILLMONT ST
1505 HOLLY ST	1505 HOLLY ST
1505 PIEDMONT AVE	1505 PIEDMONT AVE
1506 EVA ST	1506 EVA ST
1506 WALLER ST	1506 WALLER ST
1507 BARN SWALLOW DR	1507 BARN SWALLOW DR
1507 CHELSEA LN	1507 CHELSEA LN
1507 MADISON AVE	1507 MADISON AVE
1507 VILLANOVA DR	1507 VILLANOVA DR
1508 JULIET ST	1508 JULIET ST
1508 PAYNE AVE	1508 PAYNE AVE
1508 REDD ST	1508 REDD ST
1509 CHELSEA LN	1509 CHELSEA LN
1510 ALEGRIA RD	1510 ALEGRIA RD
1510 JULIET ST	1510 JULIET ST
1510 PALMA PLZ	1510 PALMA PLZ
1510 W 24TH ST	1510 W 24TH ST
1511 PALO DURO RD	1511 PALO DURO RD
1512 BRENTWOOD ST	1512 BRENTWOOD ST

1512 DEXTER ST	1512 DEXTER ST
1512 GASTON AVE	1512 GASTON AVE
1512 PASADENA DR	1512 PASADENA DR
1513 KAREN AVE	1513 KAREN AVE
1514 CULLEN AVE	1514 CULLEN AVE
1514 W ST JOHNS AVE	1514 W ST JOHNS AVE
1515 AGGIE LN	1515 AGGIE LN
1515 E. Cesar Chavez	1515 E CESAR CHAVEZ ST
1515 Manana St.	1515 MANANA ST
1516 W ST JOHNS AVE	1516 W ST JOHNS AVE
1517 MURRAY LN	1517 MURRAY LN
1519 W 32ND ST	1519 W 32ND ST
15718 N IH 35 SERVICE ROAD SB	15718 N IH 35 SVRD SB
15718 N. IH 35 (Autonation)	15718 N IH 35 SVRD SB
15th St Office Building	502 W 15TH ST
1600 BARTON HILLS DRIVE	1600 BARTON HILLS DR
1600 BROADMOOR DR	1600 BROADMOOR DR
1600 PEREZ ST	1600 PEREZ ST
1600 SYLVAN GLADE	1600 SYLVAN GLADE
1600 WHELESS LN	1600 WHELESS LN
1601 BRACKENRIDGE ST	1601 BRACKENRIDGE ST
1601 GREENWOOD AVE	1601 GREENWOOD AVE
1601 J J SEABROOK DR	1601 J J SEABROOK DR
1601 Manana Boat Dock	1601 MANANA ST Bldg BD
1601 RABB RD	1601 RABB RD
1601 SYLVAN GLADE	1601 SYLVAN GLADE
1601 WOODLAWN BLVD	1601 WOODLAWN BLVD
1602 NORTHUMBERLAND RD	1602 NORTHUMBERLAND RD
1602 WEST LYNN ST	1602 WEST LYNN ST
1602 WOODWIND LN	1602 WOODWIND LN
1603 BAY HILL DR	1603 BAY HILL DR
1603 WILLOW ST	1603 WILLOW ST
1603 Woodlawn Blvd (Condos)	1603 WOODLAWN BLVD
1603 WOODWIND LN	1603 WOODWIND LN
1604 BARCLAY DR	1604 BARCLAY DR
1604 BARCLAY DR BLDG 2	1604 BARCLAY DR Bldg 2
1604 JULIET ST	1604 JULIET ST
1604 MIRIAM AVE	1604 MIRIAM AVE
1604 NASH AVE	1604 NASH AVE
1604 S 2ND ST	1604 S 2ND ST
1605 WESTMOOR DR	1605 WESTMOOR DR
1606 HARVEY ST	1606 HARVEY ST
1606 NASH AVE	1606 NASH AVE
1606 WOODWIND LN	1606 WOODWIND LN
1607 WOODWIND LN	1607 WOODWIND LN
1608 DEXTER ST	1608 DEXTER ST
1608 FOREST HILL DR	1608 FOREST HILL DR
1608 GARDEN ST	1608 GARDEN ST
1608 GLENCREST DR	1608 GLENCREST DR
1608 W 5th St. Office	1608 W 5TH ST

1609 GREENWOOD AVE	1609 GREENWOOD AVE
1609 KATHY LYNN CT	1609 KATHY LYNN CT
1610 HOUSTON ST	1610 HOUSTON ST
1610 NASH AVE	1610 NASH AVE
1610 WALNUT AVE	1610 WALNUT AVE
1610 WOODWIND LN	1610 WOODWIND LN
1611 CLIFFORD AVE	1611 CLIFFORD AVE
1611 MANANA STREET	1611 MANANA ST Bldg BD
1612 ELMIRA RD	1612 ELMIRA RD
1612 NEWTON ST	1612 NEWTON ST
1614 ELMIRA RD	1614 ELMIRA RD
1614 HETHER ST	1614 HETHER ST
1615 NASH AVE	1615 NASH AVE
1615 WATERSTON AVE	1615 WATERSTON AVE
1616 W 9TH HALF ST	1616 W 9TH HALF ST
1617 NEW YORK AVE	1617 NEW YORK AVE
1619 WATERSTON AVE	1619 WATERSTON AVE
1620 WOODWIND LANE	1620 WOODWIND LN
1623 WATERSTON AVE	1623 WATERSTON AVE
1700 KERR ST	1700 KERR ST
1700 RIVERVIEW ST	1700 RIVERVIEW ST
1700 W 32ND ST	1700 W 32ND ST
1700 Willow Creek (W/R SP-2017-0238C)	1700 WILLOW CREEK DR
1701 ALGUNO RD	1701 ALGUNO RD
1701 BARBARA ST	1701 BARBARA ST
1701 BARTONCLIFF DR	1701 BARTONCLIFF DR
1701 NEWNING AVE	1701 NEWNING AVE
1701 PASADENA DR	1701 PASADENA DR
1702 BROOKHAVEN DR	1702 BROOKHAVEN DR
1702 HARTFORD RD	1702 HARTFORD RD
1702 KERR ST	1702 KERR ST
1702 THOUSAND OAKS CIR	1702 THOUSAND OAKS CIR
1702 WINSTED LN	1702 WINSTED LN
1703 BURTON DR	1703 BURTON DR
1703 CLIFFORD AVE	1703 CLIFFORD AVE
1703 JULIET ST	1703 JULIET ST
1703 MARIPOSA DR	1703 MARIPOSA DR
1703 ROMERIA DR	1703 ROMERIA DR
1703 WINSTED LN	1703 WINSTED LN
1703 WOODLAWN BLVD	1703 WOODLAWN BLVD
1704 and 1706 CHANNEL ROAD	1704 CHANNEL RD Bldg BD
1704 CHANNEL RD	1704 CHANNEL RD
1704 NEWTON ST	1704 NEWTON ST
1704 REDD ST	1704 REDD ST
1704 RIVERVIEW ST	1704 RIVERVIEW ST
1705 BURTON DR	1705 BURTON DR
1705 HASKELL ST	1705 HASKELL ST
1705 VICTORIA DRIVE	1705 VICTORIA DR
1706 BRASSIE ST	1706 BRASSIE ST
1706 REDD ST	1706 REDD ST
1706 ROMERIA DR	1706 ROMERIA DR

1706 WINDSOR RD	1706 WINDSOR RD
1707 BURTON DR	1707 BURTON DR
1707 CEDAR AVE	1707 CEDAR AVE
1707 KERR ST	1707 KERR ST
1707 NEWNING AVE	1707 NEWNING AVE
1707 ULIT AVE	1707 ULIT AVE
1707 W 42ND ST	1707 W 42ND ST
1708 BRASSIE ST	1708 BRASSIE ST
1708 DEXTER ST	1708 DEXTER ST
1708 MORROW ST	1708 MORROW ST
1709 DUKE AVE	1709 DUKE AVE
1709 E M FRANKLIN AVE	1709 E M FRANKLIN AVE
1709 TAYLOR GAINES ST	1709 TAYLOR GAINES ST
1710 ADINA ST	1710 ADINA ST
1710 AGGIE LN	1710 AGGIE LN
1710 HASKELL ST	1710 HASKELL ST
1710 KINNEY AVE	1710 KINNEY AVE
1710 LORETO DR BLDG 2	1710 LORETO DR Bldg 2
1710 MOHLE DR	1710 MOHLE DR
1711 E M FRANKLIN AVE	1711 E M FRANKLIN AVE
1711 J J SEABROOK DR	1711 J J SEABROOK DR
1711 PATTON LN	1711 PATTON LN
1712 PRINCETON AVE	1712 PRINCETON AVE
1712 WALNUT AVE	1712 WALNUT AVE
1713 BAUERLE AVE	1713 BAUERLE AVE
1713 E M FRANKLIN AVE	1713 E M FRANKLIN AVE
1714 VALERIA ST	1714 VALERIA ST
1716 BUNCHE RD	1716 BUNCHE RD
1716 MORROW ST	1716 MORROW ST
1716 S 5TH ST	1716 S 5TH ST
1717 SYLVAN DR	1717 SYLVAN DR
1717 VALERIA ST	1717 VALERIA ST
1721 E 38TH ST	1721 E 38TH ST
1725 HILLCREST LN	1725 HILLCREST LN
1729 BUNCHE RD	1729 BUNCHE RD
1744 CAMP CRAFT RD	1744 CAMP CRAFT RD
17th Street Condominiums (W/R SP-2019-0010C)	313 W 17TH ST
17th Street Condos	3406 E 17TH ST
17th Street Hotel	301 W 17TH ST
1800 BISSEL LN	1800 BISSEL LN
1800 CROWN DR	1800 CROWN DR
1800 KINGWOOD CV	1800 KINGWOOD CV
1800 PALO DURO RD	1800 PALO DURO RD
1801 CROWN DR	1801 CROWN DR
1801 MOHLE DR	1801 MOHLE DR
1802 CLIFFWOOD DR	1802 CLIFFWOOD DR
1802 HETHER ST	1802 HETHER ST
1802 NEW YORK AVE	1802 NEW YORK AVE
1803 BELFORD DR	1803 BELFORD DR
1803 CEDAR AVE	1803 CEDAR AVE
1803 DELONEY ST BLDG 2	1803 DELONEY ST Bldg 2

1803 KENWOOD AVE	1803 KENWOOD AVE
1803 NEW YORK AVE	1803 NEW YORK AVE
1803 PALMA PLZ	1803 PALMA PLZ
1804 FORD ST	1804 FORD ST
1804 WALNUT AVE	1804 WALNUT AVE
1804 WEBBERVILLE RD	1804 WEBBERVILLE RD
1805 VALLEJO ST	1805 VALLEJO ST
1805 WATERSTON AVE	1805 WATERSTON AVE
1806 Braker Lane Revision	1806 W BRAKER LN
1806 GARDEN ST	1806 GARDEN ST
1806 PEGGY STREET	1806 PEGGY ST
1806 Rockcliff Road	1806 ROCKCLIFF RD Bldg BD
1807 BRACKENRIDGE ST	1807 BRACKENRIDGE ST
1807 BURBANK ST	1807 BURBANK ST
1807 COLLIER ST	1807 COLLIER ST
1807 PIEDMONT AVE	1807 PIEDMONT AVE
1807 W 36TH ST	1807 W 36TH ST
1809 KEILBAR LN	1809 KEILBAR LN
1809 PARKER LN	1809 PARKER LN
1809 PIEDMONT AVE	1809 PIEDMONT AVE
1809 STONERIDGE RD	1809 STONERIDGE RD
1809 W 29TH ST	1809 W 29TH ST
1811 CANTERBURY ST BLDG 2	1811 CANTERBURY ST Bldg 2
1811 DRAKE AVE	1811 DRAKE AVE
1811 KINNEY AVE	1811 KINNEY AVE
1811 PARKER LN	1811 PARKER LN
1811 TREADWELL ST	1811 TREADWELL ST
1812 E 6th St Mixed-Use	1812 E 6TH ST
1813 SPILLMAN ST	1813 SPILLMAN ST
1814 ASHBY AVE	1814 ASHBY AVE
1815 PIEDMONT AVE	1815 PIEDMONT AVE Bldg 1
1816 TREADWELL ST	1816 TREADWELL ST
1816 W 11TH ST	1816 W 11TH ST
1818 WATERSTON AVE	1818 WATERSTON AVE
1819 SPILLMAN ST	1819 SPILLMAN ST
183 & Duval Bldg. 1 & 5	11755 RESEARCH BLVD SVRD NB
183 & Duval Pond Plans	11904-1/2 WEST COW PATH
183 MLK Multifamily	6117 FM 969 RD
183 Warehouse	6624 S US 183 HWY
1881 WESTLAKE DR	1881 WESTLAKE DR
1901 BLUE CREST DR	1901 BLUE CREST DR
1901 CETONA CT	1901 CETONA CT
1901 HAMILTON AVE	1901 HAMILTON AVE
1901 HETHER ST	1901 HETHER ST
1901 STONERIDGE TERRACE	1901 STONERIDGE TER
1901 ULLRICH AVE	1901 ULLRICH AVE
1901 WESTLAKE DR	1901 WESTLAKE DR
1902 STONERIDGE RD	1902 STONERIDGE RD
1902 TILLOTSON AVE	1902 TILLOTSON AVE
1903 BLUE CREST DR	1903 BLUE CREST DR
1903 COLLEGE ROW	1903 COLLEGE ROW

1903 COLLIER ST	1903 COLLIER ST
1903 E 8TH ST	1903 E 8TH ST
1903 HILL OAKS CT	1903 HILL OAKS CT
1904 BLUE CREST DR	1904 BLUE CREST DR
1904 COLLIER ST	1904 COLLIER ST
1904 E 16TH ST	1904 E 16TH ST
1904 MOUNTAIN VIEW RD	1904 MOUNTAIN VIEW RD
1904 W 37TH ST	1904 W 37TH ST
1905 COLLEGE ROW	1905 COLLEGE ROW
1905 GLENCLIFF DR	1905 GLENCLIFF DR
1905 KAREN AVE	1905 KAREN AVE
1905 RICHCREEK RD	1905 RICHCREEK RD
1906 CANTERBURY ST	1906 CANTERBURY ST
1906 CEDAR RIDGE DR	1906 CEDAR RIDGE DR
1906 CRESTHAVEN DR	1906 CRESTHAVEN DR
1906 RALEIGH AVE	1906 RALEIGH AVE
1906 SALINA ST	1906 SALINA ST
1906 VISTA LN	1906 VISTA LN
1906 W 33RD ST	1906 W 33RD ST
1907 CULLEN AVE	1907 CULLEN AVE
1907 GLENCLIFF DR	1907 GLENCLIFF DR
1907 KAREN AVE	1907 KAREN AVE Bldg 1
1907 MORROW ST	1907 MORROW ST
1907 RICHCREEK RD	1907 RICHCREEK RD
1907 RIVERVIEW ST	1907 RIVERVIEW ST
1908 GLENCLIFF DR	1908 GLENCLIFF DR
1908 MADISON AVE	1908 MADISON AVE
1908 PAYNE AVE	1908 PAYNE AVE
1908 RICHCREEK RD	1908 RICHCREEK RD
1908 W 33RD ST	1908 W 33RD ST
1908 W 36TH ST	1908 W 36TH ST
1909 E 18TH ST BLDG 2	1909 E 18TH ST Bldg 2
1909 W 40TH ST	1909 W 40TH ST
1910 CROOKED LN	1910 CROOKED LN
1910 RICHCREEK RD	1910 RICHCREEK RD
1911 BIG HORN DR	1911 BIG HORN DR
1911 ROMERIA DR	1911 ROMERIA DR
1912 TILLOTSON AVE	1912 TILLOTSON AVE
1913 CANTERBURY ST	1913 CANTERBURY ST
1913 FAIRLAWN LN	1913 FAIRLAWN LN
1913 VALLEJO ST	1913 VALLEJO ST
1914 E 10TH ST	1914 E 10TH ST
1914 E 8TH ST	1914 E 8TH ST
1914 PIEDMONT AVE	1914 PIEDMONT AVE
1915 PIEDMONT AVE	1915 PIEDMONT AVE
1917 PASADENA DR	1917 PASADENA DR
1919 RICHCREEK RD	1919 RICHCREEK RD
1919 Riverside Multifamily	1400 ROYAL CREST DR
1919 W 38TH ST	1919 W 38TH ST
200 TILLERY SQ	200 TILLERY SQ
2000 E 22ND ST	2000 E 22ND ST

2000 GREENWOOD AVE	2000 GREENWOOD AVE
2000 PALO DURO RD	2000 PALO DURO RD
2001 FOREST TRL	2001 FOREST TRL
2001 S. 1st Street	2001 S 1ST ST
2002 E 16TH ST BLDG 2	2002 E 16TH ST
2002 RIVERVIEW ST	2002 RIVERVIEW ST
2003 ALGUNO RD	2003 ALGUNO RD
2003 E 13TH ST Bldg. 2	2003 E 13TH ST
2003 PASADENA DR	2003 PASADENA DR
2003 SHARON LN	2003 SHARON LN
2004 CHESTNUT AVE	2004 CHESTNUT AVE
2004 E 22ND ST	2004 E 22ND ST
2004 MAXWELL LN	2004 MAXWELL LN
2005 BRENTWOOD ST	2005 BRENTWOOD ST
2005 WILLOW ST	2005 WILLOW ST
2005 WINSTED LN	2005 WINSTED LN
2006 PAYNE AVE	2006 PAYNE AVE
2006 PRATHER LN	2006 PATHER LN
2006 PRATHER LN 2007 CHESTNUT AVE	2000 PRATHER LIN 2007 CHESTNUT AVE
2007 CHESTNOT AVE 2007 MAXWELL LN	
	2007 MAXWELL LN
2007 ROBINHOOD TRL	2007 ROBINHOOD TRL
2007 S 2ND ST	2007 S 2ND ST
2007 WILLOW ST	2007 WILLOW ST
2008 KINNEY AVE	2008 KINNEY AVE
2008 OAKGLEN DR	2008 OAKGLEN DR
2008 PRATHER LN	2008 PRATHER LN
2008 RUNDELL PL	2008 RUNDELL PL
2009 CANTERBURY ST	2009 CANTERBURY ST
2009 LAKESHORE DR	2007 LAKESHORE DR
2009 LAKESHORE DR BLDG 2	2009 LAKESHORE DR
2009 MELRIDGE PL	2009 MELRIDGE PL
201 St. Elmo Rd.	4415 LUCKSINGER LN
201 W COVINGTON DR	201 W COVINGTON DR
2010 CANTERBURY ST	2010 CANTERBURY ST
2010 DE VERNE ST	2010 DE VERNE ST
2010 E 10TH ST	2010 E 10TH ST
2010 SINGING BROOK	2010 SINGING BROOK
2011 E 11TH ST	2011 E 11TH ST
2011 GOODRICH AVE	2011 GOODRICH AVE
2011 MAXWELL LN	2011 MAXWELL LN
2011 S 3RD ST	2011 S 3RD ST
2011 TILLOTSON AVE	2011 TILLOTSON AVE
2012 MEADOWRIDGE DR	2012 MEADOWRIDGE DR
2012 OXFORD AVE	2012 OXFORD AVE
2013 HOLLAND AVE	2013 HOLLAND AVE
2013 HOLLY STREET Bldg 2	2013 HOLLY ST Bldg 2
2014 WILLOW ST BLDG 2	2014 WILLOW ST Bldg 2
2015 DE VERNE ST	2015 DE VERNE ST
2015 E 10TH ST	2015 E 10TH ST
2016 Mobility Bond Sidewalk Project Radcliff Drive	7000-7112 GRAND CANYON DR
2016 Mobility Bond Sidewalk Project: Cherrywood Rd.	3710-3807 CHERRYWOOD RD

2016 Mobility Bond Sidewalk Projects Enfield Rd. from Lake Austin Blvd to Exposition Blvd.	3824 LAKE AUSTIN BLVD
2016 Mobility Bond Sidewalk Projects- Edgewood Ave	1100-1113 EDGEWOOD AVE
2016 Mobility Bond Sidewalk Projects: Grand Canyon Drive	7208-7215 GRAND CANYON DR
2016 Mobility Bond Sidewalk Projects: Providence Ave	7000-7114 PROVIDENCE AVE
2017 E 11TH ST	2017 E 11TH ST
2019 BRENTWOOD ST	2019 BRENTWOOD ST
202 EL PASO ST	202 EL PASO ST
202 LACEY AVE	202 LACEY AVE
2020 Business Park	2020 FERGUSON LN
2020 PAYNE AVE	2020 PAYNE AVE
2021 RUE DE ST GERMAINE	2021 RUE DE ST GERMAINE
2022 FORD ST	2022 FORD ST
2024 FORD ST	2024 FORD ST
203 & 205 Lago Verde Drive	203 LAGO VERDE DR Bldg BD
204 EL PASO ST	204 EL PASO ST
204 HEARTWOOD DR	LOT 13 BLK A COMMUNITY FAIRVIEW SEC
201112/WWW00D BW	6
205 DUNLAP ST	205 DUNLAP ST
205 W CROSLIN ST	205 W CROSLIN ST
206 BRAESWOOD RD	206 BRAESWOOD RD
207 Lago Verde	205-1/2 LAGO VERDE DR
209 E 33RD ST	209 E 33RD ST
2100 AIROLE WAY	2100 AIROLE WAY
2100 CHICON ST	2100 CHICON ST
2100 E 17TH ST	2100 E 17TH ST
2100 PEACH TREE ST	2100 PEACH TREE ST
2100 PRATHER LN	2100 PRATHER LN
2101 ALTA VISTA AVE	2101 ALTA VISTA AVE
2101 PRATHER LN	2101 PRATHER LN
2101 YELLOW JACKET LN	2101 YELLOW JACKET LN
2102 E 21ST ST	2102 E 21ST ST
2102 HOPI TRL	3201 STEVENSON AVE
2102 MONTCLAIRE ST	2102 MONTCLAIRE ST
2102 OXFORD AVE	2102 OXFORD AVE
2102 RALEIGH AVE	2102 RALEIGH AVE
2103 E 8TH ST	2103 E 8TH ST
2103 FOREST TRL	2103 FOREST TRL
2103 PRATHER LN	2103 PRATHER LN
2104 ANN ARBOR AVE	2104 ANN ARBOR AVE
2104 E 2ND ST	2104 E 2ND ST
2104 E 9TH ST	2104 E 9TH ST
2104 RIVERVIEW ST	2104 RIVERVIEW ST
2104 TOWNES LN	2104 TOWNES LN
2105 NEWFIELD LN	2105 NEWFIELD LN
2105 YELLOW JACKET LN	2105 YELLOW JACKET LN
2106 E 14TH ST	2106 E 14TH ST
2106 RIVERVIEW ST	2106 RIVERVIEW ST
2106 THORNTON RD	2106 THORNTON RD
2107 BOWMAN AVE	2107 BOWMAN AVE
2108 KENWOOD AVE	2108 KENWOOD AVE
	2108 MATTERHORN LN
2108 MATTERHORN LN	

2108 WOODMONT AVE	2108 WOODMONT AVE
2109 ANN ARBOR AVE	2109 ANN ARBOR AVE
2109 BARTON HILLS DR	2109 BARTON HILLS DR
2109 CHESTNUT AVE	2109 CHESTNUT AVE
2109 E 14TH ST	2109 E 14TH ST
2109 GLENDALE PL	2109 GLENDALE PL
2109 RIVERVIEW ST	2109 RIVERVIEW ST
211 CUMBERLAND RD	211 CUMBERLAND RD
2110 RABB RD	2110 RABB RD
2112 LAWNMONT AVE	2112 LAWNMONT AVE
2113 ANN ARBOR AVE	2113 ANN ARBOR AVE
2114 HASKELL ST	2114 HASKELL ST
2114 LAWNMONT AVE	2114 LAWNMONT AVE
2114 PARAMOUNT AVE	2114 PARAMOUNT AVE
2116 KENWOOD AVE	2116 KENWOOD AVE
2117 W 12TH ST	2117 W 12TH ST
2118 ANN ARBOR AVE	2118 ANN ARBOR AVE
2119 BARTON HILLS DR	2119 BARTON HILLS DR
212 FLETCHER ST	212 FLETCHER ST
2133 BARTON HILLS DR	2133 BARTON HILLS DR
2148 BARTON HILLS DR	2148 BARTON HILLS DR
218 South Lamar	218 S LAMAR BLVD SB
2200 INDIAN TRL	2200 INDIAN TRL
2201 WESTOVER RD	2201 WESTOVER RD
2203 GREENLEE DR	2203 GREENLEE DR
2203 MIMOSA DR	2203 MIMOSA DR
2203 TOWER DR	2203 TOWER DR
2204 MATTHEWS DR	2204 MATTHEWS DR
2206 E 8TH ST	2206 E 8TH ST
2206 MONTCLAIRE ST	2206 MONTCLAIRE ST
2206 S 3RD ST	2206 S 3RD ST
2207 E 13TH ST	2207 E 13TH ST
2207 RABB GLEN ST	2207 RABB GLEN ST
2208 MONTCLAIRE ST	2208 MONTCLAIRE ST
2208 THORNTON RD	2208 THORNTON RD
2209 KINNEY RD	2209 KINNEY RD
2209 POQUITO ST	2209 POQUITO ST
2209 SANTA RITA ST	2209 SANTA RITA ST
2209 South First	2209 S 1ST ST
2210 S 3RD ST	2210 S 3RD ST
2210 W 49TH ST	2210 W 49TH ST
2211 SANTA ROSA ST	2211 SANTA ROSA ST
2212 HOLLY ST	2212 HOLLY ST
2212 THORNTON RD	2212 THORNTON RD
2212 TRAILSIDE DR	2212 TRAILSIDE DR
2213 SANTA ROSA ST	2213 SANTA ROSA ST
2214 GARDEN ST	2214 GARDEN ST
2218 RIVERVIEW ST	2218 RIVERVIEW ST
2225 THRASHER LN UNIT A	2225 THRASHER LN Bldg 1
2225 THRASHER LN UNIT B	2225 THRASHER LN Bldg 2
2300 Enfield Rd (Withdraw/Resubmittal of SP-2014-0449C)	2300 ENFIELD RD
,	

2300 HARTFORD RD	2300 HARTFORD RD
2301 BENDRIDGE TRL	2301 BENDRIDGE TRL
2301 S 3RD ST	2301 S 3RD ST
2301 S CONGRESS AVE	2301 S CONGRESS AVE
2301 THRASHER LN	2301 THRASHER LN
2302 E 10TH ST	2302 E 10TH ST
2302 MAXWELL LN	2302 MAXWELL LN
2303 SANTA MARIA ST	2303 SANTA MARIA ST
2303 WESTWORTH CIR	2303 WESTWORTH CIR
2303 WILLOW ST BLDG 2	2303 WILLOW ST
2304 MAXWELL LN	2304 MAXWELL LN
2304 NORTHLAND DR	2304 NORTHLAND DR
2304 TRAFALGAR DR	2304 TRAFALGAR DR
2304 WOODMONT AVE	2304 WOODMONT AVE
2305 BARTON HILLS DR	2305 BARTON HILLS DR
2305 BARTON FILLS DR	2305 E 17TH ST
2305 MC CULLOUGH ST	2305 MC CULLOUGH ST
2305 SANTA ROSA ST 2305 WESTOVER RD	2305 SANTA ROSA ST
	2305 WESTOVER RD
2306 BONITA ST	2306 BONITA ST
2306 FORTUNE DR	2306 FORTUNE DR
2306 MAXWELL LN	2306 MAXWELL LN
2306 PRUETT ST	712 HEARN ST
2306 S 2ND ST	2306 S 2ND ST
2307 W 12TH ST	2307 W 12TH ST
2308 ARPDALE ST	2308 ARPDALE ST
2308 MAXWELL LN	2308 MAXWELL LN
2308 WESTOAK DR	2308 WESTOAK DR
2309 E 5TH ST	2309 E 5TH ST
2309 QUARRY RD	2309 QUARRY RD
2310 MAXWELL LN	2310 MAXWELL LN
2310 W 7TH ST	2310 W 7TH ST
2311 MONTCLAIRE ST	2311 MONTCLAIRE ST
2311 QUARRY RD	2311 QUARRY RD
2311 WESTROCK DR	2311 WESTROCK DR
2312 FARNSWOOD CIR	2312 FARNSWOOD CIR
2312 MAXWELL LN	2312 MAXWELL LN
2314 WESTOAK DR	2314 WESTOAK DR
2314 WOODLAWN BLVD	2314 WOODLAWN BLVD
2314 WOODLAWN BOULEVARD	2314 WOODLAWN BLVD
2315 SOUTHERN OAKS DR	2315 SOUTHERN OAKS DR
2316 W 7TH ST	2316 W 7TH ST
2317 W 8TH ST	2317 W 8TH ST
2318 MORELOS ST	2318 MORELOS ST
2320 WESTLAKE DR	2320 WESTLAKE DR
2323 NEWFIELD LN	2323 NEWFIELD LN
2324 WESTOAK DR	2324 WESTOAK DR
2328 MONTCLAIRE ST	2328 MONTCLAIRE ST
2328 WESTFOREST DR	2328 WESTFOREST DR
2330 E CYPRESS PT	2330 CYPRESS POINT EAST
2331 WESTOAK DR	2331 WESTOAK DR

2333 WESTOAK DR	2333 WESTOAK DR
2335 WESTOAK DR	2335 WESTOAK DR
2400 BRIDLE PATH	2400 BRIDLE PATH
2400 E 12TH ST	2400 E 12TH ST
2401 INDIAN TRL	2401 INDIAN TRL
2401 OAK HAVEN CIR	2401 OAK HAVEN CIR
2401 TRAILSIDE DR	2401 TRAILSIDE DR
2402 HANCOCK DR	2402 HANCOCK DR
2402 OAK CREST AVE	2402 OAK CREST AVE
2402 SONORA CT	2402 SONORA CT
2402 THORNTON RD BLDG 2	2402 THORNTON RD Bldg 2
2403 E 9TH ST BLDG 2	2403 E 9TH ST
2403 INDIAN TRL	2403 INDIAN TRL
2403 KATHY CV	2403 KATHY CV
2403 OAK CREST AVE	2403 OAK CREST AVE
2403 ROCK TERRACE CIR	2403 ROCK TERRACE CIR
2404 HANCOCK DR	2404 HANCOCK DR
2404 ROCK TERRACE CIR	2404 ROCK TERRACE CIR
2404 S 2ND ST	2404 S 2ND ST
2404 SANTA MARIA ST	2404 SANTA MARIA ST
2404 SWEETBRUSH DR	2404 SWEETBRUSH DR
2404 WHITE HORSE TRL	2404 WHITE HORSE TRL
2405 E 11TH ST	2405 E 11TH ST
2406 E 12TH ST	2406 E 12TH ST
2406 E 8TH ST	2406 E 8TH ST
2406 HAVENSIDE DR	2406 HAVENSIDE DR
2406 LAKE AUSTIN BLVD	2406 LAKE AUSTIN BLVD
2407 W 10TH ST	2407 W 10TH ST
2408 GLEN SPRINGS WAY	2408 GLEN SPRINGS WAY
2409 EUCLID AVE	2409 EUCLID AVE
2410 W 10TH ST	2410 W 10TH ST
2411 DURWOOD ST	2411 DURWOOD ST
2411 MC CALL RD	2411 MC CALL RD
2411 PEMBERTON PL	2411 PEMBERTON PL
2411 WINSTED LN	2411 WINSTED LN
2412 VISTA LN	2412 VISTA LN
2413 MC CALL RD	2413 MC CALL RD
2414 E 11TH ST	2414 E 11TH ST
2414 W 12TH ST	2414 W 12TH ST
2415 E 10TH ST	2415 E 10TH ST
2416 KEATING LN	2416 KEATING LN
2419 S 5TH ST	2419 S 5TH ST
2476 WAYMAKER WAY	2476 WAYMAKER WAY
2500 KINNEY RD	2500 KINNEY RD Bldg 1
2500 ROCK TERRACE DR	2500 ROCK TERRACE DR
2500 South 183	2500 S US 183 HWY SB
2501 DEERFOOT TRL	2501 DEERFOOT TRL
2501 S 6TH STREET	2501 S 6TH ST
2501 WOODMONT AVE	2501 WOODMONT AVE
2502 INDIAN TRL	2502 INDIAN TRL
2502 PRINCETON DR	2502 PRINCETON DR

2502 RAE DELL AVE	2502 RAE DELL AVE
2503 E 4TH ST	2503 E 4TH ST
2504 BLUFFVIEW DR	2504 BLUFFVIEW DR
2504 WILKE DR	2504 WILKE DR
2505 BLUFFVIEW DR	2505 BLUFFVIEW DR
2505 WOODMONT AVE	2505 WOODMONT AVE
2507 AUDUBON PL	LOT 11 BLK C GREENBRIAR SEC 1
2508 BRIDLE PATH	2508 BRIDLE PATH
2508 E 4TH ST	2508 E 4TH ST
2508 WILLOW ST	2508 WILLOW ST
2510 E 4TH ST	2510 E 4TH ST
2510 S Congress	2510 S CONGRESS AVE
2511 ADDISON AVE	2511 ADDISON AVE
2511 E 5TH ST	2511 E 5TH ST
2511 WILLOW ST	2511 WILLOW ST
2512 RIDGEVIEW ST	2512 RIDGEVIEW ST
2513 ARION CIR 2513 GREAT OAKS PKWY	2513 ARION CIR 2513 GREAT OAKS PKWY
2513 GREAT OAKS PKWY 2513 WILLOW ST	2513 GREAT OAKS PKWY 2513 WILLOW ST
2513 WINSTED LN	2513 WINSTED LN
2515 EUCLID AVE	2515 EUCLID AVE
2518 HARRIS BLVD	2518 HARRIS BLVD
2521 HARTFORD RD	2521 HARTFORD RD
2521 JARRATT AVE	2521 JARRATT AVE
2537 SOL WILSON AVE	2537 SOL WILSON AVE
2600 EDGEWATER DRIVE	2600 EDGEWATER DR
2600 TANGLEWOOD TRL	2600 TANGLEWOOD TRL
2601 BARTON HILLS DR	2601 BARTON HILLS DR
2601 ROCKINGHAM DR	2601 ROCKINGHAM DR
2602 CASCADE DR	2602 CASCADE DR
2602 DEERFOOT TRL	2602 DEERFOOT TRL
2602 S 3RD ST	2602 S 3RD ST
2603 E 3RD ST	2603 E 3RD ST
2603 EUCLID AVE	2603 EUCLID AVE
2603 PLIMOREEK CIP	2603 LITTLE JOHN LN
2603 PLUMCREEK CIR	2603 PLUMCREEK CIR
2604 E 4TH ST	2604 E 4TH ST
2604 FOXGLEN DR	2604 FOXGLEN DR
2604 FRANCISCO ST	2604 FRANCISCO ST
2604 OAKLAWN AVE	2604 OAKLAWN AVE
2604 WOODMONT AVE	2604 WOODMONT AVE
2605 DIAZ ST	2605 DIAZ ST
2605 E 4TH ST	2605 E 4TH ST
2605 LITTLE JOHN LN	2605 LITTLE JOHN LN
2605 RAE DELL AVE	2605 RAE DELL AVE
2605 ROCKINGHAM DR	2605 ROCKINGHAM DR
2605 SHERWOOD LN	2605 SHERWOOD LN
2605 SOL WILSON AVE	2605 SOL WILSON AVE
2606 BLAND ST	2606 BLAND ST
2606 GREENLAWN PKWY	2606 GREENLAWN PKWY
2606 OAK CREST AVE	2606 OAK CREST AVE

2606 STRATFORD DR	2606 STRATFORD DR
2607 FISET DR	2607 FISET DR
2608 FRANCISCO ST	2608 FRANCISCO ST
2609 E 4TH ST	LOT 10 BLK 3 OLT 11 DIV O CHERNOSKY
	ME
2609 W 49TH HALF ST	2609 W 49TH HALF ST
2609 WILSON ST	2609 WILSON ST
2610 CANTERBURY ST	2610 CANTERBURY ST
2610 GERAGHTY AVE	2610 GERAGHTY AVE
2610 HILLVIEW RD	2610 HILLVIEW RD
2611 Canterbury	2611 CANTERBURY ST Bldg BD
2614 E 2ND ST	2614 E 2ND ST
2614 FRIAR TUCK LN	2614 FRIAR TUCK LN
2614 Rio Grande	2614 RIO GRANDE ST
2614 SHERWOOD LN	2614 SHERWOOD LN
2615 E 4TH ST	2615 E 4TH ST
2615 PEMBROOK TRL	2615 PEMBROOK TRL
2617 E 4TH ST	2617 E 4TH ST
2618 E 4TH ST	2618 E 4TH ST
2622 MARIA ANNA RD	2622 MARIA ANNA RD
2624 DEERFOOT TRL	2624 DEERFOOT TRL
2626 SPRING LN	2626 SPRING LN
2640 BARTON HILLS DR	2640 BARTON HILLS DR
2645 W 45TH STREET	2645 W 45TH ST
2700 E 3RD ST	2700 E 3RD ST
2700 E CESAR CHAVEZ ST	2700 E CESAR CHAVEZ ST
2700 FRIAR TUCK LN	2700 FRIAR TUCK LN
2701 RAE DELL AVE	2701 RAE DELL AVE
2701 RICHCREEK RD	2701 RICHCREEK RD
2702 MOONLIGHT BND	2702 MOONLIGHT BND
2702 OAK PARK DR	2702 OAK PARK DR
2702 ROCKINGHAM DR	2702 ROCKINGHAM DR
2703 LITTLE JOHN LN	2703 LITTLE JOHN LN
2704 DANCY ST	2704 DANCY ST
2704 MOUNTAIN LAUREL DR	2704 MOUNTAIN LAUREL DR
2706 STACY LN	2706 STACY LN
2707 MARIA ANNA RD	2707 MARIA ANNA RD
2707 S 5TH ST	2707 S 5TH ST
2708 CLARKDALE LN	2708 CLARKDALE LN
2709 ADDISON AVE	2709 ADDISON AVE
2709 PECOS ST	2709 PECOS ST
2710 BOWMAN AVE	2710 BOWMAN AVE
2710 FRANCISCO ST	2710 FRANCISCO ST
2710 SCENIC DR	2710 SCENIC DR
2711 STACY LN	2711 STACY LN
2711 West Anderson Lane	2711 W ANDERSON LN
2712 MARIA ANNA RD	2712 MARIA ANNA RD
2713 STACY LN	2713 STACY LN
2714 GERAGHTY AVE	2714 GERAGHTY AVE
2715 E 3RD ST	2715 E 3RD ST
2715 SWEENEY LN	2715 SWEENEY LN
ZI IO OVVELINET LIN	

2721 BARTON SKWY	2721 BARTON SKWY
2731 WEBBERVILLE RD	2731 WEBBERVILLE RD
2800 DEL CURTO ROAD (with/resub of SP-2016-0208C)	2800 DEL CURTO RD
2800 Del Curto Site Plan Revision	2800 DEL CURTO RD
2800 EDGEWATER DR	2800 EDGEWATER DR
2800 EDGEWATER DRIVE	2800 EDGEWATER DR Bldg BD
2801 CEDARVIEW DR	2801 CEDARVIEW DR
2801 E 22ND ST	2801 E 22ND ST
2801 OAK HAVEN DR	2801 OAK HAVEN DR
2802 CEDARVIEW DR	2802 CEDARVIEW DR
2802 OAK HAVEN DR	2802 OAK HAVEN DR
2802 OAK PARK DR	2802 OAK PARK DR
2802 RAE DELL AVE	2802 RAE DELL AVE
2803 BONNIE RD	2803 BONNIE RD
2803 BREEZE TER	2803 BREEZE TER
2803 OAK HAVEN DR	2803 OAK HAVEN DR
2803 Pearce Road Boat Dock	2803 PEARCE RD Bldg BD
2804 LAFAYETTE AVE	2804 LAFAYETTE AVE
2804 Rivercrest Drive Boat Dock	2804 RIVERCREST DR Bldg BD
2806 BRINWOOD AVE	2806 BRINWOOD AVE
2806 GERAGHTY AVE	2806 GERAGHTY AVE
2807 BONNIE RD	2807 BONNIE RD
2807 GARWOOD ST	2807 GARWOOD ST
2807 WADE AVE	2807 WADE AVE
2809 CARLTON RD	2809 CARLTON RD
2809 FRENCH PL	LOT 6 BLK 7 OLT 31 DIV C FOREST HILLS
2809 FRENCH PLACE	2809 FRENCH PL
2809 PRADO ST	2809 PRADO ST
2813 PRADO ST	2813 PRADO ST
2821 PALOMINO TRL	2821 PALOMINO TRL
2900 BRINWOOD AVE	2900 BRINWOOD AVE
2900 CEDARVIEW DR	2900 CEDARVIEW DR
2901 CASTRO ST	2901 CASTRO ST
2901 CEDARVIEW DR	2901 CEDARVIEW DR
2901 FRENCH PL	2901 FRENCH PL
2901 North Lamar Blvd	2901 N LAMAR BLVD
2902 CLEARVIEW DR	2902 CLEARVIEW DR
2902 GONZALES ST	2902 GONZALES ST
2902 OAKLANE DR	2902 OAKLANE DR
2903 E 14TH ST	2903 E 14TH ST
2903 E 2ND STREET	2903 E 2ND ST
2903 OAKLANE DR	2903 OAKLANE DR
2904 REGENTS PARK	2904 REGENTS PARK
2904 WEBBERVILLE RD	2904 WEBBERVILLE RD
2905 DOVER PL	2905 DOVER PL
2905 GREENLEE DR	2905 GREENLEE DR
2905 NIAGARA DR	2905 NIAGARA DR
2905 OAK PARK DR	2905 OAK PARK DR
2905 OAKLANE DR	2905 OAK PARK BIK
2905 PECAN SPRINGS RD	2905 PECAN SPRINGS RD
2905 WESTHILL DR	2905 WESTHILL DR
2000 WEOTHER DIX	2000 WEOTHER DIX

2906 ALLISON DR	2906 ALLISON DR
2907 STRATFORD DR	2907 STRATFORD DR
2908 PRADO ST	2908 PRADO ST
2909 DOVER PL	2909 DOVER PL
2909 KUHLMAN AVE	2909 KUHLMAN AVE
2911 BRINWOOD AVE	2911 BRINWOOD AVE
2914 SORIN ST *SMART HOUSING-PRODUCTION BUILDER*	2914 SORIN ST
2916 E 13TH ST	2916 E 13TH ST
2916 KASSARINE PASS	2916 KASSARINE PASS
2917 BRASS BUTTONS TRL	2917 BRASS BUTTONS TRL
2917 E 14TH ST	2917 E 14TH ST
2917 LYONS RD	2917 LYONS RD
2918 KASSARINE PASS	2918 KASSARINE PASS
2919 E 13TH ST	2919 E 13TH ST
2921 LYONS RD	2921 LYONS RD
2922 E 13TH ST	2922 E 13TH ST
2923 MORENO ST *SMART HOUSING- PRODUCTION BUILDER*	2923 MORENO ST
2929 KASSARINE PASS	2929 KASSARINE PASS
30 CHALMERS AVE	30 CHALMERS AVE
300 Colorado Office	300 COLORADO ST
3000 BONNIE RD	3000 BONNIE RD
3000 FUNSTON ST	3000 FUNSTON ST
3001 E 12TH STREET	3001 E 12TH ST
3001 VILLAGE DR	3001 VILLAGE DR
3002 RIVERCREST DR	3002 RIVERCREST DR
3003 E 18TH ST	3003 E 18TH ST
3003 OAK HAVEN DR	3003 OAK HAVEN DR
3003 RAY WOOD DR BLDG 2	3003 RAY WOOD DR Bldg 2
3003 WILLOWOOD CIR	3003 WILLOWOOD CIR
3004 CASTRO ST	3004 CASTRO ST
3004 GILBERT ST	3004 GILBERT ST
3004 KINNEY AVE	3004 KINNEY AVE
3004 LAFAYETTE AVE	3004 LAFAYETTE AVE
3004 PIN OAK CT	3004 PIN OAK CT
3004 PRADO ST	3004 PRADO ST
3004 RAY WOOD DR	3004 RAY WOOD DR
3005 FRENCH PL	3005 FRENCH PL
3005 PIN OAK CT	3005 PIN OAK CT
3006 CEDARVIEW DR	3006 CEDARVIEW DR
3006 LOCKE LN	3006 LOCKE LN
3006 OAK HAVEN DR	3006 OAK HAVEN DR
3007 CATALINA DRIVE Bldg 2	3007 CATALINA DR Bldg 2
3007 GARWOOD ST	3007 GARWOOD ST
3008 E 18TH ST	3008 E 18TH ST
3008 FIRWOOD DR	3008 FIRWOOD DR
3009 BOWMAN AVE	3009 BOWMAN AVE
3009 CLAWSON RD	3009 CLAWSON RD
3009 NORTHEAST DR	3009 NORTHEAST DR
3009 WESTLAKE DR	3009 WESTLAKE DR
3009 Westlake Drive	3009 WESTLAKE DR
301 PRESSLER ST	301 PRESSLER ST

3010 FONTANA DR	3010 FONTANA DR
3010 HUNT TRL	3010 HUNT TRL
3010 PIN OAK CT	3010 PIN OAK CT
3010 WEBBERVILLE RD	3010 WEBBERVILLE RD
3011 PRADO ST	3011 PRADO ST
3012 STOKES DR	3012 STOKES DR
3013 CARLISLE DR	3013 CARLISLE DR
3013 E 17TH ST	3013 E 17TH ST
3014 E 14TH ST	3014 E 14TH ST
3015 Westlake	3015 WESTLAKE DR Bldg BD
3017 E 14TH ST	3017 E 14TH ST
303 E LIVE OAK ST	303 E LIVE OAK ST
304 W JOHANNA ST	304 W JOHANNA ST
304 W MARY ST	304 W MARY ST
305 W 5th Street	303 W 5TH ST
307 W ELIZABETH ST	307 W ELIZABETH ST
308 FRANKLIN BLVD	308 FRANKLIN BLVD
309 OERTLI LN BLDG 2	309 OERTLI LN Bldg 2
310 CANION ST	310 CANION ST
310 W NORTH LOOP BLVD	310 W NORTH LOOP BLVD
3101 W WELLS BRANCH PKWY	3101 W WELLS BRANCH PKWY
3102 E 13TH ST	3102 E 13TH ST
3102 E ISTH ST 3102 GARDEN VILLA LN	3102 GARDEN VILLA LN
3102 SOUTH OAK DR Bldg. 2	3102 SOUTH OAK DR
3103 OAKMONT BLVD	3103 OAKMONT BLVD
3104 BRINWOOD AVE	3104 BRINWOOD AVE
3104 HARRIS BLVD	3104 HARRIS BLVD
3104 LAFAYETTE AVE	3104 LAFAYETTE AVE
3104 WHITEWAY DR	3104 WHITEWAY DR
3105 WHITEPINE DR	3105 WHITEPINE DR
311 HAVANA STREET	311 HAVANA ST
311 W MONROE ST	311 W MONROE ST
3111 GARWOOD ST	3111 GARWOOD ST
3112 SACBE CV	3112 SACBE CV
3113 SKI SHORES TERRACE	3113 SKI SHORES TER
3117 MARY ST	3117 MARY ST
3126 MARY ST	3126 MARY ST
3128 FATHER JOE ZNOTAS ST	3128 FATHER JOE ZNOTAS ST
313 BLACKSON AVE	313 BLACKSON AVE
314 W 34TH ST	314 W 34TH ST
315 Pressler (W/R SP-2015-0351C)	301 PRESSLER ST
316 W 34TH ST	316 W 34TH ST
3201 BOWMAN AVE	3201 BOWMAN AVE
3201 CHERRYWOOD RD	3201 CHERRYWOOD RD
3201 STRATFORD HILLS LN	3201 STRATFORD HILLS LN
3202 SUNNY LN	3202 SUNNY LN
3203 BRIDLE PATH	3203 BRIDLE PATH
3203 HOLTON ST	3203 HOLTON ST
3204 BRIDLE PATH	3204 BRIDLE PATH
3204 CLAWSON ROAD Bldg 1	3204 CLAWSON RD Bldg 1
3204 GARDEN VILLA LN	3204 GARDEN VILLA LN

3204 WESTHILL DR	3204 WESTHILL DR
3205 CLAWSON RD	3205 CLAWSON RD
3205 DOLPHIN DR	3205 DOLPHIN DR
3205 FUNSTON ST	3205 FUNSTON ST
3205 HOLTON ST	3205 HOLTON ST
3206 FRENCH PL	3206 FRENCH PL
3206 JOHN CAMPBELLS TRL	3206 JOHN CAMPBELLS TRL
3206 LARRY LN	3206 LARRY LN
3207 FUNSTON ST	3207 FUNSTON ST
3208 LOCKE LN	3208 LOCKE LN
3209 BREEZE TER	3209 BREEZE TER
3209 CLAWSON RD BLDG 3	3209 CLAWSON RD Bldg 3
321 W. 6th	321 W 6TH ST
3210 FRENCH PL	3210 FRENCH PL
3211 DOLPHIN DR	3211 DOLPHIN DR
3211 OAKMONT BLVD	3211 OAKMONT BLVD
3213 HARRIS PARK AVE	3211 DARMONT BLVD 3213 HARRIS PARK AVE
3213 MALNUT AVE	3213 WALNUT AVE
3214 WINDSOR RD	3214 WINDSOR RD
3215 MEREDITH ST	3215 MEREDITH ST
3217 Davis Lane	3217 DAVIS LN
3219 FUNSTON ST	3219 FUNSTON ST
3219 Manor Road	3219 PONSTON ST 3219 MANOR RD
3220 SMOKY RIDGE	3220 SMOKY RIDGE
3232 E Cesar Chavez	3232 E CESAR CHAVEZ ST
33 CHALMERS AVE	33 CHALMERS AVE
3300 CLEARVIEW DR	3300 CLEARVIEW DR
3300 CLEARVIEW DR 3300 E 7th Office (W/R SP-2018-0322C)	3300 CLEARVIEW DR
3300 LOCKE LN	3300 L 7 HT 31
3300 WESTHILL DR	3300 WESTHILL DR
3301 YELLOWPINE TER	3301 YELLOWPINE TER
3302 GOODWIN AVE	3302 GOODWIN AVE
3302 SANDERLING TRL	3302 SANDERLING TRL
3302 THOMPSON ST	3302 THOMPSON ST
3303 Far View	3303 FAR VIEW DR Bldg BD
3303 SOUTHILL CIR	3303 SOUTHILL CIR
3304 STONERIDGE RD	3308 STONERIDGE RD Bldg 3
3305 SKYLARK DR	3305 SKYLARK DR
3305 WESTLAND DR	3305 WESTLAND DR
3307 KAY ST	3307 KAY ST
3308 ROSEFINCH TRL	3308 ROSEFINCH TRL
3309 GARDEN VILLA LN	3309 GARDEN VILLA LN
3310 LARRY LN	3310 LARRY LN
3311 ROSEFINCH TRL	3311 ROSEFINCH TRL
3312 BIG BEND DR	3312 BIG BEND DR
3312 DUVAL STREET	3312 DIVAL ST
3315 GILBERT STREET	3315 GILBERT ST
3319 MC CURDY ST *PRODUCTION BUILDER*	3319 MC CURDY ST
3336 MOUNT BONNELL RD	3336 MOUNT BONNELL RD
3336 Mt Bonnell Road	3336 MOUNT BONNELL RD
3400 BUNNY RUN	3400 BUNNY RUN
OTOO DOININ I NOIN	OTOO DOINNI IVON

3400 RIVER RD	3400 RIVER RD
3401 SPANISH OAK DR	3401 SPANISH OAK DR
3402 RANDOLPH RD	3402 RANDOLPH RD
3403 CAMBRIDGE CT	3403 CAMBRIDGE CT
3405 CAMBRIDGE CT	3405 CAMBRIDGE CT
3405 LARRY LN	3405 LARRY LN
3405 WOODROW ST	3405 WOODROW ST
3406 CAMBRIDGE CT	3406 CAMBRIDGE CT
3406 Foothill Ter	3406-1/2 FOOTHILL TER
3406 GONZALES ST	3406 GONZALES ST
3406 TAYLORS DR	3406 TAYLORS DR
3409 NEAL ST	3409 NEAL ST
3409 PENNSYLVANIA AVE BLDG 1	3409 PENNSYLVANIA AVE Bldg 1
3409 PENNSYLVANIA AVENUE BIdg 2	3409 PENNSYLVANIA AVE Bldg 2
3410 DALTON ST	3410 DALTON ST Bldg 2
3411 NEAL ST	3411 NEAL ST
3411 SPANISH OAK DR	3411 SPANISH OAK DR
3412 FOOTHILL PKWY	3412 FOOTHILL PKWY
3412 McCall Lane	3410-1/2 MC CALL LN
3412 ROSEFINCH TRL	3412 ROSEFINCH TRL
3414 PENNSYLVANIA AVE	3414 PENNSYLVANIA AVE
3415 ROSEFINCH TRL	3415 ROSEFINCH TRL
3416 PINNACLE RD	3416 PINNACLE RD
3500 CACTUS WREN WAY	3500 CACTUS WREN WAY
3501 PINNACLE RD	3501 PINNACLE RD
3503 KAY ST	3503 KAY ST
3503 SCENIC HILLS DR	3503 SCENIC HILLS DR
3505 PURPLE HERON DR	3505 PURPLE HERON DR
3505 RIVER RD	3505 RIVER RD
3505 TAYLORS DR	3505 TAYLORS DR
3506 ROBINSON AVE	3506 ROBINSON AVE
3507 OAK SPRINGS DR	3507 OAK SPRINGS DR
3509 PEREGRINE FALCON DR	3509 PEREGRINE FALCON DR
3509 STARLINE DR	3509 STARLINE DR
3511 STARLINE DR	3511 STARLINE DR
3517 CEPEDA ST * SMART HOUSING - PRODUCTION BUILDER*	3517 CEPEDA ST
3521 BUNNY RUN	3521 BUNNY RUN
3521 Convict Hill Day Care	3521 CONVICT HILL RD
3523 STONERIDGE RD	3523 STONERIDGE RD
3600 RIVERCREST DR	3600 RIVERCREST DR
3601 EDGEMONT DR	3601 EDGEMONT DR
3601 STONERIDGE ROAD	3601 STONERIDGE RD
3602 GRANT ST	3602 GRANT ST
3602 PENNSYLVANIA AVE	3602 PENNSYLVANIA AVE
3603 STONERIDGE RD	3603 STONERIDGE RD
3603 VILLA CT	3603 VILLA CT
3605 OAK SPRINGS DRIVE Bldg 2	3605 OAK SPRINGS DR Bldg 2
3605 STONERIDGE ROAD	3605 STONERIDGE RD
3606 FALL TRL	3606 FALL TRL
3607 GRANT ST	3607 GRANT ST
3607 PINNACLE ROAD Unit 5	3607 PINNACLE RD Unit 5

3608 PENNSYLVANIA AVE	3608 PENNSYLVANIA AVE
3609 WILSON ST	3609 WILSON ST
3611 MUNSON ST	3611 MUNSON ST
3613 MUNSON ST	3613 MUNSON ST
3614 PENNSYLVANIA AVE	3614 PENNSYLVANIA AVE
3629 PEREGRINE FALCON DR	3629 PEREGRINE FALCON DR
3701 EASTLEDGE DR	3701 EASTLEDGE DR
3702 CLARKSON AVE	3702 CLARKSON AVE
3704 RANCH CREEK DR	3704 RANCH CREEK DR
3705 GOVALLE AVE	3705 GOVALLE AVE
3705 KENNELWOOD RD	3705 KENNELWOOD RD
3705 WILSON ST	3705 WILSON ST
3707 RIVERCREST DR	3707 RIVERCREST DR
3707 Taylors Drive	3707 TAYLORS DR
3708 LAUREL LEDGE LN	3708 LAUREL LEDGE LN
3710 MANORWOOD RD	3710 MANORWOOD RD
3711 CEDAR ST	3711 CEDAR ST
3711 Westlake Drive Boat Dock	3711 WESTLAKE DR Bldg BD
3712 MANORWOOD RD	3712 MANORWOOD RD
3759 VALLEY VIEW ROAD	3759 VALLEY VIEW RD
3800 E 12TH ST	3800 E 12TH ST
3800 Island Way	3800 ISLAND WAY
3801 Westlake	3801 WESTLAKE DR
3802 BALCONES DR	3802 BALCONES DR
3802 GRAYSON LN	3802 GRAYSON LN
3802 MANORWOOD RD	3802 MANORWOOD RD
3804 RIDGELEA DR	3804 RIDGELEA DR
3805 AVENUE B	3805 AVENUE B
3809 ROCKLEDGE DR	3809 ROCKLEDGE DR
3813 WILSON ST	3813 WILSON ST
3900 RIDGELEA DR	3900 RIDGELEA DR
3901 BROOKVIEW RD	3901 BROOKVIEW RD
3901 TONKAWA TRL	3901 TONKAWA TRL
3905 IDLEWILD RD	3905 IDLEWILD RD
3905 PETES PATH	3905 PETES PATH
3906 PEARCE RD	3906 PEARCE RD
3912 BECKER AVE	3912 BECKER AVE
3933 BALCONES DR	3933 BALCONES DR
3rd & Brazos	215 BRAZOS ST
400 ACRE FITZPATRICK TRACT / 9100 RAMIREZ LN	9100 RAMIREZ LN
400 BLACKSON AVE	400 BLACKSON AVE
400 KREBS LN	400 KREBS LN
4000 BALCONES DR	4000 BALCONES DR
4000 RIDGELEA DR	4000 RIDGELEA DR
4001 SIERRA DR	4001 SIERRA DR
4003 MESA CV	4003 MESA CV
4004 WATERSEDGE DR	4004 WATERSEDGE DR
4005 EDGEMONT DR	4005 EDGEMONT DR
4005 SIDEHILL PATH	4005 SIDEHILL PATH
4006 BROOKVIEW RD	4006 BROOKVIEW RD
4007 CLAWSON RD	4007 CLAWSON RD

4007 EDGEMONT DR	4007 EDGEMONT DR
401 HAMMACK DR	401 HAMMACK DR
401 N Bluff Residences	401 NORTH BLUFF DR
401 S 1st St.	401 S 1ST ST
401 W MILTON ST	401 W MILTON ST
4014 CLAWSON RD	4014 CLAWSON RD
402 ZENNIA ST	402 ZENNIA ST
4025 VALLEY VIEW RD	4025 VALLEY VIEW RD Bldg 2
403 RIDGEWOOD RD	403 RIDGEWOOD RD
404 KREBS LN	404 KREBS LN
405 KREBS LN	405 KREBS LN
405 SOUTH PARK DR	405 SOUTH PARK DR
405 W ELIZABETH ST	405 W ELIZABETH ST
406 KREBS LN	406 KREBS LN
407 CHERRY HILL DR BLDG 1	407 CHERRY HILL DR Bldg 1
407 DELMAR AVE	407 DELMAR AVE
407 RIDGEWOOD RD	407 RIDGEWOOD RD
408 HAMMACK DR BLDG 2	408 HAMMACK DR Bldg 2
408 PHILCO DR	408 PHILCO DR
408 W 34TH ST	408 W 34TH ST
408 W O DELL ST	408 W O DELL ST
409 CHERRY HILL DRIVE	409 CHERRY HILL DR
409 W O DELL ST	409 W O DELL ST
410 KREBS LN	410 KREBS LN
410 W O DELL ST	410 W O DELL ST
4100 RIDGELEA DR	4100 RIDGELEA DR
4100 SANDY ACRES RD	4100 SANDY ACRES RD
4101 CHURCHILL DOWNS DR	4101 CHURCHILL DOWNS DR
4102 RIDGELEA DR	4102 RIDGELEA DR
4104 IDLEWILD RD	4104 IDLEWILD RD
4108 PAINT ROCK DR	4108 PAINT ROCK DR
411 LAKE CLIFF TRL	411 LAKE CLIFF TRL
4118 BURNEY DR	4118 BURNEY DR
4119 EDWARDS MOUNTAIN DR	4119 EDWARDS MOUNTAIN DR
4161 WESTLAKE DR	4161 WESTLAKE DR
418 E. Highland Mall Blvd.	418 E HIGHLAND MALL BLVD
4200 Rivercrest Drive	4200 RIVERCREST DR Bldg BD
4200 WATERSEDGE CV	4200 WATERSEDGE CV
4200 WILDWOOD RD	4200 WILDWOOD RD
4201 BROOKVIEW ROAD	ABS 346 SUR 9 HAWKINS T ACR 8.45
4201 CLIFFWOOD CV	4201 CLIFFWOOD CV
4201 SHOAL CREEK BLVD	4201 SHOAL CREEK BLVD
4204 BELLVUE AVE	4204 BELLVUE AVE
4204 SHOALWOOD AVE	4204 SHOALWOOD AVE
4207 CASWELL AVE	4207 CASWELL AVE
4207 Waters Edge Boat Dock	4207 WATERSEDGE CV
4209 AFTON LN	4209 AFTON LN
4209 WATERSEDGE CV	4209 WATERSEDGE CV
4210 Watersedge Cove	4210 WATERSEDGE CV Bldg BD
4212 SINCLAIR AVE	4212 SINCLAIR AVE
4213 Watersedge Cove	4213 WATERSEDGE CV Bldg BD
12 10 114.01004y0 0010	12.10 WITE ROLD OF DIAG DD

4301 PRICKLY PEAR DR	4301 PRICKLY PEAR DR
4301 SPEEDWAY	4301 SPEEDWAY
4304 ROSEDALE AVE BLDG 2	4304 ROSEDALE AVE Bldg 2
4307 Michaels Cove Tram	4307 MICHAELS CV
4309 BELLVUE AVE	4309 BELLVUE AVE
4309 DUDLEY DR	4309 DUDLEY DR
4311 JINX AVE	4311 JINX AVE
4312 SINCLAIR AVE	4312 SINCLAIR AVE
4313 JINX AVE	4313 JINX AVE
4314 ROSEDALE AVE	4314 ROSEDALE AVE
4322 AIRPORT BLVD	4322 AIRPORT BLVD
44 East	44 EAST AVE
4400 JINX AVE	4400 JINX AVE
4401 WATERFORD PL	4401 WATERFORD PL
4402 BANISTER LN	4402 BANISTER LN
4402 Rivercrest Drive	4402 RIVERCREST DR Bldg BD
4404 BANISTER LN	4404 BANISTER LN
4404 ROSEDALE AVE	4404 ROSEDALE AVE
4408 JINX AVE	4408 JINX AVE
4408 LONG CHAMP DR	4408 LONG CHAMP DR
4408 RAMSEY AVE	4408 RAMSEY AVE
4412 BANISTER LN	4412 BANISTER LN
4413 LAREINA DR	4413 LAREINA DR
4414 BANISTER LN	4414 BANISTER LN
4416 BANISTER LN	4416 BANISTER LN
4418 BELLVUE AVE	4418 BELLVUE AVE
4420 JINX AVE	4420 JINX AVE
4425 JESTER DR	4425 JESTER DR
4427 BANISTER LN	4427 BANISTER LN
4427 GILLIS ST	4427 GILLIS ST
4427 GILLIS STREET	4427 GILLIS ST
4429 GILLIS ST	4429 GILLIS ST
4430 HANK AVE	4430 HANK AVE
4500 E 51ST STREET	4500 E 51ST ST
4500 LAREINA DR	4500 LAREINA DR
4500 RIVER WOOD CT	4500 RIVER WOOD CT
4501 COLORADO XING	4501 COLORADO XING
4501 GARNETT ST	4501 GARNETT ST
4501 S 3RD ST	4501 S 3RD ST
4501 SPANISH OAK TER	4501 SPANISH OAK TER
4502 EDGEMONT DR	4502 EDGEMONT DR
4503 ASHLEY WAY	4503 ASHLEY WAY
4503 EDGEMONT DR	4503 ASHLET WAT
4504 CRESTWAY DR	4504 CRESTWAY DR
4504 MOUNT VERNON DR	4504 MOUNT VERNON DR
4504 OAKMONT BLVD	4504 OAKMONT BLVD
4505 BULL CREEK RD	4505 BULL CREEK RD
4505 DEPEW AVE	4505 DEPEW AVE
4505 GARNETT ST	4505 GARNETT ST
4505 SHOAL CREEK BLVD	4505 SHOAL CREEK BLVD
4506 S 2ND ST	4506 S 2ND ST

4507 BULL CREEK RD	4507 BULL CREEK RD
4507 MERLE DR	4507 MERLE DR
4508 PLACID PL	4508 PLACID PL
4509 CITY PARK RD	4509 CITY PARK RD
4509 OAKMONT BLVD	4509 OAKMONT BLVD
4509 S 2ND ST	4509 S 2ND ST
4510 RICHMOND AVE	4510 RICHMOND AVE
4510 Rivercrest Boat Dock	4510 RIVERCREST DR
4511 VINSON DR BLDG 5 *INTERESTED PARTY ON FILE*	4511 VINSON DR Bldg 5
4511 VINSON DR BLDG 6 *INTERESTED PARTY ON FILE*	4511 VINSON DR Bldg 6
4511 VINSON DR BLDG 7 *INTERESTED PARTY ON FILE*	4511 VINSON DR Bldg 7
4512 AVENUE C	4512 AVENUE C
4512 LAREINA DR	4512 LAREINA DR
4512 MOUNT VERNON DR	4512 MOUNT VERNON DR
4513 S 3RD ST	4513 S 3RD ST
4515 AVENUE D	4515 AVENUE D
4515 CLAWSON RD	4515 CLAWSON RD
4515 ROSEDALE AVE	4515 ROSEDALE AVE
4515 South Congress Avenue	122 SHERATON AVE
4518 RIMROCK TRL	4518 RIMROCK TRL
4518 SINCLAIR AVE	4518 SINCLAIR AVE
4519 JINX AVE	4519 JINX AVE
4522 RIMROCK TRL	4522 RIMROCK TRL
4522 S 2ND ST	4522 S 2ND ST
4529 S 1ST ST	4529 S 1ST ST
46 ACRE YEATES TRACT / 8300 HERGOTZ LN	8800 HERGOTZ LN
4600 RIDGE OAK DR	4600 RIDGE OAK DR
4601 Island Cove	4601 ISLAND CV
4602 ALF AVE	4602 ALF AVE
4602 CLAWSON RD	4602 CLAWSON RD
4603 MOUNT VERNON DR	4603 MOUNT VERNON DR
4603 SOUTH FOREST DR	4603 SOUTH FOREST DR
4604 CLAWSON RD	4604 CLAWSON RD
4604 ENGLEWOOD DR	4604 ENGLEWOOD DR
4604 OAKMONT BLVD	4604 OAKMONT BLVD
4604 S 2ND ST	4604 S 2ND ST
4604 SINCLAIR AVE	4604 SINCLAIR AVE
4605 SANTA ANNA ST	4605 SANTA ANNA ST
4605 SOUTH FOREST DR	4605 SOUTH FOREST DR
4606 EVANS AVE	4606 EVANS AVE
4606 GOLIAD LN	4606 GOLIAD LN
4607 FINLEY DR	4607 FINLEY DR
4607 SANTA ANNA ST	4607 SANTA ANNA ST
4608 KITTY AVE	4608 KITTY AVE
4608 LEDESMA RD	4608 LEDESMA RD
4608 PHILCO DR	4608 PHILCO DR
4610 ENGLEWOOD DR	4610 ENGLEWOOD DR
4610 GONZALES ST	4610 GONZALES ST Bldg 2
4610 LYONS RD	4610 LYONS RD
4612 GILLIS ST	4612 GILLIS ST
4613 LEATHERLEAF TRL BLDG 2	4613 LEATHERLEAF TRL
	TO TO ELECTRICISEE OF TIME

4615 OAKMONT BLVD	4615 OAKMONT BLVD
4615 S 2ND ST	4615 S 2ND ST
4616 RICHMOND AVE	4616 RICHMOND AVE
4617 ENGLEWOOD DR	4617 ENGLEWOOD DR
4621 MANCHACA RD	4621 MENCHACA RD
4700 CLAWSON RD	4700 CLAWSON RD
4700 LEDESMA RD	4700 LEDESMA RD
4700 MILBURN LN	4700 MILBURN LN Bldg 1
4701 CRESTWAY DR	4701 CRESTWAY DR
4701 CRESTWAY DR BLDG 2	4701 CRESTWAY DR Bldg 2
4701 RUE ST	4701 RUE ST
4701 SHADOW LN	4701 SHADOW LN
4701 SOUTH FOREST DR	4701 SOUTH FOREST DR
4701 SYLVANDALE DR	4701 SYLVANDALE DR
4702 MOUNT VERNON DR	4702 MOUNT VERNON DR
4703 RAMSEY AVE	4703 RAMSEY AVE
4706 AVENUE H	4706 AVENUE H
4706 PROCK LN	4706 PROCK LN
4707 OAKMONT BLVD	4707 OAKMONT BLVD
4708 LOUIS AVE	4708 LOUIS AVE
4709 ENCHANTED LN	4709 ENCHANTED LN
4709 EVERGLADE DR	4709 EVERGLADE DR
4709 MILBURN LN	4709 MILBURN LN
4710 MOUNT VERNON DR	4710 MOUNT VERNON DR
4712 EVANS AVE	4712 EVANS AVE
4714 MOUNT VERNON DR	4714 MOUNT VERNON DR
4716 MOUNT VERNON DR	4716 MOUNT VERNON DR
4717 MOUNT VERNON DR	4717 MOUNT VERNON DR
4726 Bunny Run Boat Dock	4726 BUNNY RUN
4751 CAT MOUNTAIN DR	4751 CAT MOUNTAIN DR
48 East Ave.	48 EAST AVE
4801 MUNSON ST	4801 MUNSON ST
4802 PRECIPICE CV	4802 PRECIPICE CV
4803 ENCHANTED LN	4803 ENCHANTED LN
4803 GLADEVIEW DR	4803 GLADEVIEW DR
4803 PROCK LN	4803 PROCK LN
4803 SINCLAIR AVE	4803 SINCLAIR AVE
4804 FILEY CV	4804 FILEY CV
4804 GLADEVIEW DR	4804 GLADEVIEW DR
4804 LEDESMA RD	4804 LEDESMA RD
4804 PECAN SPRINGS RD	4804 PECAN SPRINGS RD
4804 RIBBECKE AVE	4804 RIBBECKE AVE
4805 ENCHANTED LN	4805 ENCHANTED LN
4805 SINCLAIR AVE	4805 SINCLAIR AVE
4806 CASWELL AVE	4806 CASWELL AVE
4806 WEST FRANCES PL	4806 WEST FRANCES PL
4807 LANSING DR	4807 LANSING DR
4807 MUNSON ST	4807 MUNSON ST
4808 CASWELL AVE	4808 CASWELL AVE
4810 PLACID PL	4810 PLACID PL
4812 BELVEDERE ST UNIT 5	4812 BELVEDERE ST Unit 5
.5.2 522.2521.2 61 6111 6	.S.I SELVEDERE STORM O

4900 TORTUGA PL	4900 TORTUGA PL
4900 TORTUGA PLACE	4900 TORTUGA PL
4901 BRIGHTON RD	4901 BRIGHTON RD
4901 SANTA ANNA ST	4901 SANTA ANNA ST
4902 LOTT AVE	4902 LOTT AVE
4902 SHADY GLADE CT	4902 SHADY GLADE CT
4904 WEST MARKET DR	4904 WEST MARKET DR
4907 DELORES AVE	
	4907 DELORES AVE
4907 SHADY GLADE CT	4907 SHADY GLADE CT 4908 ENCHANTED LN
4908 ENCHANTED LN	ABS 789 SUR 57 WALLACE J P ACR .3110
4911 DUVAL STREET	
4914 AVENUE G	4914 AVENUE G
4925 BULL CREEK RD	4925 BULL CREEK RD
4th and Colorado Office	405 COLORADO ST
4th and Waller Mixed Use Development	1211 E 4TH ST
5001 LYNNWOOD ST	5001 LYNNWOOD ST
5002 GLADEVIEW DR	5002 GLADEVIEW DR
5002 SPRUCE LN	5002 SPRUCE LN
5003 EMERALD FOREST CIR	5003 EMERALD FOREST CIR
5003 HIGHLAND CT	5003 HIGHLAND CT
5003 LYNNDALE DR	5003 LYNNDALE DR
5003 WINDING TRL	5003 WINDING TRL
5005 EMERALD FOREST CIR	5005 EMERALD FOREST CIR
5006 GLADEVIEW DR	5006 GLADEVIEW DR
5006 N FRESCO DR	5006 N FRESCO DR
5007 LOTT AVE	5007 LOTT AVE
5008 AVENUE H	5008 AVENUE H
501 CATER DR	501 CATER DR
501 RAMBLE LN	501 RAMBLE LN
501 W 55TH ST	501 W 55TH ST
501 ZENNIA ST	501 ZENNIA ST
5010 BAKER ST	5010 BAKER ST
5010 ROWENA ST	5010 ROWENA AVE
5012 BAKER ST	5012 BAKER ST
5012 PLACID PL	5012 PLACID PL
5013 MARTIN AVE	5013 MARTIN AVE
5013 RED BLUFF RD	5013 RED BLUFF RD
5018 PLACID PL	5018 PLACID PL
502 GENARD ST	502 GENARD ST
502 THRASHER LN	502 THRASHER LN
502 TILLERY ST	502 TILLERY ST
503 EL PASO ST	503 EL PASO ST
503 KREBS LN	503 KREBS LN
503 SUNRISE CIR	503 SUNRISE CIR
503 SUNSET CIR	503 SUNSET CIR
504 LELAND ST	504 LELAND ST
505 BLACKSON AVE	505 BLACKSON AVE
505 NORMANDY ST	505 NORMANDY ST
505 SOUTH PARK DR	505 SOUTH PARK DR
505 THELMA DR	505 THELMA DR
506 E LIVE OAK ST	506 E LIVE OAK ST

507 LELAND ST	507 LELAND ST
507 SOUTH PARK DR	507 SOUTH PARK DR
508 CAPITOL DR	508 CAPITOL DR
508 GENARD ST	508 GENARD ST
509 E 46TH ST	509 E 46TH ST
509 E MARY ST	509 E MARY ST
509 EL PASO ST	509 EL PASO ST
509 KREBS LN	509 KREBS LN
509 VERMONT RD	509 VERMONT RD
510 DELMAR AVE	510 DELMAR AVE
510 KENNISTON DR	510 KENNISTON DR
510 SUNNY LN	510 SUNNY LN
5102 BEVERLY SKYLINE	5102 BEVERLY SKYLINE
5103 COPPERBEND BLVD	5103 COPPERBEND BLVD
5105 COFFERBLIND BLVD	5105 ROB SCOTT ST
5106 PROCK LN	5105 ROB SCOTT ST 5106 PROCK LN
5107 E Riverside Drive	
5107 E Riverside Drive 5107 Manor Road	2000 RIVERSIDE FARMS RD 5107 MANOR RD
5107 ROB SCOTT ST	***************************************
5107 ROB SCOTT ST 5109 GLISSMAN RD	5107 ROB SCOTT ST
	5109 GLISSMAN RD
5109 ROB SCOTT ST	5109 ROB SCOTT ST
5110 GLISSMAN RD	5110 GLISSMAN RD
5111 FAIRVIEW DR	5111 FAIRVIEW DR
5112 AVENUE G	5112 AVENUE G
514 ACADEMY DR	514 ACADEMY DR
515 TERRACE DR	515 TERRACE DR
517 E OLTORF STREET	517 E OLTORF ST
519 ACADEMY DR	519 ACADEMY DR
51st St. Mueller Blvd.	1414 E 51ST ST
5203 TORTUGA TRL	5203 TORTUGA TRL
5204 HUISACHE STREET Bldg 2	5204 HUISACHE ST Bldg 2
5204 RAMBLING RANGE	5204 RAMBLING RANGE
5204 STONE GATE DR	5204 STONE GATE DR
5205 MARTIN AVE	5205 MARTIN AVE
5206 ROGERS LN	5206 ROGERS LN
5208 EVANS AVE	5208 EVANS AVE
5208 ROGERS LN	5208 ROGERS LN
5209 Burnet Road Office	5209 BURNET RD
5210 WOODVIEW AVE	5210 WOODVIEW AVE
5211 EVANS AVE	5211 EVANS AVE
5211 ROB SCOTT ST	5211 ROB SCOTT ST
5213 EVANS AVE	5213 EVANS AVE
5222 MEADOW CREEK DR	5222 MEADOW CREEK DR
5300 HALWILL PL BLDG 2	5300 HALWILL PL Bldg 2
5301 DECKER LANE	5301 DECKER LN
5301 Southwest Parkway - Phase 2 Revision 1	5301 SOUTHWEST PKWY Bldg 2
5303 AVENUE G	5303 AVENUE G
5304 AVENUE H	5304 AVENUE H
5305 GROVER AVE	5305 GROVER AVE
5308 ROGERS LN	5308 ROGERS LN
5311 GROVER AVE	5311 GROVER AVE

5400 AVENUE G	5400 AVENUE G
5400 WOODVIEW AVE	5400 WOODVIEW AVE
5402 MC CANDLESS ST	5402 MC CANDLESS ST
5403 DUVAL ST	5403 DUVAL ST
5404 WOODVIEW AVE	5404 WOODVIEW AVE
5405 MONTVIEW ST	5405 MONTVIEW ST
5405 SHOALWOOD AVE	5405 SHOALWOOD AVE
5406 DOWNS DR	5406 DOWNS DR
5406 WATERBROOK DR	5406 WATERBROOK DR
5409 BENNETT AVE	5409 BENNETT AVE
5415 EVANS AVE	5415 EVANS AVE
5500 SHOALWOOD AVE	5500 SHOALWOOD AVE
5502 BLUERIDGE CT	5502 BLUERIDGE CT
5502 NORTHDALE DR	5502 NORTHDALE DR
5505 BLUE BIRD LN	5505 BLUE BIRD LN
5505 DUVAL ST	5505 DUVAL ST
5505 WOODROW AVE	5505 WOODROW AVE
5506 CAPRICE DR	5506 CAPRICE DR
5507 DUVAL ST	5507 DUVAL ST
5507 MANOR RD	5507 MANOR RD
5509 AVENUE F BLDG 2	5509 AVENUE F Bldg 2
5512 SHOALWOOD AVE	5512 SHOALWOOD AVE
5515 JIM HOGG AVE	5515 JIM HOGG AVE
5516 AVENUE H	5516 AVENUE H
5603 MANOR RD	5603 MANOR RD
5604 SAMUEL HUSTON AVE	5604 SAMUEL HUSTON AVE
5604 WILLIAM HOLLAND AVE BLDG 2	5604 WILLIAM HOLLAND AVE
5605 MANOR RD	LOT 6 MANOR HILL SEC 2
5605 SAMUEL HUSTON AVE	5605 SAMUEL HUSTON AVE
5606 SHOALWOOD AVE	5606 SHOALWOOD AVE
5612 CLAY AVE	5612 CLAY AVE
5700 East Riverside Apartments	5700 E RIVERSIDE DR
5700 LOUISE LN	5700 LOUISE LN
5701 TURA LN	5701 TURA LN
5702 LAKEMOORE DR	5702 LAKEMOORE DR
5703 SIERRA MADRE	5703 SIERRA MADRE
5703 TURA LN	5703 TURA LN
5705 ADAMS AVE	5705 ADAMS AVE
5705 COOLBROOK DR	5705 COOLBROOK DR
5705 TURA LN	5705 TURA LN
5709 TURA LN	5709 TURA LN
5711 TURA LN	5711 TURA LN
5715 WOODROW AVE	5715 WOODROW AVE
5805 MOJAVE DR	5805 MOJAVE DR
5810 FAIRLANE DR	5810 FAIRLANE DR
5811 MARILYN DR	5811 MARILYN DR
5900 Cameron Road	5900 CAMERON RD
5900 Cameron Road Demolition Plan	5900 CAMERON RD
5902 WOODVIEW AVE	5902 WOODVIEW AVE
5905 BULL CREEK RD	5905 BULL CREEK RD
5905 FAIRLANE DR	5905 FAIRLANE DR

5907 NANCY DR	5907 NANCY DR
5907 NASCO DR	5907 NASCO DR
5909 CARY DR	5909 CARY DR
5909 GROVER AVE	5909 GROVER AVE
5909 NASCO DR	5909 NASCO DR
5909 STANDING ROCK DR	5909 STANDING ROCK DR
5911 SHOAL CREEK BLVD	5911 SHOAL CREEK BLVD
5913 CARLEEN DR	5913 CARLEEN DR
5th and Brazos Hotel	501 BRAZOS ST
600 Guadalupe St.	600 GUADALUPE ST Unit 1
600 ORLAND BLVD	600 ORLAND BLVD
6000 Congress	6000 S CONGRESS AVE
6001 BULLARD DR	6001 BULLARD DR
6001 EUREKA DR	6001 EUREKA DR
6001 GROVER AVE	6001 GROVER AVE
6001 NASCO DR	6001 NASCO DR
6001 TRADE CENTER DR	6001 TRADE CENTER DR
6002 PONCA ST	6002 PONCA ST
6003 EUREKA DR BLDG 2	6003 EUREKA DR Bldg 2
6004 LAIRD DR	6004 LAIRD DR
	6005 BULL CREEK RD
6005 BULL CREEK RD 6005 GROVER AVE	6005 GROVER AVE
6006 SHOALWOOD AVE	6006 SHOALWOOD AVE
6007 CARY DR	6007 CARY DR
6007 GROVER AVE	6007 GROVER AVE
6008 FAIRWAY ST	6008 FAIRWAY ST
601 CARDINAL LANE	601 CARDINAL LN
6014 FAIRWAY ST	6014 FAIRWAY ST
6016 FAIRWAY ST	6016 FAIRWAY ST
6018 PONCA ST	6018 PONCA ST
602 HIGHLAND AVE	602 HIGHLAND AVE
6020 OLD FREDERICKSBURG RD	6020 OLD FREDERICKSBURG RD
603 E 47TH ST	603 E 47TH ST
603 KEMP ST	603 KEMP ST
604 E HIGHLAND MALL BOULEVARD	604 E HIGHLAND MALL BLVD
605 BRENTWOOD ST	605 BRENTWOOD ST
606 CLIFF DR	606 CLIFF DR
606 CLIFFORD DR	606 CLIFFORD DR
607 River Road	607 RIVER RD Bldg BD
607 RIVER ROAD	607 RIVER RD Bldg BD
608 BAYLOR ST	608 BAYLOR ST
608 BRENTWOOD ST	608 BRENTWOOD ST
608 CLIFFORD DR	608 CLIFFORD DR
608 HAMMACK DR	608 HAMMACK DR
608 W CRESTLAND DR	608 W CRESTLAND DR
609 CLIFFORD DR	609 CLIFFORD DR
609 River Road	609 RIVER RD Bldg BD
610 CLIFFORD DR	610 CLIFFORD DR
610 CLIFFORD DR BLDG 2	610 CLIFFORD DR Bldg 2
6100 PONCA ST	6100 PONCA ST
6102 PONCA ST	6102 PONCA ST

6104 BULL CREEK RD	6104 BULL CREEK RD
6104 PONCA ST	6104 PONCA ST
6105 RICHARDSON LN	6105 RICHARDSON LN
6106 NASCO DR	6106 NASCO DR
6107 PALM CIR	6107 PALM CIR
6108 CLUB TER	6108 CLUB TER
611 IRMA DR	611 IRMA DR
611 LONG BOW LN	611 LONG BOW LN
611 W CROSLIN ST BLDG C	611 W CROSLIN ST Bldg C
6113 CADDIE ST	6113 CADDIE ST
6115 JANEY DR	6115 JANEY DR
6116 FRIENDSWOOD DR	6116 FRIENDSWOOD DR
6116 FRIENDSWOOD DR BLDG 1	6116 FRIENDSWOOD DR Bldg 1
613 WEST LYNN ST	613 WEST LYNN ST
613 WSJ	613 W ST JOHNS AVE
618 MONTOPOLIS DR	618 MONTOPOLIS DR
619 W CRESTLAND DR	619 W CRESTLAND DR
620 MONTOPOLIS DR	620 MONTOPOLIS DR
620 Retail Center	9215 W PARMER LN
620 Volvo Dealership (W/R SPC-2018-0307C)	10600 N FM 620 RD
6200 FRIENDSWOOD DR	6200 FRIENDSWOOD DR
6202 CARY DR	6202 CARY DR
6202 PALM CIR	6202 PALM CIR
6203 LANGHAM ST	6203 LANGHAM ST
6203 LOST CREEK CIR	6203 LOST CREEK CIR
6205 CADDIE ST BLDG 1	6205 CADDIE ST Bldg 1
6206 CLOVIS ST	6206 CLOVIS ST
6206 FELIX AVE	6206 FELIX AVE
621 N PLEASANT VALLEY ROAD	621 N PLEASANT VALLEY RD
6210 CLOVIS ST	6210 CLOVIS ST
6212 FRIENDSWOOD DR	6212 FRIENDSWOOD DR
6214 HOGAN AVE BLDG 2	6214 HOGAN AVE
6215 HOGAN AVE	6215 HOGAN AVE
6216 HOGAN AVE	6216 HOGAN AVE
6217 CLOVIS ST	6217 CLOVIS ST
629 AMESBURY LN	629 AMESBURY LN
6300 SENDERO HILLS PKWY *PRODUCTION BUILDER*	6300 SENDERO HILLS PKWY
6301 WILD ST	6301 WILD ST
6301-6319 E STASSNEY LANE	6301-6319 E STASSNEY LN
6304 MANOR RD	6304 MANOR RD
6305 NASCO DR	6305 NASCO DR
6306 SANTOS ST	6306 SANTOS ST
631 TILLERY ST	631 TILLERY ST
6310 WAYNESBURG CV	6310 WAYNESBURG CV
6317 DEL MONTE RD	LOT 8 CAMPBELL MORRIS
6320 E STASSNEY LANE	6320 E STASSNEY LN
6400 LAIRD DR	6400 LAIRD DR
6400 Riverside Mixed Use	6400 E RIVERSIDE DR
6401 NASCO DR	6401 NASCO DR
6401 TREADWELL BLVD	6401 TREADWELL BLVD
6401 VIOITHA DR	6401 VIOITHA DR

6403 NASCO DR	6403 NASCO DR
6404 LINDA LN	6404 LINDA LN
6404 WILBUR DR	6404 WILBUR DR
6405 BRIDGEWATER DR	6405 BRIDGEWATER DR
6405 GREENSBORO DR	6405 GREENSBORO DR
6420 Bee Caves Road	6420 FM 2244 RD
6500 LOST CV	6500 LOST CV
6501 BERKMAN DR	6501 BERKMAN DR
6502 MARBLEWOOD DR	6502 MARBLEWOOD DR
6507 E RIVERSIDE DRIVE (W/R SP-2018-0361C)	6507 E RIVERSIDE DR
6507 GOODNIGHT LN	6507 GOODNIGHT LN
6509 SANTOS ST	6509 SANTOS ST
6600 HERGOTZ LN	6600 HERGOTZ LN
6601 GROVER AVE	6601 GROVER AVE
6605 LAUREL WOOD DR	6605 LAUREL WOOD DR
6611 HERGOTZ LN	6611 HERGOTZ LN
6612 MIRA LOMA LN	6612 MIRA LOMA LN
6700 BRIDGE HILL CV	6700 BRIDGE HILL CV
6705 Pixie Cove	6705 PIXIE CV
6705 PIXIE CV	6705 PIXIE CV
6706 HARDY DR	6706 HARDY DR
6710 MIRA LOMA LN	6710 MIRA LOMA LN
6710 VINE ST	6710 VINE ST
6711 PORTER ST	6711 PORTER ST
6712 BEAUFORD DR	6712 BEAUFORD DR
6712 MIRA LOMA LN	6712 MIRA LOMA LN
6715 JESTER BLVD	6715 JESTER BLVD
6718 MIRA LOMA LN	6718 MIRA LOMA LN
6800 BURLESON ROAD	6800 BURLESON RD
6800 JESTER BLVD	6800 JESTER BLVD
6805 MESA DR	6805 MESA DR
6807 LA SALLE DR	6807 LA SALLE DR
6807 SUENA DR	6807 SUENA DR
6810 OASIS PASS	6810 OASIS PASS
6813 SUENA DR	6813 SUENA DR
6819 SUENA DR	6819 SUENA DR
6821 WOLFCREEK PASS	6821 WOLFCREEK PASS
6830 S PLEASANT VALLEY RD	6830 S PLEASANT VALLEY RD Bldg 2
6901 CARVER AVE	6901 CARVER AVE
6902 GLEN RIDGE DR	6902 GLEN RIDGE DR
6903 CARVER AVE	6903 CARVER AVE
6904 NORTHEAST DR	6904 NORTHEAST DR
6907 PEPPERVINE CV	6907 PEPPERVINE CV
6917 BETHUNE AVE	6917 BETHUNE AVE
6917 CAT CREEK RUN	6917 CAT CREEK RUN
6919 BETHUNE AVE	6919 BETHUNE AVE
7-ELEVEN #1042032 (W/R SP-2018-0278C)	2020 E 7TH ST
700 Denson Multi Family Site Development Plan	700 DENSON DR
700 E 46TH ST	700 BENSON BIX 700 E 46TH ST
700 East 11th Sreet Multi-Family	700 E 11TH ST
700 River St Utility Relocation	700-2 1111131 700-715 RIVER ST
100 Miver of Guilty Melocation	700-7101XIVLIX 01

7001 Burnet Mixed Use (W/R SP-2018-0259C)	7001 BURNET RD
7004 BENNETT AVE	7004 BENNETT AVE
7005 MEADOR AVE	7005 MEADOR AVE
7006 BENNETT AVE	7006 BENNETT AVE
7006 MEADOR AVE	7006 MEADOR AVE
7006 PROVIDENCE AVE	7006 PROVIDENCE AVE
7007 LANGSTON DR	7007 LANGSTON DR
701 E 5TH STREET	701 E 5TH ST
7010 NORTHLEDGE DR	7010 NORTHLEDGE DR
7011 BETHUNE AVE	7011 BETHUNE AVE
7012 BURNELL DR	7012 BURNELL DR
702 HUERTA ST	702 HUERTA ST
702 KINNEY AVE	702 KINNEY AVE
702 WICKFORD CIR	702 WICKFORD CIR
703 FLETCHER ST	703 FLETCHER ST
703 W ELIZABETH ST	703 W ELIZABETH ST
704 E 49TH ST	704 E 49TH ST Unit 2
704 PHILCO DR	704 PHILCO DR
704 W ELIZABETH ST	704 W ELIZABETH ST
704 W JOHANNA ST	704 W JOHANNA ST
705 FLETCHER ST	705 FLETCHER ST
705 KINNEY AVE BLDG 3	705 KINNEY AVE Bldg 3
706 VALDEZ ST	706 VALDEZ ST
707 VALDEZ ST	707 VALDEZ ST
7071 COMANCHE TRL	7071 COMANCHE TRL
708 PHILCO DR	707 POSIMINATIE THE
710 VALDEZ ST	710 VALDEZ ST
7100 BLESSING AVE	7100 BLESSING AVE
7102 PROVIDENCE AVE	7102 PROVIDENCE AVE
7103 CARVER AVE	7103 CARVER AVE
7104 SPURLOCK DR	7104 SPURLOCK DR
712 CULP ST	712 CULP ST
712 DULWICH ST	712 DULWICH ST
712 VARGAS RD	712 VARGAS RD
714 ETHEL ST	714 ETHEL ST
714 W LIVE OAK ST	714 W LIVE OAK ST
715 E 43RD ST	715 E 43RD ST
7150 VALBURN DR	7150 VALBURN DR
7200 LOWERY XING *PRODUCTION BUILDER*	7200 LOWERY XING
7202 LOWERY XING *PRODUCTION BUILDER*	7202 LOWERY XING
7204 BENNETT AVE	7204 BENNETT AVE
7205 E Ben White Apartments	7205 E BEN WHITE BLVD SVRD EB
7206 LAMPLIGHT LN	7205 E BEN WHITE BLVD SVRD EB
720 CAMPLIGHT LIN 721 Congress	7206 LAWIPLIGHT LIN 721 CONGRESS AVE
721 Congress 7210 MARCELL ST	721 CONGRESS AVE 7210 MARCELL ST
73 Rainey Street	72 TO MARGELL ST
7300 Dee Gabriel Collins Road Spoils Disposal Project	7300 DEE GABRIEL COLLINS RD
7303 Coldwater Mountain Court	
7303 Coldwater Mountain Court 7305 CHIMNEY CORNERS	7303 COLDWATER MOUNTAIN CT
	7305 CHIMNEY CORNERS
7306 CARVER AVE	7306 CARVER AVE
7309 ANNETTE CV *PRODUCTION BUILDER*	7309 ANNETTE CV

7309 PROVIDENCE AVE	7309 PROVIDENCE AVE
739 CHERICO ST	739 CHERICO ST
7405 SKYFLOWER CV	7405 SKYFLOWER CV
7407 BETHUNE AVENUE Bldg 2	7407 BETHUNE AVE Bldg 2
741 CHERICO ST	741 CHERICO ST
745 GUNTER ST	745 GUNTER ST
7450 SPICEWOOD SPRINGS RD	7450 SPICEWOOD SPRINGS RD
7500 ST CECELIA ST	7500 ST CECELIA ST
7502 ST LOUIS ST	7502 ST LOUIS ST
7502 WEST RIM DR	7502 WEST RIM DR
7503 ST LOUIS ST	7503 ST LOUIS ST
7504 HARDY DR	7504 HARDY DR
7504 ST CECELIA ST	7504 ST CECELIA ST
7505 GROVER AVE Bldg 2	7505 GROVER AVE Bldg 2
7505 WYNNE LN BLDG 1	7505 WYNNE LN Bldg 1
7505 WYNNE LN BLDG 3	7505 WYNNE LN Bldg 3
7507 BETHUNE AVE	7507 BETHUNE AVE
7507 WYNNE LN	7507 WYNNE LN
7508 DAUGHERTY ST	7508 DAUGHERTY ST
7509 BETHUNE AVE	7509 BETHUNE AVE
7514 ST PHILLIP ST	7514 ST PHILLIP ST
7516 PROVIDENCE AVE	7516 PROVIDENCE AVE
7525 DELAFIELD LN	7525 DELAFIELD LN
760 AIRPORT BOULEVARD	760 AIRPORT BLVD
7602 NORTHCREST BLVD	7602 NORTHCREST BLVD
7603 CRESTON LN	7603 CRESTON LN
7605 WYNNE LN	7605 WYNNE LN
7607 CRESTON LN	7607 CRESTON LN
7609 GAULT ST	7609 GAULT ST
7610 PROVIDENCE AVE	7610 PROVIDENCE AVE
7613 PROVIDENCE AVE	7613 PROVIDENCE AVE
7616 PROVIDENCE AVE	7616 PROVIDENCE AVE
7700 RUTGERS AVE	7700 RUTGERS AVE
7705 RUSTLING RD	7705 RUSTLING RD
7706 WATSON ST BLDG 1	7706 WATSON ST Bldg 1
7706 WATSON ST BLDG 3	7706 WATSON ST Bldg 3
7708 Burleson Office/ Warehouse (W/R SP-2017-0341C)	7708 BURLESON RD
7731 MENCHACA ROAD	7731 MENCHACA RD
7801 NORTHWEST DRIVE Bldg 2	7801 NORTHWEST DR Bldg 2
7803 TISDALE DR	7803 TISDALE DR
7805 LAZY RIVER CV	7805 LAZY RIVER CV
7809 MULLEN DR	7809 MULLEN DR
7809 WOODROW AVE	7809 WOODROW AVE
7810 HARDY DR	7810 HARDY DR
7811 LAZY LN	7811 LAZY LN
7813 HARDY DR	7813 HARDY DR
7814 Burleson Road	7814 BURLESON RD
7901 LINDA MICHELLE LN *PRODUCTION BUILDER*	7901 LINDA MICHELLE LN
7905 TIFFANY DRIVE Bldg 2	7905 TIFFANY DR Bldg 2
8" Offsite Wastewater Main	6610-1/2 E BEN WHITE BLVD SVRD WB
800 MAUDE ST	800 MAUDE ST

8005 TISDALE DR	8005 TISDALE DR
8006 GAULT ST	8006 GAULT ST
8007 Burnet Demolition	8007 BURNET RD
8008 LONG CANYON DR	8008 LONG CANYON DR
801 Cuernavaca Site Plan	801 N CUERNAVACA DR
801 GARNER AVE	801 GARNER AVE
8012 TISDALE DR	8012 TISDALE DR
8015 LAZY LN	8015 LAZY LN
8019 LAZY LN BLDG 2	1341 WOOTEN DR
802 PHILCO DR	802 PHILCO DR
802 W ELIZABETH ST	802 W ELIZABETH ST
803 PRESSLER ST	803 PRESSLER ST
803 W JAMES ST	803 W JAMES ST
807 MARIPOSA DR	807 MARIPOSA DR
809 COLUMBUS ST	809 COLUMBUS ST
809 MARIPOSA DR	809 MARIPOSA DR
809 ROBERT E LEE RD	809 AZIE MORTON RD
809 SAN MARCOS ST	809 SAN MARCOS ST
810 CARDIFF DR	810 CARDIFF DR
810 LYDIA ST *SMART Housing*	810 LYDIA ST
8100 Cameron Parking Improvements	8100 CAMERON RD
811 CARDIFF DR	811 CARDIFF DR
811 E 16TH ST	811 E 16TH ST
811 MARIPOSA DR	811 MARIPOSA DR
811 W MARY ST	811 W MARY ST
8116 BIG VIEW DR	8116 BIG VIEW DR
8116 Big View Dr.	8116 BIG VIEW DR Bldg BD
812 W MARY ST	812 W MARY ST
8124 Big View	8124 BIG VIEW DR
814 E 45TH ST	814 E 45TH ST
814 ORLAND BLVD	814 ORLAND BLVD
814 STARK ST	814 STARK ST
815 CARDIFF DR	815 CARDIFF DR
816 ORLAND BLVD	816 ORLAND BLVD
816 W ELIZABETH ST	816 W ELIZABETH ST
8203 KROMER ST	8203 KROMER ST
8207 TWO COVES DR	8207 TWO COVES DR
8208 LONGVIEW RD	8208 LONGVIEW RD
8210 N IH 35 SERVICE ROAD SB	8210 N IH 35 SVRD SB
8216 BURLESON RD	8216 BURLESON RD
825 CYPRESS GROVE DR	825 CYPRESS GROVE DR
827 W 12TH STREET	827 W 12TH ST
8300 BRIARWOOD LN	8300 BRIARWOOD LN
8300 HATHAWAY DR	8300 HATHAWAY DR
8300 LONGVIEW RD	8300 LONGVIEW RD
8302 KROMER ST	8302 KROMER ST
8302 LONGVIEW RD	8302 LONGVIEW RD
8304 COCHRANE CV	8304 COCHRANE CV
8304 LONGVIEW RD	8304 LONGVIEW RD
8313 BOWLING GREEN DR	8313 BOWLING GREEN DR
8318 Burleson, Future Expansion (Convenience Store)	4718-1/2 S US 183 HWY SB
The state of the s	

8410 Anderson Mill	8410 ANDERSON MILL RD
8501 ROCKWOOD LN	8501 ROCKWOOD LN
8505 CUESTA CT	8505 CUESTA CT
8512 APPALACHIAN DR	8512 APPALACHIAN DR
8513 BOWLING GREEN DRIVE Bldg 2	8513 BOWLING GREEN DR Bldg 2
8513 BOWLING GREEN DRIVE Bldg 4	8513 BOWLING GREEN DR Bldg 4
8604 CROSS PARK DRIVE	8604 CROSS PARK DR
8604 HATHAWAY DR	8604 HATHAWAY DR
8610 HATHAWAY DR	8610 HATHAWAY DR
8612 CHRYSLER BND	8612 CHRYSLER BND
8707 GLENLAKE DR	8707 GLENLAKE DR
8708 LYNDON LN	8708 LYNDON LN
8818 #1 Big View Drive	8818 BIG VIEW DR
8th and Lydia Condominiums	1114 E 8TH ST
8th Street Boutique Office Building	809 E 8TH ST
90 MONTOPOLIS DR	90 MONTOPOLIS DR
900 GARNER AVE	900 GARNER AVE
900 GUNTER ST	900 GUNTER ST
901 JOSEPHINE ST	901 JOSEPHINE ST
901 TERRELL HILL DR	901 TERRELL HILL DR
902 KINNEY AVE	902 KINNEY AVE
902 REDD ST	902 REDD ST
903 BLUEBONNET LN	903 BLUEBONNET LN
903 BRENTWOOD ST	903 BRENTWOOD ST
903 PLATEAU CIR	903 PLATEAU CIR
904 CHRISTOPHER ST	904 CHRISTOPHER ST
904 LINDEN ST	904 LINDEN ST
904 W 18TH ST	904 W 18TH ST
905 PLATEAU CIR	905 PLATEAU CIR
906 E 53RD HALF ST	906 E 53RD HALF ST
906 GUNTER ST	906 E SSRU HALF ST
906 MAUFRAIS ST	906 MAUFRAIS ST
907 E 44TH ST	907 E 44TH ST
907 KAREN AVE	907 KAREN AVE
907 REDD ST	907 REDD ST
907 S CONGRESS AVE	ABS 8 SUR 20 DECKER I 100 X 200
907 W ANNIE ST	907 W ANNIE ST
908 CHOTE AVE	908 CHOTE AVE
908 COLUMBUS ST	908 COLUMBUS ST
908 RETAMA ST	908 RETAMA ST
909 CAPITOL CT	909 CAPITOL CT
909 PAYNE AVE	909 PAYNE AVE
91 Acre Fitzpatrick Tract (W/R SP-03-0383D(R1))	100 EDWIN LN
91 ACRE FITZPATRICK TRACT / 300 EDWIN LN	100 EDWIN LN
91 Red River (The Quincy)	91 RED RIVER ST
910 RETAMA ST	910 RETAMA ST
910 VASQUEZ ST BLDG 2	910 VASQUEZ ST Bldg 2
910 W ELIZABETH ST	910 W ELIZABETH ST
910 W JOHANNA ST	910 W JOHANNA ST
911 DANIEL DR	911 DANIEL DR
911 GENE JOHNSON ST	911 GENE JOHNSON ST

911 LINDEN ST	911 LINDEN ST
911 TILLERY ST	911 TILLERY ST
911 Tillery Subdivision	911 TILLERY ST
9113 GEORGIAN DR	9113 GEORGIAN DR
912 FIESTA ST	912 FIESTA ST Bldg 2
912 JEWELL ST	912 JEWELL ST
912 RETAMA ST	912 RETAMA ST
913 TILLERY ST	913 TILLERY ST
913 VALDEZ ST	913 VALDEZ ST
913 W JAMES ST	913 W JAMES ST
915 TILLERY ST	915 TILLERY ST
915 W 24TH STREET	915 W 24TH ST
915 W GIBSON ST	915 W GIBSON ST
916 BOULDIN AVE	916 BOULDIN AVE
	916 CONGRESS AVE
916 Congress (office)	
917 POST OAK ST	917 POST OAK ST
918 E 52ND ST	918 E 52ND ST
920 CALLE LIMON	920 CALLE LIMON
920 CYPRESS GROVE DR	920 CYPRESS GROVE DR
921 TILLERY ST	921 TILLERY ST
921 WALTER ST	921 WALTER ST
924 Cypress Grove	924 CYPRESS GROVE DR Bldg BD
924 E 53RD HALF ST	924 E 53RD HALF ST
924 E. 7th St. Development	924 E 7TH ST
929 E 55TH ST	929 E 55TH ST
933 E 50TH ST	933 E 50TH ST
935 E 50TH ST	935 E 50TH ST
936 SPRINGDALE RD	936 SPRINGDALE RD
9402 FREIGHT LANE	9402 FREIGHT LN
9503 RESEARCH BLVD	9503 RESEARCH BLVD NB
9604 BAYSHORE BEND UNIT 54 *VOLUME BUILDER-CONDO*	9604 BAYSHORE BND
9618 OLD LAMPASAS TRL	9618 OLD LAMPASAS TRL
9805 PATRICE DR	9805 PATRICE DR
9909 FM 969 ROAD	9909 FM 969 RD
A-BIA New Airport Access Road (FM973/Cantonment)	E SH 71 WB
A.D. BOLM ESTATE 31 ACRE TRACT / 9502 HERGOTZ LN	9502 HERGOTZ LN
A.D. BOLM ESTATE 325 ACRE TRACT	9100 RAMIREZ LN
AA Dave	13800 IDA RIDGE DR
AAA Storage Bradshaw	10122 BRADSHAW RD
AAA Storage Circle Drive	10505 CIRCLE DR
AAA Storage FM 1626	2101 W FM 1626 RD
ABIA North Plaza	10137-1/2 HOTEL DR
ABIA Detention Ponds Restoration Project (W/R 2017-066884)	9608-1/2 C E KELLEY DR
ABIA Information Technology Building Expansion	3011 EMPLOYEE AVE Unit A
ABIA North Plaza	10137-1/2 HOTEL DR
ABIA Terminal / Apron Expansion - Pkg 4 Remote Deicing Facility	5117-1/2 EMMA BROWNING AVE
Aboretum VMU	10400 RESEARCH BLVD SVRD SB
ACC 1212 Rio Grande	1212 RIO GRANDE ST
ACE Hardwood (withdraw and resubmittal of SP-2014-0282D)	9417 CIRCLE DR
ADA Sidewalk Rehab - Grp 2 IDIQ Red River from 381/2 to 45th/41st from Red River to IH	4900-4917 RED RIVER ST
35 SB Frontage	0.000 0.000 0.000 0.000
ADA Sidewalk Rehabilitation - Group 2 IDIQ - West End Area Sidewalks	2500-2510 W 12TH ST

ADA Sidewalk, Ramp, and Bikeway Improvements: Group 25 Burnet Middle School	2200-2215 SHAMROCK AVE
ADA Sidewalk, Ramp, and Bikeway Improvements: Group 25 Pillow Elementary School	3000-3005 CROSSCREEK DR
Addison Section 3	S US 183 HWY
Addison Section 4	8226-1/2 DEE GABRIEL COLLINS RD
Addison Section 5 (Construction Plans)	8400 DEE GABRIEL COLLINS RD
AEU-301 W 20th St Duct Bank	300-317 W 20TH ST
AEU-ABIA Cargo Avenue Distribution Circuit Relocation	9621 CARGO AVE
AEU-CKT969 overhead transmission line Reroute	5906-6117 MC CARTY LN
AEU-CKT975 Transmission Line pole foundations	1900-2029 E HOWARD LN
AEW-6th Street Chilled Water Distribution Extension	600-617 SAN ANTONIO ST
Affinity at Tech Ridge	1601 SCOTTSDALE LN
Agave East Apartments	7508 ROSS RD
AIM Burnet Road Corridor-Koenig Lane Intersection To White Horse Trail	5902-1/2 BURNET RD
AIM Burnet Road Shared Use Path (at Twin Oaks Drive)	6546 BURNET RD
AIM South Lamar C1 Riverside Dr to Barton Springs Road	204-1/2 S LAMAR BLVD SB
AIM: Airport Blvd - N. Lamar Blvd to 55th St	5500-1/2 AIRPORT BLVD
Aim: Burnet Rd C1 (1B) Improvements- Bicycle and Pedestrian Imps. (Lamar Middle	5900-6113 BURNET RD
School)	
AIM: E. Riverside Drive C1 - Montopolis Dr to SH 71 Roadway Improvements	0-6222 E RIVERSIDE DR
AIM: Guad-C4.007 Guadalupe St - North of E MLK to 29th St	2600-2607 GUADALUPE ST
AIM: Guadalupe St. Corridor Improvements 18th to MLK - Contraflow	300-317 W 18TH ST
Aim: Slaughter Lane Improvement Projects-Brodie Ln to Manchaca Rd.(C3)	3415 W SLAUGHTER LN
Aim: Slaughter Lane Improvement Projects-Manchaca Rd to Cullen	2007-1/2 W SLAUGHTER LN
AIM: William Cannon Drive - Onion Creek Bridge to Running Water (C4 IDIQ)	
Airport Center	212 W HIGHLAND MALL BLVD
Airport Storage	2009 AIRPORT BLVD
AISD - 51st Street (W/R SP-2018-0089C)	5317 E 51ST ST
AISD - Loyola Construction Plans	5301 LOYOLA LN
AISD Ann Richards School for Young Women Leaders	2309 PANTHER TRL
AISD Bowie High School Phase 1 Modernization	4103 W SLAUGHTER LN
AISD Hill Elementary School	8601 TALLWOOD DR
AISD Lamar Middle School	6201 WYNONA AVE
AISD Murchison Middle School	3700 NORTH HILLS DR
AISD New School SW Elementary School	12801 ESCARPMENT BLVD
AISD- BARANOFF ELEMENTARY	12009 BUCKINGHAM GATE RD
Alexan Springdale	5521 SPRINGDALE RD
All Saints Presbyterian Church	7808 RIALTO BLVD
All Stor Westlake	9021 FM 2244 RD
Allen Road Pump Station 1303 ALLEN RD	1303 ALLEN RD
Allen Terrace Subdivision(W/R C8-2016-0216.1B)	1401 ALLEN RD
Aloft Hotel	4108 S IH 35 SVRD SB
Alpine Road Condos	410 W ALPINE RD
Alta Blue Goose	8110 BLUE GOOSE RD
Amarra Multifamily	5321 BARTON CREEK BLVD
AMLI Mueller III North	1911 PHILOMENA ST
AMLI Mueller III South	4524 MATTIE ST
MLI Mueller IV	2300 ALDRICH ST
AMLI South Shore. Ph II	1620 E RIVERSIDE DR
APAC Texas-Buck	4220 BUCK LN
	12100 FM 1826 RD
Appaloosa Run Storage Facility (W/R SP-2018-0048D)  Apple Dodge - 5210 S IH 35 SVRD SB	5210 S IH 35 SVRD SB
·· · · · · · · · · · · · · · · · · · ·	
Applied Materials Logistics Service Center	9614 E US 290 HWY SVRD WB

Arbor Park	6306 MC NEIL DR
Ariza Easton Park	8001 E WILLIAM CANNON DR
Artisan Cove Live-Work South	2119 FRATE BARKER RD
Ashram	707 W 14TH ST
ATD-Manor Rd Cherrywood Rd Chestnut Ave intersection improvement	2300-2315 MANOR RD
ATD-N IH35 E Rundberg Ln Intersection Improvements	711-715 E RUNDBERG LN
Athena Manufacturing Parking Expansion	15900 BRATTON LN
Audi North Austin	13045 N US 183 HWY SVRD NB
Audi South Austin	4738 S IH 35 SVRD SB
Audi South Austin Car Wash	4738 S IH 35 SVRD SB Bldg 2
Aura 183A	13100 AVERY RANCH BLVD
Aura Riverside	6107 E RIVERSIDE DR
Auro	FM 1325 RD
Auro MF	16400 FM 1325 RD
Austin 4th & Comal	400 COMAL ST
Austin Bergstrom International Airport (AUS) Fuel Facility Storage Upgrades	2901 S US 183 HWY NB
Austin Colony Section 12 Construction Plans	HUNTERS BEND RD
Austin Community College (ACC)-Highland Campus Parking Garage & Chiller Plant	6018 WILHELMINA DELCO DR
Austin Distillery	5333 FLEMING CT
Austin Energy District Cooling Plant #3	812-1/2 W 2ND ST
Austin ENT South Clinic	6503 MENCHACA RD
Austin Executive Airport Hangar Development	6400 AVIATION DR
Austin Hindu 9801 DECKER LAKE RD	9801 DECKER LAKE RD
Austin Hindu Temple SER-4234	9801 DECKER LAKE RD
Austin Manor Apartments	6625 E PARMER LN
Austin Montessori - CUP	4910 SUNSET TRL
AUSTIN RECLAIMED MATERIALS 15 ACRE TRACT / 8700 HERGOTZ LN	8700 HERGOTZ LN
AUSTIN RECLAIMED MATERIALS 200 ACRE TRACT	8700 RAMIREZ LN
AUSTIN RECLAIMED MATERIALS 30 ACRE TRACT / 9169 RAMIREZ LN	9169 RAMIREZ LN
AUSTIN RECLAIMED MATERIALS 31 Acre Tract	8908 RAMIREZ LN
AUSTIN RECLAIMED MATERIALS 41 ACRE TRACT / 8811 HERGOTZ LN	8811 HERGOTZ LN
Austin Ridge Bible Church	FM 2244 RD
Austin Rodeo Wastewater Improvements	9100-1/2 DECKER LAKE RD
Austin South Lamar Apartments	1515 S LAMAR BLVD
Austin State Hospital Waterline	4110-1/2 GUADALUPE ST
Austin Waldorf School 8702 SOUTH VIEW RD	8702 SOUTH VIEW RD
Austin's Colony Sec 10A	HUNTERS BEND RD
Austin's Colony Sec 11 Construction Plans	HUNTERS BEND RD
Austin's Colony Section 13; Non-Concurrent Subdivision Construction Plans	HUNTERS BEND RD
Austin's Colony Section 9 Construction Plans	HUNTERS BEND RD
Austonia East	4105 DOCTOR SCOTT DR
Autocraft Bodywerks	5411 WASSON RD
Ava's Subdivision	4113 VALLEY VIEW RD
Avana Phase 2, Section 2 Construction Plans	12131-1/2 ESCARPMENT BLVD
Avena Tower	2515 SAN GABRIEL ST
Avery Lakeline - Offsite Forcemain and Lift Station	9019 NORTH LAKE CREEK PKWY
Avery Lakeline Construction Plans	14121 N US 183 HWY
Avery Oaks Apartments	13113-1/2 AVERY RANCH BLVD
Avery Oaks Apartments Phase 2	9225 NORTH LAKE CREEK PKWY
Avia @ 26th	1010 W 26TH ST
Avid Hotel (W/R SP-2017-0079C)	13830 N FM 620 RD SB

AWU - East Allandale White Rock Neighborhood Water and WWSystem Upgrades- UCC-180419-02-04	2400-2425 TWIN OAKS DR
AWU-BEVERLY ROAD Water & Wastewater Rehab	3300-3321 BEVERLY RD
AWU-Brentwood W WW Pipeline Renewal Arcadia Ave	1700-1709 ALCOVE CT
AWU-Bryker Dr W WW Replacement-UCC-180412-04-06	1707-1720 W 34TH ST
AWU-Carson Creek Basin Wastewater Line Improvements - UCC-170420-06-02	1100-1125 FRONTIER VALLEY DR
AWU-Fort Upper Basin Water and Wastewater Pipeline Renewal-UCC-200130-06-04	2900-2911 ROGGE LN
AWU-Glenlake Pump Station Decommissioning -UCC-161103-06-02	4100-4101 NARROW RIDGE DR
AWU-Harmon Ave W/WW Upgrades	5100-5115 HARMON AVE
AWU-Highland Park Ph2 W WW Improvements-UCC-181004-01-04	4400-4609 BALCONES DR
AWU-Hyde Park W and WW Pipeline Renewal Phase 1	4500-4535 AVENUE D
AWU-Morrow & Gault Water & Wastewater Rehab UCC-160721-04-02	1300-1301 WOOTEN DR
AWU-North Rosedale Water & Wastewater Pipeline Replacement-UCC-190725-07-02	5700-5814 NASCO DR
AWU-North Tarrytown Water & Wastewater Pipeline Renewal- UCC-191010-06-03	2505-2508 GALEWOOD PL
AWU-Piland Triangle Interconnect- UCC-180913-03-03	12900-13203 PILAND TRIANGLE
AWU-Sludge Transfer & Reclaim Water Project	1016-1805 FALLWELL LN
AWU-Southland Oaks and Hills of Bear Creek LS	2600-2651 FRATE BARKER RD
AWU-Southwest Allandale Neighborhood Water and Wastewater System Renewal	2700-2721 HANCOCK DR
AWU-Springdale 290 Water Improvements-UCC-130207-01-03	10696-10705 SPRINGDALE RD
AWU-Ullrich Water Treatment Plant Lime Feed Loop - UCC-181115-10-01	1000 FOREST VIEW DR
AWU-University Ave Aly W WW Pipeline Improvements a/k/a Medical Arts Square	2906-2921 BEANNA ST
AWU-W 9th St W WW Replacement Project	901-916 WEST LYNN ST
AWU-Wastewater Collection System Replacement Group B - Location 19 UCC-160128-04-	12050-12063 BARRINGTON WAY
04	12000 12000 B. H. H. H. H. C. T. C. T. W. H.
AWU-Zilker W & WW Renewal Treadwell St Area utility improvements UCC-180830-11-04	900-1016 LUND ST
B-S CARTAGE DBA JV ENVIRONMENTAL SERVICES	S FM 973 RD
BAKER SUBDIVISION (SMART HOUSING)	5007 BAKER ST
Ballantyne Section 1 Subdivision	15001 STRATHAVEN PASS
Ballantyne Section 2 Construction Plans	15001 STRATHAVEN PASS
Barbee Parking Lot	9701-1/2 RESERVOIR CT
Bartlett Cocke Office Building	3330 CASEYBRIDGE CT
Barton Creek Village Phase 2	2800 BARTON CREEK BLVD
Bear Creek Crossing Phase 2 (Construction Plans)	12300 TWIN CREEK DR
Bee Cave Office (W/R SP-2018-0170D)	9775 FM 2244 RD
Bella Fortuna Phase 1 Subdivision Construction Plans	BRADSHAW RD
Bella Fortuna Phase 2 Construction Plans	BRADSHAW RD
BELLINGHAM MEADOWS PH II SECTION III	FARMHAVEN RD
Bellingham Meadows Phase II Section 1	7001 BOYCE LN
Bellingham Meadows Section 3	FARMHAVEN RD
Belmont Apartments	9020 BROWN LN
	9205-1/2 CAMERON RD
Ben White Parking Lot Expansion	1405-1/2 W BEN WHITE BLVD SVRD EB
Ben White Self Storage	7110 E BEN WHITE BLVD SVRD WB Bldg C
Bennett Tract Multifamily	7301 S IH 35 SVRD NB
Bergstrom Storage	530 BASTROP HWY SB
Berkman Tower View (W/R SP-2017-0364C.SH)	3900 BERKMAN DR
Berkman Tower View Subdivision Construction (W/R C8-04-0043.09.1B.SH)	3900 BERKMAN DR
BioLife Plasma Services Addition	14415 OWEN TECH BLVD
Blacks Memorial Baptist Church (WD&Resub of SP-2013-0025D)	5116 N FM 973 RD
Blake Manor Retail Center	17411 BLAKE MANOR RD
Blazier Relief School	8801 VERTEX BLVD
Block 185	601 W 2ND ST

Block 36	710 E 3RD ST
Block 71	200 W 6TH ST
Blocker Lane Expansion (W/R SP-2018-0430D)	9032-1/2 BLOCKER LN
Blue Bluff Road	10301-1/2 BLUE BLUFF RD
Blue Dawn Trail - Multi Family Residence	6820 BLUE DAWN TRL
Blue Marlin Ranch	1401 PHILLIPS CT
Blue Unlimited Investment, LLC	15601 SCARLET ST
Bluebonnet Townehomes	2505 BLUEBONNET LN
Bluff Springs Substation (W/R SP-2019-0012D)	1200-1/2 E SLAUGHTER LN
BOA - Oaks at Slaughter	8616 S IH 35 SVRD SB
BOAT DOCK & BULKHEAD	3002 SCENIC DR Bldg BD
Bob Johnson Gas Station (w/resub of SP-2015-0328D)	2051 W FM 1626 RD
Bolm Fitzpatrick 54 Acre Tract	9100 RAMIREZ LN Unit 8
Bolm Road Townhomes	932 GARDNER RD
Boone-Heep Borrow Pit and Spoil Disposal Site	13338 OLD SAN ANTONIO RD
Boulder Ridge South Phases 3-6	4909 KILLINGSWORTH LN
Bouldin Court	900 S 2ND ST
Bowie High School AISD Storm Water Management Improvements	4103 W SLAUGHTER LN
Boys and Girls Club	6648 ED BLUESTEIN BLVD SB
Bradshaw Crossing Section 13 Construction Plan	10400 BRADSHAW RD
Bradshaw Crossing Section 13 Phase 2 Construction Documents	10400 BRADSHAW RD
Brake Check 620 (W/R SP-2017-0324D)	1909 N FM 620 RD
Braker-Mopac Multifamily	10801 N MOPAC EXPY SVRD NB Bldg 4
Bratton Hill Section 4	3029 GRAND AVENUE PKWY
Bratton Hill Section 4 - Grand Avenue Parkway	3212-1/2 GRAND AVENUE PKWY
Bratton II - North	15720 BRATTON LN
Bratton II - South	3001 GRAND AVENUE PKWY
Bratton II - Construction Plans	15720 BRATTON LN
Breakwater Subdivision Construction Plans	11825 RIM ROCK TRL
Brentwood Elementary School	6703 YATES AVE
Brezza Lane Extension	10928-1/2 OLD SAN ANTONIO RD
Briarcreek Subdivision Section 6C	BLAKE MANOR RD
Bridge at Cannon View	2500 E WILLIAM CANNON DR
Bristol Subdivision - Construction Plans	FRIENDSWOOD DR
Broadmoor Block A	11515 BURNET RD
Broadmoor Block F	2800 JOHN S CHASE TRL
Broadstone La Frontera	16304 FM 1325 RD
Broadstone La Frontera Phase 2	3118 CR 172
Broadstone North Lamar	6709 N LAMAR BLVD
Brodie - 31 Offices	9010 BRODIE LN
Brush Square Rehabilitation Phase 1 Implementation	409 E 5TH ST
Brushy Creek Regional Utility Authority Raw Water Pump Station	9416 LIME CREEK RD
Buffalo Truss Expansion	1528 THREE POINTS RD
Bulkhead at 3607 Robbins Road	3607-1/2 ROBBINS RD
Burger Stand #21	8600 S IH 35 SVRD SB
Burleson Commercial Off-Street Parking	7050 BURLESON RD
Burleson Retail Center (W/R SP-2015-0421D)	4829 S US 183 HWY NB
Burleson Road Multifamily	7733 BURLESON RD
Burnet Multi-Family	7113 BURNET RD
Burnet Multifamily  Burnet Multifamily	6801 BURNET RD
Burnet Road Multi-Family (W/R SP-2018-0301C)	8528 BURNET RD
Darnot read widiti-1 diffily (VV/IT OF -2010-00010)	0020 DOMALT ND

Burton Drive Multifamily	1709 BURTON DR
Calvert House	11001 W US 290 HWY
Camacho Boat Dock Permitting (2231.291)	35 ROBERT T MARTINEZ JR ST
Camber Ranch	5005 E PARMER LN
Cambria Hotel	68 EAST AVE
Cambria Hotels & Suites	7800 E BEN WHITE BLVD SVRD WB
Cambrian East Riverside Mult-Family	1806 CLUBVIEW AVE
Cameron Commercial	9207 CAMERON RD
Cantarra 1 North Section 10 Construction Plans	13641 CANTARRA DR
Cantarra 1 North Section 8	13641 CANTARRA DR
Cantarra 1 North Sections 6 & 7 Construction Plans	13641 CANTARRA DR
Cantarra I, North Section 5	GREGG LN
Cantarra II Phase 3	4606-4810 GREGG LN
Cantarra II Section 1	13100-1/2 BRYSON DR
	4608 E HOWARD LN
Cantarra IIA-2; Construction Plans Non-Concurrent	GREGG LN
Cantarra III-B	GREGG LN
Cantarra IV	GREGG LN
CANYON CREEK AT ROCK HARBOR	LOT 1 BLK A CANYON III AT ROCK
	HARBOUR
Capital Chevrolet Vehicle Sales Inventory Lot	817 NORTH BLUFF DR
Capital Metropolitan Downtown MetroRail Station	1624-1641 E 4TH ST
Capital Printing Building Expansion	4001 CAVEN RD
Capital Quarters-Nueces	1108 NUECES ST
Capitol Aggregates Fill 825 Bluestein	BLUESTEIN DR
Capitol View Drive	9902-1/2 CAPITOL VIEW DR
Cascades at Onion Creek East - Phase One Construction Plans	2333 CASCADES AVE
Cascades at Onion Creek West, Phase One Construction Plans	11811 S IH 35 SVRD NB
Cascades at Onion Creek, Phase Two Construction Plans	2333 CASCADES AVE
Cascades Condos	2512 MAYALL TRL
Cascades II Multifamily	2213 CASCADES AVE
Cascades III Multifamily	2413 MAYALL TRL
Cascades Multi-Family	2333 CASCADES AVE
Casis Elementary School	2700-1/2 EXPOSITION BLVD
Casis Elementary School Right of Way Improvements	2710-1/2 EXPOSITION BLVD
Castle Hill Condominium - Wastewater & Dry Utility Relocation	1018-1/2 BAYLOR ST
Casulo Hotel II Site Development	3005 S IH 35 SVRD NB
Cathode	13114 TESLA RD
Cearley Phase 1	CEDAR BEND DR
Cedar Bend Office Two	2416 CEDAR BEND DR
CEMEX QUARRY RESTORATION PROJECT (RESUBMITTAL OF SP-02-0386D) / 8920 RAMIREZ LN	8920 RAMIREZ LN
CEMEX USA-BEYERS N FM 973 RD	N FM 973 RD
Center for Child Protect - Utility Improvements	8509 FM 969 RD Bldg 1
Centerpointe Plaza	4820 ROSS RD
CENTEX MATERIALS SAND & GRAVEL EXCAVATION / NORWOOD LN	NORWOOD LN
Central Health Del Valle Health & Wellness Center	7050 ELROY RD
Central Health Downtown Campus Demolition	601 E 15TH ST
Cepeda Street Park	3515 CEPEDA ST
Champion Homes at Parmer	6816 BOYCE LN
Champion Tract 1C Site Plan Improvements	6500 FM 2222 RD
Chapman Construction Plans	7805-1/2 OLD MANOR RD

Charles Akins High School - 11600 Block OLD SAN ANTONIO RD	OLD SAN ANTONIO RD
Chestnut Plaza Phase III (The Rail)	2921 E 17TH ST Bldg 1
CHEVRON # 157966- 13466 N US 183 HWY	13466 N US 183 HWY SVRD SB
CHEVRON # 200170- 13775 N US 183 HWY	13775 N US 183 HWY SVRD NB
Chick-Fil- A #1903	500 E BEN WHITE BLVD SVRD WB
Chow Bazaar	3400 COMSOUTH DR
Christopher Condominiums Construction Plans	2701 TORO CANYON RD
Chua Phap Hoa Buddhist Temple	203 PROVINES DR
Cinco	2709 E 5TH ST
Circle C Child Development Center	10415 DAHLGREEN AVE
Circle Drive Commercial Park (W/R SP-2018-0168D)	8134 THOMAS SPRINGS RD
City Heights - Nuckols Crossing	4400 NUCKOLS CROSSING RD
Cityline at MLK - Revision	1909 ALEXANDER AVE
Clark Boat Dock	2710 SCENIC DR
Clarksville Duplex	1315 W 9TH ST
Clawson Multifamily (condos)	3700 CLAWSON RD
Clawson Place	4010 CLAWSON RD
Clive Bar	609 DAVIS ST Bldg 2
COA Fire & EMS Station - Davenport Village	4601 WESTLAKE DR
Code Ranch	12013 FITZHUGH RD
Coldwater Garden Homes	5807 CITY PARK RD
Colony Park District Park Phase 1	7201 COLONY LOOP DR Bldg PAV
Colony Park Grading Plan	8004 COLONY LOOP DR
Colorado Creek Apartment Homes	2900 OLIVARIS BLVD
Colorado Grosti Apartiron Frontos	3101 FALLWELL LN
Colorado Crossing Subdivision Section IV Nine Construction Plans	AUTUMN BAY DR
COLORADO RIVER PARK DRAINAGE IMPROVEMENTS / 517 S PLEASANT VALLEY RD	517 S PLEASANT VALLEY RD
Colton Bluff Condominiums	7231 COLTON BLUFF SPRINGS RD
Colton Bluff Drainage & Wastewater Improvements	8200 FINIAL DR
Colton Bluff Park	7401 LOWERY XING
Colton Bluff Phase 2	7231 COLTON BLUFF SPRINGS RD
Colton Bluff Phase 3	7231 COLTON BLUFF SPRINGS RD
Colton Bluff Phase I Construction Plans	7231 COLTON BLUFF SPRINGS RD
Colton Bluff Springs Road Widening	7514-1/2 COLTON BLUFF SPRINGS RD
Colton Road Storage	5509 DANIEL ALEXANDER WAY
Commercial Driveway & Grading	2000 W FM 1626 RD
Commercial Office Development by Catellus	4815 MUELLER BLVD
Community First Phase 2	9301 HOG EYE RD
Concordia University Campus Residence Hall	11119 STUDTMANN CT
Congress Avenue HEB Fuel Station/Car Wash	8700 S IH 35 SVRD SB
Constellation Park	10400 OLD MANCHACA RD
Convention Center Warehouse and Marshalling Facility	1400 AIRPORT COMMERCE DR
Cooper Lane Condominiums	7507 COOPER LN
Cooper Milly Freight Center	10001 E US 290 HWY SVRD EB
Copperstone	11900 POLK RD
Cottages at Lantana	5204 WIER HILLS RD
Cottages of Lantana	5204 WIER HILLS RD
Cottonmouth Creek Wastewater Interceptor Phase A	7606-1/2 COLTON BLUFF SPRINGS RD
Country Club Road Improvements	5810-1/2 E RIVERSIDE DR
Courty and at Kramer Laner (W/R SP-2017-0270C)	2631 KRAMER LN
Covered Bridge Commercial 8715 W SH 71 BLDG 240	8715 W SH 71
Covered bridge Commercial of 13 W SH / 1 DLDG 240	OF IS W SITE

Creekside Apartments (Withdraw/Resubmit of SP-2016-0380C)	7104 CREEKSIDE DR
Crestview Highline	6324 N LAMAR BLVD
Crites Trailor Park Wastewater Extension 5811 SOUTHWEST PKWY	5811 SOUTHWEST PKWY
Crofford Lane	9701 CROFFORD LN
Crossroads Logistics Center	8400 E PARMER LN
CTECC Expansion	5010 OLD MANOR RD
Cumberland Road Condominiums	2707 DULCE LN
CVS - Easton Park	7101 E WILLIAM CANNON DR
CWS Pearson Ranch	7501 PEARSON RANCH RD
Cypress Creek Apartments at Stoney Ridge (W/R SP-2020-0207C)	7121 ELROY RD
Cypress Creek at Howard Lane	1501 W HOWARD LN
Cypress Grove Bulkhead	916 CYPRESS GROVE DR
d Brazos Lofts Sidewalks	E 5TH ST
Daisy Drive Industrial Center (W\R SP-2017-0475C)	2711 DAISY DR
DALTON - HERGOTZ PROPERTY / 629 DALTON LN	629 DALTON LN
Davenport West C Building Addition	4417 WESTLAKE DR
Davies Ranch Apartment Homes	12113 DESSAU RD
Davis WTP Treated Water Discharge System and Power Distribution Upgrades	3500 W 35TH ST
Davis WTP Zebra Mussels Mitigation	3352 MOUNT BONNELL RD
DCMC 4th Bed Tower and Parking Garage 3	4900 MUELLER BLVD
DCMC Pace Project - Medical Office Building and Garage 2	4910 MUELLER BLVD
Decker Lake Road KOA	10901 DECKER LAKE RD
Decker Lofts	9000 DECKER LN
Deerfield Lot 1C	3601 DAVIS LN
Del Valle Gas Station(with/resub of SP-2015-0528C)	3132 E SH 71 SVRD EB
Del Valle High School Addition	5111-1/2 ROSS RD
Del Valle Flight School Addition	5301 ROSS RD
DEL VALLE JUNIOR HIGH SCHOOL # 2	4900 MC KINNEY FALLS PKWY
Del Valle Middle School No. 3	14000 WESTALL ST
Del Valle Middle School Replacement	5500 ROSS RD
Del Valle Multifamily	4700 ROSS RD
Dell Children's Medical Center North - Hospital and MOB 1	9010 NORTH LAKE CREEK PKWY
Dell Jewish Community Center Campus	7300 HART LN
DEMO 6717 BURNET RD	6717 BURNET RD
Demolition, Excavation & Stormline Relocation for 211 South Lamar	1211 W RIVERSIDE DR
	ABS 397 SUR 88 HUNT M ACR 2.9320
Dessau Flow Diversion Package 1  Dessau Road Apartments (Resubmittal of SP-2013-0457C)	13301 DESSAU RD
Dewan Boat Dock	3436 BLUE JAY LN Bldg BD
Discovery Tract	4401 S CONGRESS AVE
Dittmar Office Park	8701 MENCHACA RD
Dock Modification & Floating Boat Storage	1541 W CESAR CHAVEZ ST
Doggie Howser Pet Social Club  Domain Block Z	2611 E 5TH ST
Domain D9 Office	11811 DOMAIN DR
	2904 PALM WAY
Domain Point Offsite Wastewater Interceptor	12029-1/2 N MOPAC EXPY SVRD NB
Domain Residential Tower I	3000 GRACIE KILTZ LN
Domain South End District	10723-1/2 DOMAIN DR
Domain Tower III	10721 DOMAIN DR
Domain Z4 Office	11809 DOMAIN DR
Double Creek Multifamily	600 E FM 1626 RD
Double Creek Retail	11118 S 1ST ST

Dovetail Custom Wood and Metal	5231 ALBERT BROWN DR
Dow Boat Dock	3201 BRASS BUTTONS TRL Bldg B
Dungan Office Warehouse	1600 DUNGAN LN
Dutch Bros TX - No. 1202	1815 E PARMER LN
Dutch Bros- Lot 1 LA Fitness Subdivision	9605 MENCHACA RD
E M Franklin 2	2211 E M FRANKLIN AVE
E US 290 WB TO E US 290 EB TURNAROUND	
East 12th City Homes(W/R SP-2015-0550C)	4127 E 12TH ST
East 5th Street Hotel	2033 E 5TH ST
East Avenue Parcel 1 & 2 (SWPPP)	3233 HARMON AVE
East Avenue, Lot 6	3403 HARMON AVE
East Grove	1811 WEBBERVILLE RD
East Parke	5307-1/2 PURPLE SAGE DR
East Riverside Multi-Family Phase II	1301 PARKER LN
East Rundberg Lane Extension Construction Plans	9401 DESSAU RD
East Side Church Of Christ	5701 E MARTIN LUTHER KING JR BLVD
East Village RA-9	3500 E PARMER LN
Easton Park	5708 SUTHERLIN RD
Easton Park Lot 4A Site Plan (Drainage & Water Quality)	8424-1/2 FINIAL DR
Easton Park Section 1B	7333-1/2 E WILLIAM CANNON DR
Easton Park Section 1B. Lot 3	7417 MC KINNEY FALLS PKWY
Easton Park Section 2A	7000 AUBURN BLAZE LN
	7600 SOLARI DR
Easton Park Section 2B - Phase 1	7901 COLTON BLUFF SPRINGS RD
Easton Park Section 2B - Phase 2 Construction Plans	7901 COLTON BLUFF SPRINGS RD
Easton Park Section 2B Phase 3 Construction Plans	7901 COLTON BLUFF SPRINGS RD
Easton Park Section 3A Phase 1 Construction Plans	8013-1/2 E WILLIAM CANNON DR
Easton Park Section 3A Phase 2 Construction Plans	6400-6510 COLTON BLUFF SPRINGS RD
Easton Park Segment F & G 36" Water Transmission Main	8016-1/2 E WILLIAM CANNON DR
Easton Park Staging Area	8200 FINIAL DR
Eastside Memorial Early College HS and International HS at the Original L.C. Anderson	901 NEAL ST
Campus	
EastVillage Construction Plans	3124-1/2 E PARMER LN
EastVillage Single Family Phase 1 Construction Plans	3407 E HOWARD LN
EastVillage Single Family Phase 2	12817 WILLOWGROVE LN
EastVillage Single Family Phase 4	3407 E HOWARD LN
EastVillage Single Family Phase 5 Construction Plans	3407 E HOWARD LN
EastVillage Towncenter	3500 E PARMER LN
Eastwood 30" Wastewater Interceptor	9925-1/2 N FM 973 RD
Easy Mix Site (W/R SP-2018-0008D)	10656 SIGNAL HILL RD
ECC Renovation	1204-1/2 E CESAR CHAVEZ ST
Edenbrook Ridge (W/R SP-2018-0581D)	301 E WELLS BRANCH PKWY
Edgewick	1810-1917 WICKSHIRE LN
El Prado at Estancia	1100 AVENIDA MERCADO ST
Elan on the Colorado	2001 ED BLUESTEIN BLVD NB
Element Hotel (W/R SP-2016-0430C)	10728 BURNET RD
Eleve Cosmetics	8916 BRODIE LN Unit 500
Elroy Car Wash	7220 ELROY RD
Elroy Retail Center	7310 ELROY RD
EM Franklin	2001 E M FRANKLIN AVE
Emerald Forest	5621 EMERALD FOREST DR
Emma Long	1706 CITY PARK RD

EMS Station #10 Additions and Renovations	5228 DUVAL RD
Enclave at Covered Bridge Subdivision Construction Plans.	8437 W SH 71
Enclave at Estancia, Phase 3	1201 ESTANCIA PKWY
Enclave at Estancia, Phase 4	1201 ESTANCIA PKWY
Enclave at Estancia, Phase 5	500 ESTANCIA PKWY
Encore Mechanical	10340 SPRINGDALE RD
Enfield Multi-Unit Complex	1201 ENFIELD RD
Englewood Dr	4600-4633 ENGLEWOOD DR
Entrada Construction Plans	DESSAU RD
Entrada Phase 5 Construction Plans	2617-1/2 KILLINGSWORTH LN
Espero Austin at Rutland	1934 RUTLAND DR
Estancia Condos (W/R SP-2017-0208C)	13217 OLD SAN ANTONIO RD
Estancia Hill Country Phase II Improvements	PURYEAR RD
Exxon The Lakes Blvd.	14125 THE LAKES BLVD
F.O.W. North Lamar, LLC	11712 N LAMAR BLVD
Factory 512	6412 OLD BURLESON RD
Fairfield at Metric Multifamily	9100 METRIC BLVD
Fairfield Cullen Multifamily	211 RALPH ABLANEDO DR
Fairfield Inn & Suites Hotel	76 N IH 35 SVRD SB
Falcon Structures Phase 3 Expansion	15301 HOG EYE RD
Farace Boat Dock Replacement	2205 BIG HORN DR
FedEx Paving Expansion	4119-1/2 MC KINNEY FALLS PKWY
Ferguson Lane Development	1848 FERGUSON LN
FIFTH GENERATION (W/D & Resubmittal of SP-06-0337D)	12101 MOORE RD
FIFTH GENERATION (WITHDRAWAL & RESUBMITTAL OF SP-06-0337D)	12101 MOORE RD
Fifth Generation @ 12101 MOORE RD	12101 MOORE RD
Fifth Generation Inc. Off-site Water Line (SER No 3852)	9205-1/2 BLOCKER LN
Finley Boat Dock	14516 FLAT TOP RANCH RD Bldg B
Fitness Center / South by South Congress	8900 S CONGRESS AVE
Flintrock Subdivision	9820 FLINTROCK CIR
FM 812 Market Expansion (W/R SP-2018-0072D)	8714 FM 812 RD
FM 969 RD	FM 969 RD
Forest Bluff Sect 6	WIDELEAF DR
Forest Bluff Section 7	DELTA POST DR
Fort Dessau West	1208 E HOWARD LN
Four Points Lot 5, Block A	11040 FOUR POINTS DR
Foy Boat House	2512-1/2 SCENIC DR
Freedom Park II	8701 S 1ST ST
Freeport Tech South	6320 E STASSNEY LN
Frontier Bank	13229 FM 969 RD
Garden Ridge Office Expansion W/R SP-2017-0203C	5151 W US 290 HWY EB
Gardner Iron & Metal Co., Inc	9701 E US 290 HWY SVRD EB
Garfield Park (W/R SP-2017-0155D)	16220 GREENWOOD DR
Garfield Section One Site Development	5451 E SH 71 WB
Garrison Park Business Center (Withdrawn Resubmittal of SP-2016-0191C)	6000 MENCHACA RD
Gateway Business Park (W/R SP-2015-0244C)	443 BASTROP HWY NB
Generation Housing at Wells Branch	14011 OWEN TECH BLVD
Generational Commercial Properties	6900 W PARMER LN
George D. Alan Waterproofing Co.	6809 LEE MANOR CV
Georgian Market	8100 N IH 35 SVRD SB
Giga Texas	12601 TESLA RD

	12733 TESLA RD
GIGA TEXAS LCRA PERMANENT SWITCHYARD & BESS	13100 TESLA RD
GIGA TEXAS OFFSITE PUBLIC WATER MAIN EXTENSION - PHASE 1	2818-1/2 S FM 973 RD
Giga Texas Secondary Access Drive	2815-1/2 S FM 973 RD
Gilbert Lane Phase Five (Construction Plans)	GILBERT RD
Gilbert Lane Phase Four - Construction Plans	GILBERT RD
Gilbert Lane Phase Three Construction Plans	GILBERT RD
Gilbert Lane Phase Three-A Construction Plans	GILBERT RD
Gilbert Lane Phase Two - A Construction Plans	GILBERT RD
Gilbert Lane Phase Two Construction Plans	GILBERT RD
Givens Park -Phase I	3811 E 12TH ST
Goodnight Manchaca	10029 MENCHACA RD
Goodnight Phase Two Waterline Improvement	10003-1/2 OLD LOCKHART RD
Goodnight Ranch Commercial Development	9021 GOODNIGHT RANCH BLVD
Goodnight Ranch Phase One - Section Three Concurrent Construction Plans	E SLAUGHTER LN
Goodnight Ranch Phase One - Section Two Residential	9015 CATTLE BARON PATH
Goodnight Ranch Phase Two - East Section 1 Construction Plans	9308 CAPITOL VIEW DR
Goodnight Ranch Subdivision Phase One - Section Two	E SLAUGHTER LN
Goodwill Store	2411 LAKE AUSTIN BLVD
Goodwin Apartments	3706 GOODWIN AVE
Govalle	3101 GOVALLE AVE
Govalle Neighborhood Park	5200 BOLM RD
Govalle Terrace	5225 JAIN LN
Gracy Woods	1601-1/2 KATHY LYNN CT
Granada Ridge (W/R SP-2016-0586D)	8327 W US 290 HWY
Grand Avenue Flats	15701 FM 1325 RD
Grand Station Apartments	16016 BRATTON LN
Grande Multifamily	13505 BURNET RD
Gravity Lot 2	4901 SPRINGDALE RD
Gravity Lot 3	4801 SPRINGDALE RD
Gravity Lot 4	4801 SPRINGDALE RD
Gravity Lot 5	4729-1/2 SPRINGDALE RD
Great Hills Country Club	5914 LOST HORIZON DR
Green Infrastructure Retrofit of City Facilities: Battle Bend Neighborhood Park	121 SHERATON AVE
Greyrock Goddard Daycare	12101 ARCHELETA BLVD
Greyrock Senior Living	12100 ARCHELETA BLVD
Grove Retail Center	5900 E RIVERSIDE DR
Gunter Street Apartments	1142 GUNTER ST
Gus Garcia District Park Basketball Court Project	1201 E RUNDBERG LN
H-E-B Austin #8	2400 S CONGRESS AVE
H-E-B Store #10 Water Infrastructure	7937-1/2 FM 1826 RD
H-Mart Korean Grill & BBQ	11301 LAKELINE BLVD
H-Mart Office (Bldg 8)	11301 LAKELINE BLVD
Habitat for Humanity Staging and Storage Facility	3300 S US 183 HWY SB
Harris Branch HOA Maintenence Building	11401 FARMHAVEN RD Bldg MAINT
Harris Ridge Business Center Addition	1100 E HOWARD LN Bldg 6
Harrisglen Corner	13414 HARRISGLENN DR
Harvey Street Utility Improvements	1184-1/2 HARVEY ST
HEB Austin No 33	12021 W US 290 HWY
HEB 10	7901 W US 290 HWY
HEB Austin 17 Revision 6	10710 RESEARCH BLVD SVRD SB Unit 200

Heiser Warehouse Addition	10509 OLD MANCHACA RD Bldg 2
Henry's Restaurant1	10701 MENCHACA RD
Heritage Oaks At Pearson Ranch East	PEARSON RANCH RD
Heritage Point at Wildhorse Ranch Section 2	OLD HWY 20
Heritage Point at Wildhorse Ranch Section 3 (W/R C8-2014-0251.3B)	0-728 E PARMER LN
Herrera Law Office	4400 MEDICAL PKWY
Herzog (Withdrawl & Resubmittal of SP-2012-0210D)	9726 CIRCLE DR
Hidden West Blvd. Repair	8500-1/2 HIDDEN WEST BLVD
High Point Preserve	9301 E US 290 HWY SVRD EB
Highland Dillards	6101 HIGHLAND CAMPUS DR Bldg 3000
Highland Infrastructure Phase A Revision 3	6101 HIGHLAND CAMPUS DR
Highland Infrastructure Phase B	6101 HIGHLAND CAMPUS DR Bldg B
Highland Phase III Multi-Family	112 WILL DAVIS DR
Hill 71 Convenience Store	8624 W SH 71
Hill Country Bible Church	4310 N QUINLAN PARK RD
Hillside on Parmer Apartments (W/R SP-2019-0031C)	5333 E PARMER LN
HILLTOP PARK	7015 W US 290 HWY EB
Hilton Garden Inn Central Austin	860 E ANDERSON LN SVRD WB
Hines Pool & Spa	2713 FERGUSON LN
Hodge Boat Dock	2307 MANANA ST
Holdsworth Center	4907 FM 2222 RD
Holiday Inn Express	3102 E SH 71 SVRD EB
Holly Street Power Plant Decommissioning & Demolition (W/R SPC-2009-0199D(R1)	2401 HOLLY ST
Holy Family Catholic School Phase 2	9400 NEENAH AVE
Home 2 Suites	8415 S CONGRESS AVE
Hoover's Tract Parking Garage	5800 AIRPORT BLVD Bldg GAR
HOPE Art Park	741 DALTON LN
Hope Materials, LC Materials Development	701 DALTON LN
Hopf Tract	4411 S CONGRESS AVE
Horizon Bank Redevelopment	600 W 5TH ST
Hornsby Bend Biosolids Management Plant Transfer Pump Station Improvements	2212 S FM 973 RD
Hornsby Bend Side Stream Treatment Plant Relief Project	2212 S FM 973 RD
Horrigan Boat Dock	10800 RIVER TER
Howard Plaza	3127 E HOWARD LN
ICU Medical New Substations and Pond Improvements	4122-1/2 W HOWARD LN
IDEA - Wilcab Academy	5816 WILCAB RD
IDEA - Yager Academy	1438 E YAGER LN
IH-35 Service Road - 7th Street Intersection Safety Improvements	
Indian Hills 48-Inch Water line No. 1	6507-1/2 LOYOLA LN
Indian Hills Lift Station and Force Main Improvements	12020-1/2 DECKER LAKE RD
Indian Roller	10006 MENCHACA RD
Infinity Park	11708 MC ANGUS RD
Interport Section Gradin Plan	11935-1/2 DIONDA LN
Island Cove Boat Dock (W/R SP-2015-0482D)	4409 ISLAND CV Bldg BD
Ivy School Wastewater Extension	9511-1/2 N FM 620 RD
J.M. Holloway Site Plan	6404 J M HOLLOWAY LN
Jaylee Business Park	2709 N FM 620 RD
JBR Holdings	9315 S IH 35 SVRD NB
JCB Equipment	16449 N IH 35 SVRD NB
JD-Warehouse	6506 DECKER LN Bldg 3
JD's Gas Station (W/R SP-2016-0525C)	6220 E RIVERSIDE DR

JD's Market No. 8 (W/R SP-2016-0532C)	6214 E RIVERSIDE DR
Jennings Place Construction Plans	8449 NUCKOLS CROSSING RD
JK Kennels (W/R SP-2017-0065D)	1401 O REILLY CT
Johnny Morris Road Rehabilitation From Pecan Park to Loyola Lane	5100-6621 JOHNNY MORRIS RD
Johnny Morris Truck Terminal	8415 JOHNNY MORRIS RD
Johnsons Fleet Service Rawland - TMobile Site Development (AU01608D)	2800-1/2 HOEKE LN
Juana Taco Parking Lot	6215-1/2 TRADE CENTER DR
Kara Drive Bridge- Construction	S US 183 HWY
	7129 KELLAM RD
Kellam Road RV Park (W/R SP-2019-0001D)	503 KENNISTON DR
Kenniston Apartments  Key Capture Energy	16253 CAMERON RD
Kimber SoCo Hotel	110 W ELIZABETH ST
KINGDOM HALL OF JEHOVAH'S WITNESSES/CREEK VIEW SUBDIVISION - 7840 THAXTON RD	7840 THAXTON RD
Kingsbery Solar Project	942 LOTT AVE
Kramer Condominiums	1417 KRAMER LN
La Crosse at Circle C Residences	5315 LA CROSSE AVE
La Mexicana Supermercado	2004 E WILLIAM CANNON DR
La Quinta Inns & Suites	3080 E SH 71 SVRD EB
Lake Austin Blvd. Turn Lane	715 EXPOSITION BLVD
Lake Austin Shopping Center	2608 W 7TH ST
Lake Creek Healthcare	9817 NORTH LAKE CREEK PKWY
Lake Creek Montessori	10127 LAKE CREEK PKWY
Lakeline Multifamily	14115 N 183A HWY SVRD NB
Lakeline Station Multfiamily - North	13701 LYNDHURST ST
Lakeline Station Multifamily South	13621 LYNDHURST ST
Lakeshore Apartments Phase II	2223 WATERLOO CITY LN
Lakeshore Drive Waterline Extension	3958-3965 WESTLAKE DR
Lakeside Villas (Withdraw & Resub of SP-2013-0092D)	4300 MANSFIELD DAM RD
Lamar at North Loop VMU	5210 N LAMAR BLVD
Lantana Block P, Lot 3	7415 SOUTHWEST PKWY
Lantana Lot 1, Block B Shared Water Quality Pond	6321-1/2 TERRAVISTA DR
Lantana Tract IV	7717 SOUTHWEST PKWY
Laurel Creek	11704 N LAMAR BLVD
Legend Oaks Business Park - Lot 1	5701 W WILLIAM CANNON DR
Lessin Lane Villas	221 LESSIN LN
Limestone Ridge Senior Apartments	7011 MC KINNEY FALLS PKWY
Little Walnut Creek- Flood Risk Reduction from Metric to Rutland (W/R SP-2018-0337D)	1129-1/2 MEARNS MEADOW BLVD
Live Oak Springs	9406 MORNINGHILL DR
Live Oak Subdivision Utility Site Plan	12314-1/2 FITZHUGH RD
Local Mobility ADA Sidewalk and Ramp Improvements - Harvey/Alexander/14th Street	1201-1/2 HARVEY ST
Local Mobility ADA Sidewalk and Ramp Improvements Group 25 City Wide IDIQ Longhorn Dam	0-1969 S PLEASANT VALLEY RD
Lofts at 12th Street (apartments)	2724 E 12TH ST
Loma Vista Expansion	8707 HOG EYE RD
Loma Vista Manufactured Housing	8106 HIDDEN WEST BLVD
Lone Star Cab	1614 FERGUSON LN
Lone Star Center	5001 NUCKOLS CROSSING RD
LONE STAR READY MIX BATCH PLANT / 279 OLD BASTROP RD	279 OLD BASTROP RD
Longview Lift Station	3900-6537 KELLAM RD
Longview Offsite Utilities Phase 1	6537-1/2 KELLAM RD
Longview Offsite Utilities Phase 2	12302-1/2 PEARCE LN

Longview Phase 1 Construction Plans	6001-1/2 KELLAM RD
Lowden Lane	12701 LOWDEN LN
Loyola Commercial	6216 ED BLUESTEIN BLVD SB
Loyola Lane Multifamily	8101 LOYOLA LN
Loyola Lofts	6400 LOYOLA LN
Loyola Multifamily	6000 ED BLUESTEIN BLVD SB
Lozier Properties 103 Acre Tract	6005 S FM 973 RD
Lyndhurst Street Infrastructure Improvements	13450-1/2 LYNDHURST ST
Madhi Center Phase II	12460 LOS INDIOS TRL
Magdalena Hotel	110 ACADEMY DR
Majestic - Decker Lane	9900 DECKER LN
Malone Subdivision, Section One (Construction Plans)	10109 SLAUGHTER CREEK DR
Malone Subdivision, Section Two (Construction Plans)	10109 SLAUGHTER CREEK DR
Manchaca	5107 MENCHACA RD
Manchaca Gas Station	10616 MENCHACA RD
Manor and Alexander	2901 MANOR RD
Manor Forest II	2910 ROGGE LN
Mantra Medical Offices	12320 FM 1826 RD
Marbridge Foundation - Equine Facilties	2636 BLISS SPILLAR RD
Marcelo's 15.6 Acres Site Development Permit	5283 E SH 71 WB
·	3815 TANIGUCHI ST
Margarita Street Park  MASJIB IBRAHIM	8521 W SH 71
Maya Place- Office Warehouse	13713 MAYE PL
Mayes Boat Dock	
	3715 WESTLAKE DR Bldg BD
McCallum High School Addition and Renovations	5600 SUNSHINE DR
McCormick Mountain, Phase 3	5228 MC CORMICK MOUNTAIN DR Bldg A
McCoy Oaks	7016 CIRCLE S RD
McDonald's @ 2114 W. Slaughter Lane (W/R SP-2018-0088CT)	2114 W SLAUGHTER LN
McGuire Event Center	10700 SIGNAL HILL RD
McKinney Falls Apartments	6625 MC KINNEY FALLS PKWY
McNeil Drive Subdivision (Construction Plans)	3804 MC NEIL DR
McNeil High School	5720 MC NEIL DR
Meadow Lane RV Park	3801 MEADOW LN
Meanwhile Brewing	3901 PROMONTORY POINT DR
Medical Park Towers Campus Upgrades	1303-1/2 W 38TH ST
Medical Parkway Office Building	4303 MEDICAL PKWY
Menchaca Business Park	12000 MANCHACA RD
Menn Boat Dock	4520 RIVERCREST DR
Mercedes Benz South Austin	10900 S IH 35 SVRD SB
Mercedes Parking Garage (W/R SP-2016-0587C)	412 PAMPA DR
Mesa MultiFamily	4004 BANISTER LN
Mesa RimAustin	8312 CONNOR LN
Messinger Tract	9800 DAVID MOORE DR
Met Campus	8001 METROPOLIS DR
Met Center II Creative Building E	8000 METROPOLIS DR
METACORTEX	2400 SETON AVE
Metric Office	12601 METRIC BLVD
Midtown Flats	10101 METROPOLITAN DR
Milky Way Preserve Clearing Permit	10100-1/2 MILKY WAY DR
Millennium Eastside Multifamily	4617 TANNEHILL LN
MILLIGAN TRACT SAND & GRAVEL EXCAVATION / NORWOOD LN	NORWOOD LN

Mirabel Park, Phase 1 Easton Park Section 2C -	8304 SASSMAN RD
Mirabel Park, Phase 2 Easton Park Section 2C - Construction Plans	7000 AUBURN BLAZE LN
MLK Highline	2832 E MARTIN LUTHER KING JR BLVD
Mockingbird Apartments	100 W MOCKINGBIRD LN
	104 W MOCKINGBIRD LN
Modera Domain	2618 KRAMER LN
Momentum Way & Spirit Drive, Velocity Crossing Ph 1	3326 E SH 71 SVRD EB
Montessori Day School	11812 MILLWRIGHT PKWY
Montopolis Affordable Housing	3200 MONTOPOLIS DR
Montopolis Condominiums	2309 MONTOPOLIS DR
Moonlight	5204 CHARLES MERLE DR
Moontower Offsite Parking (W/R SP-2016-0327D)	10335 OLD MANCHACA RD
Moore's Crossing MUD Ross Road Extension	7424-1/2 APPERSON ST
Mount Olive Baptist Church Parking Lot Addition	1116-1/2 CHICON ST
Mount Zion Baptist Church Family Life Center (SWPPP)	2938 E 13TH ST Unit 2
Mr. W Fireworks Warehouse Expansion	6600 S US 183 HWY SB
MS3 Manchaca, LLC(With/resubmittal of SP-2015-0055D)	10300 MENCHACA RD
Mueller - Section X-A Subdivision Construction Documents	3600 MANOR RD
Mueller 10A Block 74 Lots 1 & 2	4501 VAUGHAN ST
Mueller 10A Block 76 Lots 1 & 2	4401 VAUGHAN ST
Mueller 10A Block 76 Lots 8 & 9	4400 TILLEY ST
Mueller Bravo Building	4655 MUELLER BLVD
Mueller Gateway Site Plan (W/R SP-2017-0381CT.SH)	5025 MUELLER BLVD
Mueller Gateway Subdivision Construction Plan W/R C8-04-0043.09.2B.SH	3600 MANOR RD
Mueller Office Building	1900 ALDRICH ST
Mueller Parking Garage	1601 ROBERT BROWNING ST
Mueller Section 10A Block 74 Lots 15-16	4500 TILLEY ST
Vueller Section 10A Block 74 Lots 17-21	2600 SIMOND AVE
Mueller Section 10A Block 76 Lots 3-7	2409 SIMOND AVE
Mueller Section 11 Block 88 Parking Lot	3600 MANOR RD
Mueller Section 11 Block 92 Parking Lot	3600 MANOR RD
MUELLER SECTION 11 SUBDIVISION AND AMENEDED BLOCK 109 LOT 1	3600 MANOR RD
Mueller Southeast Greenway Park	3601 ZACH SCOTT ST
Mueller TC.1B Medical Office Building	1401 PHILOMENA ST
Mueller Tower Multi-family	3901 BERKMAN DR
Mullen Townhomes	7920 MULLEN DR
Muscle Man Warehouse	10515 OLD MANCHACA RD
Mutts Canine Cantina	9825 NORTH LAKE CREEK PKWY
NACC Holdings (w/r SP-2015-0288D)	2841 N FM 973 RD
Nakatomi Plaza	2513 SETON AVE
NAMCC Building Addition (Revision)	11900 N LAMAR BLVD
NASH DEMO BUILDING	1606 NASH AVE
Network Auto Body & Paint Shop	5100 COMMERCIAL PARK DR
New Hope Baptist Church	9300 DECKER LN
New Hornsby Dunlop Elementary School	13901 FM 969 RD
New Life United Pentecostal Church of Austin, Inc.	3200-1/2 CENTURY PARK BLVD
New Smith Elementary School	
·	4209 SMITH SCHOOL RD
Nexus at Goodnight Ranch (W/R SP-2017-0200C.SH)	2001 E SLAUGHTER LN
Norman Elementary School Norris Boat Dock	4001 TANNEHILL LN
North Austin Medical Center Employee Parking Addition	1875 WESTLAKE DR Bldg BD 2311-1/2 PARK BEND DR

North Austin Reservoir and Pump Station Improvements Project	5806-1/2 N LAMAR BLVD
North Bluff 3	814 NORTH BLUFF DR
North Burnet Gateway Plaza	10615 BURNET RD
North Fork Dry Creek Wastewater Interceptor, Segment 3, Phase A	8901-1/2 FINIAL DR
North Fork Force Main & Gravity Sewer	8900-1/2 FINIAL DR Unit A
North Fork Lift Station	8900-1/2 FINIAL DR
North Fork Wastewater Interceptor, Segment 4 - Phase 1	8800-1/2 FINIAL DR
North Mopac Hotels (W/R SP-2017-0466C)	13205 BURNET RD
North Walnut Creek Hike and Bike Trail Phase II	12138 N LAMAR BLVD
Northeast Crossing	12621 HARRIS BRANCH PKWY
Northeast Middle School	4401 TILLEY ST
NORTHTOWN	610 E WELLS BRANCH PKWY
Northtown Municipal Utility District Administrative Office and Park	700 E WELLS BRANCH PKWY
Northtown Municipal Utility District Force Main Replacement	14214-1/2 DESSAU RD
Northtown Municipal Utility District Wildflower Park Pavilion	13901 JOHN HENRY FAULK DR
NORWOOD LANE SAND & GRAVEL EXCAVATION / NORWOOD LN	NORWOOD LN
Norwood Park	916 NORWOOD PARK BLVD
NRP Tech Ridge	12201 DESSAU RD
Nueces Tower	2206 NUECES ST
NXP Bulk Loading HCL Shelter	6501 W WILLIAM CANNON DR
NYOS Charter School	12333 N LAMAR BLVD
O.T. Connection	2402-2623 W PECAN ST
O'Reilly Auto Parts (W/R SP-2018-0611D)	5020 ROSS RD
O'Reilly Auto Parts #16	12489 LOS INDIOS TRL
Oak Crest Expansion	7600 DAFFAN LN
Oak HIII Creekside	6811 OLD BEE CAVES RD
Oaks at Slaughter Construction Plans ( W/R C8-2018-0109.1B)	8409 S CONGRESS AVE
Oaks at Slaughter Retail Center (W/R SP-2019-0045C)	8601 S CONGRESS AVE
Oaks at Slaughter Site Improvements (W/R SP-2019-0032D)	8616-1/2 S IH 35 SVRD SB
Oaks Ranch Section 2	11820 PEARCE LN
Old Manor Road Multifamily	8721 EASTERN HEIGHTS BLVD
Oldcastle Buck West - 2 Site Development Improvements.	3813-1/2 CALDWELL LN
Oldcastle: Buck West 1 - Site Development Improvements.	3131-1/2 CALDWELL LN
Oltorf Plaza	1711 E OLTORF ST
Omni Business Park	4437 SUPPLY CT
Omni Business Park II	4800 MC KINNEY FALLS PKWY
One Gas Service Center	9228 TUSCANY WAY
Onion Creek Metro Park	8652 NUCKOLS CROSSING RD
Onion Creek Reclaimed Water Main, Phase 1	5400 JIMMY CLAY DR
Onion Street West	1401 E 6TH ST
Origin Hotel Mueller	1825 MC BEE ST
Orleans Harbour	2419 WESTLAKE DR Unit BD
Outlaw Pizza	3000 DUVAL ST
Overlook at Spicewood Springs	4920 SPICEWOOD SPRINGS RD
Palm Park Utility Relocation	100-1/2 SABINE ST
Paloma Apartments	9911 DESSAU RD
Paloma Ridge	13620 N FM 620 RD SB
PARD Main Office	200 S LAMAR BLVD SB
Park 183 -Phase 2, A Resubdivision of a Portion of Lot 1, Sunberg Estates. Construction	8219 BURLESON RD
Plans	02 19 DOINEGON RD
Park 183 Building 3	8136 INDUSTRY WAY
Park 183 Building 5	8001 INDUSTRY WAY

Park 183 Buildings 6 & 7	4800 DISTRIBUTION DR
Park at Wellspoint (W/R SP-2015-0406C)	1306 W WELLS BRANCH PKWY
Parke 27 Site Plan Improvements.	7710 N FM 620 RD
Parke North Condominiums (Withdraw & Resub of SP-2013-0194D)	9100 N FM 620 RD
Parker Apartments	2105 PARKER LN
Parker Creek Ranch	7620 DECKER LN
Parker Creek Ranch Phase 3	7620 DECKER LN
Parker Creek Ranch Phase Four Construction Plans	7620 DECKER LN
Parker Creek Ranch Phase II Construction Plans	7620 DECKER LN
Parkside Section 1 at Wildhorse Ranch	9936-1/2 LINDELL LN
Parmer Amenity Pond	13000 HARRIS RIDGE BLVD
Parmer Lane Commercial (W/R SP-2017-0394D)	1800 E PARMER LN
Parmer Lane Interceptor	0 W PARMER LN
Parmer Multi-Family	1900 E PARMER LN
Parmer Park - Whataburger	1719 E PARMER LN
Parmer Sector 2	12829 PARMER RIDGE DR
Parmer Sector 5	12931 PARMER RIDGE DR
Parmer Sector 8	825 E HOWARD LN
Parmer Sector 9 Multifamily	12600 MC CALLEN PASS
Parmer Spectrum Office	9500 W PARMER LN
Parmer Village Lot 4 (W/R SP-2018-0121C)	13001 HARRIS RIDGE BLVD
Parmer Village Lot1A (W/R SP-2017-0197C)	900 E PARMER LN
Parmer Village Townhomes	13400 BRIARWICK DR
Pathways at Chalmers Court West	1600 E 3RD ST
Pearce Lane Retail Center	12201 PEARCE LN
Pearson Ranch West Multifamily	14440 PEARSON MARKET CIR
Pearson Ranch West Phase One Construction Plans	14320 N FM 620 RD SB
Pecan Mobile Home Park - New Retaining wall (With/Resub of SP-2015-0492D)	5701-1/2 JOHNNY MORRIS RD
Penn Place Cottages A	3412 PENNSYLVANIA AVE
Penn Place Cottages B	3412 PENNSYLVANIA AVE
Persimmon Construction Plans (W/R C8-2017-0303.2B.SH)	7051 MEADOW LAKE BLVD
PFISD Delco Elementary School Addition	12900 DESSAU RD Bldg A
Pflugerville ISD Transportation Services	13600 IMMANUEL RD
Pilot Knob 30-Inch Regional Wastewater Interceptor Phase 1A	8226-1/2 DEE GABRIEL COLLINS RD
Pinnacle at Clawson Road	3905 CLAWSON RD
Pioneer Crossing East Section 17	10800-1/2 SPRINKLE CUTOFF RD
Pioneer Crossing East Section 18	DESSAU RD
Pioneer Crossing East Section 19 Construction Plans	200-751 E BRAKER LN
Pioneer Crossing East Section 3B	FURROW HILL DR
Pioneer Crossing North Lift Station (W/R SP-2018-0176D)	4100-1/2 E YAGER LN
Pioneer Crossing West Section 11	E BRAKER LN
Pioneer Crossing West Section 12	1900 E BRAKER LN
Pioneer Hill Apartments Phase 1	1625 EDGEWORTH BND
Pioneer Hill Section 2	DESSAU RD
Pioneer Hill Section 3	DESSAU RD
Pioneer Hill Section 4	DESSAU RD
Pioneer Hill Section 5 Construction Plans	10017-1/2 DESSAU RD
Pioneer Hill Section 6, Construction Plans (W/R C8-2018-0176.2B)	10017-1/2 DESSAU RD
PJS ECS Headquarters	2301 E ST ELMO RD
Platt Lane site developement	PLATT LN
Plaza Volente Residential	11205 N FM 620 RD

Point at Ben White	6936 E BEN WHITE BLVD SVRD WB
Pond Springs Offsite Utility Improvements	13671-1/2 N US 183 HWY SVRD NB
Poplar Residential	910 POPLAR ST
Porsche South Austin	6001 S IH 35 SVRD NB
Porter Tract	12800-12906 BOB JOHNSON RD
Powell Lane Warehouse	614 E POWELL LN
PPT Residential - 1155 Barton Springs Rd	1155 BARTON SPRINGS RD
Preserve at Oak Hill	8016 KUHN DR
Presidio Condominiums	10035 LAKELINE MALL DR
Presidio Condominiums - Section 2	13638 RUTLEDGE SPUR
Presidio III	13460 LYNDHURST ST
Presidio IV (W/R SP-2019-0468C)	10520 LAKELINE MALL DR
Presidium at Velocity	11600 SPIRIT DR
Presidium at Waterford	9127 RESEARCH BLVD SVRD NB
PresidiumTech Ridge	12210 TECH RIDGE BLVD
Preston Park Section 2B C8J-2015-0134.3B	16140 BRATTON LN
Preston Park Section 3 (Construction Plans)	16258-1/2 BRATTON LN
Primera Iglesia Beautista (W/R SP-2017-0013C)	2100 E BEN WHITE BLVD SVRD WB
Private Access Road & Drainage Improvements	13101 TESLA RD
Prock Affordability Unlocked Condos	4700 PROCK LN
Professional Contract Services	718 W FM 1626 RD
Project Blazer	15408 LONG VISTA DR
Proposed Street and Drainage Improvements Slaughter Lane East (W/R SP-2017-0405D)	2122-1/2 E SLAUGHTER LN
Prose at the Domain	10605 DELTA DR
Prospect Park Phase 1 Rough Cut	7931-1/2 APOGEE BLVD
PWD-Copperfield Elementary Trail Connectors-UCC-200430-03-03	12116-12137 THOMPKINS DR
PWD-Dalton Ln Site Utility Improvements	500-911 DALTON LN
PWD-MoKan Corridor Trail Airport to Springdale	980-983 SPRINGDALE RD
PWD-Red River St Enhancement pedestrian improvements	800-817 RED RIVER ST
QuikTrip # 4125	4402 S CONGRESS AVE
QuikTrip No 4162	1605 W HOWARD LN
QuikTrip No. 4136	6111 FM 969 RD
Radio Coffee and Beer	4204 MENCHACA RD
Rago Enterprises Storage Yard	3715 BLUESTEIN DR
Rainey Street Gas Insulated Switchgear (GIS) Substation	706-1/2 LAMBIE ST
Rancho Garza Infrastructure	3800-1/2 BEN GARZA LN
Rancho Garza Multi-family	4009 SABIO DR
Rancho Garza Office	3901 BEN GARZA LN
Rancho Garza Office and Hotel	3901 BEN GARZA LN
RBJ Center	1320 ART DILLY DR
RCCG Salvation Center of Austin	9309 CAMERON RD
Red Bluff Triangle (W/R SP-2018-0236C)	4713 E CESAR CHAVEZ ST
Red Fox Waterline #1	1300 RED FOX RD
Red River Realignment	601 E 15TH ST
Regents West Campus	3231 TRAVIS COUNTRY CIR
Reinli Multifamily	1101 REINLI ST
Reliant Rehabilitation Hospital South Austin (Resubmittal of SPC-2007-0723C)	330 W BEN WHITE BLVD SVRD WB
Republic of Texas History Center	810 SAN MARCOS ST
Research Park Multifamily	12489 RESEARCH BLVD SVRD NB
Reserve at Four Points, Units 12-21	11108 ZIMMERMAN LN

Retreat at Barton Creek Building 21	3816 S LAMAR BLVD SB Bldg 21
Riata Crossing South Building 6	12544 RIATA VISTA CIR
Riddell Homestead South	10801 WAYNE RIDDELL LOOP
Ridge at Walnut Creek	6020 SPRINGDALE RD
Rim Rock Subdivision Construction	11850 RIM ROCK TRL
River Street Residences	700 RIVER ST
Riverside Retail	1901 DISCOVERY LN
	7800 E BEN WHITE BLVD SVRD WB
Road Improvement Plans for Southwest Parkway	5301 SOUTHWEST PKWY
Rolling Hills West Sewer Wastewater Sewer Extension	1305-1/2 CONSTANT SPRINGS DR
Roosevelt Gardens	5606 ROOSEVELT AVE
Rosedale School	7505 SILVERCREST DR
Ross Road	6601 HEINE FARM RD
Ross Road Multifamily	6514 ROSS RD
RRISD Pearson Ranch High School Site Plan	8501 PEARSON RANCH RD
RRISD Westwood High School - Main School Site - Revision 2	12400 MELLOW MEADOW DR
Rundberg Plaza	305 E RUNDBERG LN
Running Bird Condos	1700-1709 CEDAR BEND DR
Saint Elmo Public Market (W/R SP-2016-0269C)	4323 S CONGRESS AVE
Sames Red Barn Automotive	8904 S 1ST ST
Samsung Fab Expansion 12100 SAMSUNG BLVD	12100 SAMSUNG BLVD
San Francisco Javier Catholic Parish	10068 BURKLUND FARMS RD
Sanchez Elementary School	1011-1/2 SPENCE ST
Santa Barbara Catholic Parish	13701 FM 969 RD
Santa Rita Multi-Family Project(w/resubmittal of SP-2014-0100C)	1300 MC KIE DR
Sawin Boat Dock	605 RIVER RD Bldg BD
	0
Scenic Point Subdivision, Phase 2 Scofield Flats	JOHNNY MORRIS RD
	3100 SCOFIELD RIDGE PKWY
Scottsdale Lane Public Roadway Extension	12200-1/2 JOURDAN CROSSING BLVD
Seamless Tract SECCA	1401 S LAMAR BLVD
	12126 HEWITT LN 700 PERFORMANCE DR
Sector 2 & 5 Subdivision Improvements  Senate Hills Park	5406 CONNALLY LN
Senate Hills Park  Sendero Hills Phase 3 Subdivision	* * * * * * * * * * * * * * * * * * * *
	SENDERO HILLS PKWY
Sendero Hills Phase VI (Smart Housing)	TOSCANA AVE
Seton MOB - Johnson Healthcare	1004 W 32ND ST
Seven Oaks Office Park	8701 FM 2244 RD
Shoal Creek Office	7951 SHOAL CREEK BLVD
Shoreline Stabilization for 3303 Far View Drive(W/R SP-2015-0587D)	3303-1/2 FAR VIEW DR
Shumaker Callen Site Development	2501 N FM 973 RD
SHUMAKER CHALMERS SITE DEVELOPMENT / 4300 BUCK LN BLDG 13201	4300 BUCK LN
SHUMAKER DONNELY SITE DEVELOPMENT IMPROVEMENTS 11900 HAROLD GREEN RD BLDG 575	11900 TESLA RD
SHUMAKER LBJ SITE DEVELOPMENT IMPROVEMENTS (REVISION)	2534 N FM 973 RD
SHUMAKER PLATT II 2900 N FM 973 RD	2900 N FM 973 RD
Sigma Chi Fraternity	2701 NUECES ST
Silverado Auto Sales	1907 OUIDA DR
Simon Caskey Construction Plans	7712 OAK FOREST LN
Simond Avenue Condos	1701 SIMOND AVE
Sixth + Lamar East Block	835 W 6TH ST
Skateranch Fast Food 5353 W US 290 HWY SVRD WB	5353 W US 290 HWY EB
Skyline 2D Phase 1 Construction Plans	8321 THAXTON RD

Slaughter -Old San Antonio Road Low Water Crossing Upgrade	10116-1/2 OLD SAN ANTONIO RD
Slaughter Lane and Capital of Texas Ground Storage Reservoir Improvements	7300-7522 W SLAUGHTER LN
Slaughter Lane C-Store	1800 E SLAUGHTER LN
Slaughter Lane Multifamily	3600 E SLAUGHTER LN
Slaughter Lane Retail Center W/R SP-2015-0362C	709 E SLAUGHTER LN
Slip for Lot 16 Panorama Harbor	10616 RIVER TER Bldg 7
SoCo II	8100 S CONGRESS AVE
SoCo South	8103 S CONGRESS AVE
SOFI Apartments (W/R SP-2017-0353C)	6311 S 1ST ST
Solera Reserve	6401 FM 2222 RD
Sonic 969	8602 FM 969 RD Bldg 2
South Austin Neighborhood Park Trail Improvements	1100 CUMBERLAND RD
South Austin Regional WWTP Electrical Substation No. 1 Replace	1017 FALLWELL LN
South Congress Apartments	8200 S CONGRESS AVE
South Congress Development	8534 S CONGRESS AVE
South Lamar and Riverside Mixed Use	1211 W RIVERSIDE DR
South Shore Highline	2435 E RIVERSIDE DR
South Shore Retail	1920 E RIVERSIDE DR
Southern Datacom Inc. Site Improvements	3508 MONTOPOLIS DR
Southern Datacon inc. Site improvements  Southpark Apartments	205 ANACUA LOOP
Southpark Meadows Plaza West	9400 ALICE MAE LN
Southpark Meadows Shopping Center - S IH 35	S IH 35
Southside Church (Old SA Rd.)	11300 OLD SAN ANTONIO RD
Southview Hills Estates Subdivision	2501 N FM 973 RD
Speedy Stop No. 219	1660 E 51ST ST
Spicewood Springs Storage and Dog Kennel	6308 SPICEWOOD SPRINGS RD
Spirit Drive and Utility Improvements, Velocity Crossing Phase 2	3326 E SH 71 SVRD EB
Spring Villas	7450 BLUFF SPRINGS RD
Spring villas Springdale 5 (W/R SP-2017-0168C)	1032 SPRINGDALE RD
Springdale Commercial F.1	1011 SPRINGDALE RD
Springdale Condominiums	1053 SPRINGDALE RD
Springdale Creek Condominiums  Springdale Creek Condominiums	4926 SPRINGDALE RD
Springdale Farm (W/R SP-2018-0551C)	755 SPRINGDALE RD
Springdale Manor Springdale Park Condominiums	7601 SPRINGDALE RD 4800 E 51ST ST
Springdale Park Condominations Springfield Commercial Tract, Utility Line Project (W/R SP-2016-0536D)	7109-1/2 SPRINGFIELD DR
Springhill Suites at Anderson Arbor	13309 N US 183 HWY SVRD NB
Spur Line Addition - Capitol Aggregates	14201 LITTIG RD
Spyglass Condominiums	1719 SPYGLASS DR
St David's Performance Center Site B	700 PERFORMANCE DR
St Davids Performance Center Site A	700 PERFORMANCE DR
	5006 PECAN SPRINGS RD
St Stephens Square	14311 WELLS PORT DR
St. Andrews Presbyterian Church Expansion St. Davids South Austin Medical Center	
ST. ELMO SERVICE CENTER	901-1/2 W BEN WHITE BLVD EB
St. Johns Encampment Commons	4524 FREIDRICH LN 6102-1/8 THOMAS HATFIELD WAY
St. Johns Encampment Commons ST. MICHAEL'S ACADEMY CHAPEL ADDITION	3000 BARTON CREEK BLVD
St. Stephen's Square Phase Two	3807 E 51ST ST
St. Stephens III	5001 PECAN SPRINGS RD
Stablewood Drive	10400-1/2 S IH 35 SVRD SB
Stainless Steals	3637 SILVER DOLLAR CIR

Standard @ Austin	715 W 23RD ST
Starbucks - Highway 71 & South Lamar	4215 S LAMAR BLVD SVRD NB
Stassney Condos	314 W STASSNEY LN
State House Expansion	1221 S CONGRESS AVE
Steck Avenue and Rockwood Lane Wastewater Improvement Plans	3000-1/2 STECK AVE
Steelcreek Austin 183	3304 TANNEHILL LN
Steiner Ranch Mixed Use #14 Site Plan	4801 N QUINLAN PARK RD
Steiner Ranch Mixed-Use #4	3810 N QUINLAN PARK RD
Steiner Ranch MU #15 Site Plan	5925 STEINER RANCH BLVD
Stillwater - Double Creek Phase 2	10801 BREZZA LN
Stillwater Montopolis	2509 MONTOPOLIS DR
	2511 MONTOPOLIS DR
Stonehollow Multifamily	11604 STONEHOLLOW DR
Stonelake Senior Living	10001 STONELAKE BLVD
Stoneridge (Withdrawal & Resubmittal of SP-2011-0089D)	8907 FM 2244 RD
Stoneridge Subdivision (Construction Plans)	3304 STONERIDGE RD
STONEY RIDGE PARK	7000 MOORES CROSSING BLVD
Stoney Ridge Phase C Section 3 Construction Plans	7110 HEINE FARM RD
Stoney Ridge Phase C- Section 3 (SFAR) Amenity Lot 14	7110 HEINE FARM RD
Stoney Ridge Phase C- Section 3 (SFAR) Amenity Lot 22 & 23	7110 HEINE FARM RD
Stream Howard Lane	6719 E HOWARD LN
Streamsong Parkside	10350 BLUE BLUFF RD
Sun Chase South Section 3; Non-Concurrent Construction Plans	PEARCE LN
Sun Chase South Section 4	PEARCE LN
Sun Chase South Section 5	PEARCE LN
Sun Chase South Section 6 Construction Plan	7312 SUN CHASE PKWY
Sun Chase South Section 7 Construction Plans	7312 SUN CHASE PKWY
Sun Chase South Section 8	PEARCE LN
Sundridge Condominiums (W/R SP-2016-0422C)	2701 SUNRIDGE DR
Sunshine RV Park (Withdrawl/Resubmittal of SP-2012-0149D)	9301 HOG EYE RD
Surf Thru Carwash	6400 E BEN WHITE BLVD SVRD WB
Sweetwater Home Services	1724 CHEDDAR LOOP
Symphony Square	1104 SABINE ST
Synthetic Turf Field Hockey Field Conversion	6506-1/2 ST STEPHENS DR
TAC-1205 Nueces Street	1205 NUECES ST
Tacos Santa Rosa (W/R SP-2017-0233D)	8624 FM 812 RD
Talavera Lofts	413 NAVASOTA ST
Talia Homes	12500 LAMPPOST LN
Tandem Office	14231 TANDEM BLVD
Taylor Lane Wastewater Treatment Plant	7535-1/2 TAYLOR LN
TBA Redevelopment	203 W 10TH ST
TC WC&ID 10 Rob Roy Pump Station and Waterline	16-1/2 COUSTEAU LN
TDSA Monastery & Temple (Withdraw & Resubmittal of SP-04-00742(R1))	9001 HONEYCOMB DR
Tech Junction Apartments	13624 DESSAU RD
Tech Ridge Center Phase III Apartments	12600 MC CALLEN PASS
Tech Ridge Restaurant	13216 N IH 35 SVRD SB
Tech Ridge VI - Lot 5 - Plans for Site Improvements	106 CANYON RIDGE DR
Tech.Ridge Section Two Phase 2	13100 CENTER LAKE DR
Techridge 2.0 and 2.1	611 CENTER RIDGE DR
Teri Road Hotels	1620 TERI RD
Texas Association of Counties 1204 San Antonio Office Building	1204 SAN ANTONIO ST

9835 NORTH LAKE CREEK PKWY
9300 W US 290 HWY
5800 E PARMER LN
6005 S US 183 HWY NB
6005 S US 183 HWY NB
7930 THAXTON RD
4611 N IH 35 SVRD NB
800 N CAPITAL OF TEXAS HWY SB
6020 S 1ST ST
1807 THREE POINTS RD
2500 SAN GABRIEL ST
1006 BAYLOR ST
2000 ONION CREEK PKWY
11726 MANCHACA RD
3217 DAVIS LN
84 N IH 35 SVRD SB
11914 ARCHHILL DR
2711 W PECAN ST
2805 BRASS BUTTONS TRL Bldg BD
2105 E MARTIN LUTHER KING JR BLVD
7601 COOPER LN
3707 MENCHACA RD
2712 PERSEVERANCE DR
4205 BULL CREEK RD
4215 BULL CREEK RD
8300-1/2 N IH 35 SVRD SB
1109 N IH 35 SVRD NB
3306 FERGUSON LN
13649 RUTLEDGE SPUR
110 ACADEMY DR
812 W 23RD ST
13200 N IH 35 SVRD SB
4401 AMARRA DR
1301 W KOENIG LN
801 W WELLS BRANCH PKWY Bldg 2
4114 RED RIVER ST
5717 LOST HORIZON DR
401 W 4TH ST
E SH 71 WB
5519 JACKIE ROBINSON ST
4341 S CONGRESS AVE
4510 TERRY O LN
80 RED RIVER ST
827 CAMINO VAQUERO PKWY
80 RED RIVER ST
10508 VISTAS DR
9220-1/2 BLUFF SPRINGS RD
0-1834 OLD LOCKHART RD
0-1834 OLD LOCKHART RD  0-1834 OLD LOCKHART RD  0-1834 OLD LOCKHART RD

HinKEAST Multiframity	The West Line (W/R SP-2018-0056C)	1406 W 9TH ST
Three Hills Apartments	thinkEAST Multifamily	5400 JAIN LN
Three Hills Apartments	THIRION BOAT DOCK	3509 ROBBINS RD
Three Hills Apartments - Offsite 16" Water Main	Thornton 2	2413 THORNTON RD
Three Hills Apartments - Offsite 16" Water Main	Three Hills Apartments	12001 HEATHERLY DR
Tillery Residential Condominiums		12125-1/2 S IH 35 SVRD NB
Timmermann Phase 1 Construction Plans		2108 TILLERY ST
Tower 5C	·	
Towne Oaks Apartments	TOM BROWNS BOAT DOCK	5713 SAM HOUSTON CIR
Trailhead 2	Tower 5C	415 COLORADO ST
Traviasas Improvements Phase 2   13500 FM 2769 RD   Travis Central Health - Hornsby Bend Health and Wellness Center   3700 GILBERT RD   Travis County - New Civil & Family Courts Facility   1700 GUADALUPE ST   Travis County Fire Station 1106   7300 KELLAM RD   Travis County Fire Station 1106   7300 KELLAM RD   Travis County Pire Station 1106   7300 KELLAM RD   Travis County Precipion 110 No. 18, MEMBRANE FILTRATION BUILDING AND PIPING   TRAVIS COUNTY WCID NO. 18, MEMBRANE FILTRATION BUILDING AND PIPING   TRAVIS COUNTY WCID NO. 18, MEMBRANE FILTRATION BUILDING AND PIPING   TRAVIS HIGH SCHOOL   1211 E OLTORF ST   Trebol Pool Plaster (WID SP-2016-0535D)   7810 COULVER RD   TRO N Lamar   5829 N LAMAR BLVD   TRI Office Complex   9225 FM 2244 RD   Tru by Hilton Arboretum   11603 JOLLYVILLE RD Bidg A   Tru by Hilton Arboretum   11603 JOLLYVILLE RD Bidg A   Trumblewed Hill   7201 COLINA VISTA LOOP   Tumbling Gym   1501 BARNEY DR   Tumer's Crossing North Amenity Center   6410 TURNER FOREST AVE   Tumer's Crossing Booster Pump Station   12743 N TURNER SVILLE RD   Tumer's Crossing North Turnersville Road   12743 N TURNERSVILLE RD   Turners Crossing North Phase 2 Construction Plans   12743-112 N TURNERSVILLE RD   Turners Crossing North Phase 1 Construction Plans   12743-112 N TURNERSVILLE RD   Turners Crossing North Phase 1 Construction Plans   12743-112 N TURNERSVILLE RD   Turners Crossing North Phase 1 Construction Plans   12743-112 N TURNERSVILLE RD   Turners Crossing North Phase 1 Construction Plans   12743-112 N TURNERSVILLE RD   Turners Crossing North Phase 1 Construction Plans   12743-112 N TURNERSVILLE RD   Turners Crossing North Phase 1 Construction Plans   12743-112 N TURNERSVILLE RD   Turners Crossing North Phase 1 Construction Plans   12743-112 N TURNERSVILLE RD   Turners Crossing North Phase 1 Construction Plans   12743-112 N TURNERSVILLE RD   Turners Crossing North Phase 1 Construction Plans   12743-112 N TURNERSVILLE RD   Turners Crossing North Planse 1 Construction Plans   12743-112 N TURNERSVILLE RD   Turn	Towne Oaks Apartments	500 E ANDERSON LN SVRD WB
Travis County - New Civil & Family Counts Facility  Travis County - New Civil & Family Counts Facility  Travis County - New Civil & Family Counts Facility  Travis County Fire Station 1106  Travis County PreCincT 4 OFFICE BUILDING PROJECT  Travis County Willon No. 18, MEMBRANE FILTRATION BUILDING AND PIPING  IMPROVEMENTS  Travis Hild School.  Travis Hild School.  Travis Hild School.  Travis County PreCincT 4 OFFICE BUILDING PROJECT  Travis Hild School.  Travis Hild Sc	Trailhead 2	5100 BOLM RD
Travis County - New Civil & Family Counts Facility  Travis County - New Civil & Family Counts Facility  Travis County - New Civil & Family Counts Facility  Travis County Fire Station 1106  Travis County PreCincT 4 OFFICE BUILDING PROJECT  Travis County Willon No. 18, MEMBRANE FILTRATION BUILDING AND PIPING  IMPROVEMENTS  Travis Hild School.  Travis Hild School.  Travis Hild School.  Travis County PreCincT 4 OFFICE BUILDING PROJECT  Travis Hild School.  Travis Hild Sc	Travaasa Improvements Phase 2	13500 FM 2769 RD
Travis County - New Civil & Family Courts Facility	·	3700 GILBERT RD
Travis County East Side Service Center Travis County Fire Station 1106 Travis County Fire Station 1106 TRAVIS COUNTY PRECINCT 4 OFFICE BUILDING PROJECT AUTHOR AND		1700 GUADALUPE ST
Travis County Fire Station 1106		6007 BLUE BLUFF RD
TRAVIS COUNTY PRECINCT 4 OFFICE BUILDING PROJECT	·	
TRAVIS COUNTY WCID NO. 18, MEMBRANE FILTRATION BUILDING AND PIPING IMPROVEMENTS   1211 E OLTORF ST   174N/S HIGH SCHOOL   1211 E OLTORF ST	·	
IMPROVEMENTS		
Trebol Pool Plaster ( W/D SP-2016-0535D)	IMPROVEMENTS	0.02 5, 12 1 11 11 15 0 1 1 1 15
TRI Office Complex         5629 N LAMAR BLVD           TRI Office Complex         9225 FM 2224 RD           Tru by Hilton Arboretum         11603 JOLLYVILLE RD Bidg A           Tumblewed Hill         720 COLINA VISTA LOOP           Tumbling Gym         1501 BARNEY DR           Tumer's Crossing North Amenity Center         6410 TURNER FOREST AVE           Turner's Crossing North Amenity Center         6410 TURNER FOREST AVE           Turner's Crossing North Turnersville Road         12743 N TURNERSVILLE RD           Turners Crossing North - Phase 2 Construction Plans         12743 N TURNERSVILLE RD           Turners Crossing North Phase 1 Construction Plans         12743-1/2 N TURNERSVILLE RD           Turners Crossing North Phase 1 Construction Plans         12743-1/2 N TURNERSVILLE RD           Turners Crossing North Phase 1 Construction Plans         12743-1/2 N TURNERSVILLE RD           Turners Crossing North Phase 1 Construction Plans         12743-1/2 N TURNERSVILLE RD           Turners Crossing North Phase 1 Construction Plans         12743-1/2 N TURNERSVILLE RD           Turners Crossing North Phase 1 Construction Plans         12743-1/2 N TURNERSVILLE RD           Turners Crossing North Phase 1 Construction Plans         12743-1/2 N TURNERSVILLE RD           Turners Crossing North Phase 1 Construction Plans         12743-1/2 N TURNERSVILLE RD           Turners Crossing North Phase 1 Construction P		1211 E OLTORF ST
TRI Office Complex         9225 FM 2244 RD           Tru by Hilton Arboretum         11603 JOLLYVILLE RD Bidg A           Tumbleweed Hill         7201 COLINA VISTA LOOP           Tumbling Gym         1501 BARNEY DR           Tumer's Crossing North Amenity Center         6410 TURNER FOREST AVE           Turner's Crossing Booster Pump Station         12743 N TURNERSVILLE RD           Turner's Crossing North Turnersville Road         12743 N TURNERSVILLE RD           Turners Crossing North - Phase 2 Construction Plans         12743-1/2 N TURNERSVILLE RD           Turners Crossing North Phase 1 Construction Plans         12743-1/2 N TURNERSVILLE RD           Turners Crossing North Phase 1 Construction Plans         12743-1/2 N TURNERSVILLE RD           Turners Crossing North Phase 1 Construction Plans         12743-1/2 N TURNERSVILLE RD           Turners Crossing North Phase 1 Construction Plans         12743-1/2 N TURNERSVILLE RD           Tuscany Park Tract 3         2401 FERGUSON LN           Tuscany Park Tract 4         9219 TUSCANY WAY           Yew Ovdrds Multifamily         6905 E RIVERSIDE DR           TX-12 100 MW Bess Power Plant         16253-1/2 CAMERON RD           TXDOT Campus Consolidation Project Offsite Wastewater Main         6232-1/2 E STASSNEY LN           TXI CALLAHAN II HAROLD GREEN RD         TESLA RD           TXI GILBERT HAROLD GREEN RD	,	7810 COULVER RD
Tru by Hilton Arboretum  Tumbleweed Hill  Toul COLINA VISTA LOOP  Tumbling Gym  1501 BARNEY DR  Turner's Crossing North Amenity Center  Turner's Crossing Booster Pump Station  12743 N TURNERSVILLE RD  Turner's Crossing North Turnersville Road  12743 N TURNERSVILLE RD  Turners Crossing North - Phase 2 Construction Plans  Turners Crossing North Offsite Utilities  12743-1/2 N TURNERSVILLE RD  Turners Crossing North Offsite Utilities  12743-1/2 N TURNERSVILLE RD  Turners Crossing North Phase 1 Construction Plans  Turners Crossing North Phase 1 Construction Plans  12743-1/2 N TURNERSVILLE RD  Turners Crossing North Phase 1 Construction Plans  12743-1/2 N TURNERSVILLE RD  Turners Crossing North Phase 1 Construction Plans  12743-1/2 N TURNERSVILLE RD  Turners Crossing North Phase 1 Construction Plans  12743-1/2 N TURNERSVILLE RD  Turners Crossing North Phase 1 Construction Plans  12743-1/2 N TURNERSVILLE RD  Turners Crossing North Phase 1 Construction Plans  12743-1/2 N TURNERSVILLE RD  Turners Crossing North Phase 1 Construction Plans  12743-1/2 N TURNERSVILLE RD  Turners Crossing North Phase 1 Construction Plans  12743-1/2 N TURNERSVILLE RD  12743-1/2 N TURNERSVI	TRG N Lamar	5629 N LAMAR BLVD
Tumbleweed Hill 7201 COLINA VISTA LOOP Tumbling Gym 1501 BARNEY DR Turner's Crossing - North Amenity Center 6410 TURNER FOREST AVE Turner's Crossing Booster Pump Station 12743 N TURNERSVILLE RD Turner's Crossing Morth Turnersville Road 12743 N TURNERSVILLE RD Turners Crossing North - Phase 2 Construction Plans 12743-1/2 N TURNERSVILLE RD Turners Crossing North Offsite Utilities 12743-1/2 N TURNERSVILLE RD Turners Crossing North Offsite Utilities 12743-1/2 N TURNERSVILLE RD Turners Crossing North Phase 1 Construction Plans 12743-1/2 N TURNERSVILLE RD Turners Crossing North Phase 1 Construction Plans 12743-1/2 N TURNERSVILLE RD Turners Crossing North Phase 1 Construction Plans 12743-1/2 N TURNERSVILLE RD Turners Crossing North Phase 1 Construction Plans 12743-1/2 N TURNERSVILLE RD Turners Crossing North Phase 1 Construction Plans 12743-1/2 N TURNERSVILLE RD Turners Crossing North Phase 1 Construction Plans 12743-1/2 N TURNERSVILLE RD Turners Crossing North Offsite Valle RD Turners Crossing North Offsite Valle RD Tuscany Park Tract 3 2401 FERGUSON LN Tuscany Park Tract 3 2401 FERGUSON LN Tuscany Park Tract 4 9219 TUSCANY WAY Two Worlds Multifamily 6905 E RIVERSIDE DR TX-12 100 MW Bess Power Plant 16253-1/2 CAMERON RD TX-12 100 MW Bess Power Plant 16253-1/2 CAMERON RD TXI CALLAHAN 12900 HAROLD GREEN RD 12900 TESLA RD TXI CALLAHAN 11 HAROLD GREEN RD 12900 TESLA RD TXI GILBERT HAROLD GREEN RD TESLA RD TXI GILBERT HAROLD GREEN RD TESLA RD TXI GILBERT II (WITHDRAWAL AND RESUBMITTAL) HAROLD GREEN RD TESLA RD TXI Hornsby Bend East 4501 N DUNLAP RD TXI Hornsby Bend East 4501 N DUNLAP RD TXI HOrnsby Bend East 4501 N DUNLAP RD TXI MCCETTA 1901 S FM 973 RD 1901 S FM 973 RD TXI MCKETTA 1901 S FM 973 RD 1901 S FM 973 RD TXI MIMMS 12601 FM 969 RD 12601 FSLA RD TXI MIMMS 12601 FSLA RD 115SLA RD TXI MIMMS 12601 FSLA RD 115SLA RD TXI MASHINGTON 4500 NORWOOD LN TXI ROO NORWOOD LN	TRI Office Complex	9225 FM 2244 RD
Tumbling Gym  Turner's Crossing - North Amenity Center  G410 TURNER FOREST AVE  Turner's Crossing Booster Pump Station  12743 N TURNERSVILLE RD  Turner's Crossing North Turnersville Road  12743 N TURNERSVILLE RD  Turners Crossing North - Phase 2 Construction Plans  Turners Crossing North - Phase 2 Construction Plans  Turners Crossing North Offsite Utilities  12743-1/2 N TURNERSVILLE RD  Turners Crossing North Phase 1 Construction Plans  12743-1/2 N TURNERSVILLE RD  Turners Crossing North Phase 1 Construction Plans  Tuscany Park Tract 3  2401 FERGUSON LN  Tuscany Park Tract 4  9219 TUSCANY WAY  Two Worlds Multifamily  6905 E RIVERSIDE DR  TX-12 100 MW Bess Power Plant  Tx12 100 MW Bess Power Plant  Tx12 100 Ferson RD  Tx12 CALLAHAN 12900 HAROLD GREEN RD  Tx13 CALLAHAN 11 HAROLD GREEN RD  Tx14 CALLAHAN II HAROLD GREEN RD  Tx15 GILBERT HAROLD GREEN RD  TX16 GILBERT HAROLD GREEN RD  TX16 GILBERT II (WITHDRAWAL AND RESUBMITTAL) HAROLD GREEN RD  TX17 Hornsby Bend East  TX1 Hornsby Bend West  910-1/2 S DUNLAP RD  TX1 MCCRUMMEN 13101 HAROLD GREEN RD  TX1 MCRETTA 1901 S FM 973 RD  12601 TESLA RD  TX1 MCRETTA 1901 S FM 973 RD  12601 TESLA RD  TX1 MCRETTA 1901 S FM 973 RD  12601 TESLA RD  TX1 MRMS 12601 FM 969 RD  TX1 PRENTICE-DEARING 12601 HAROLD GREEN RD  TX1 Sand and Gravel Operations - Webberville Site Plan Revision  18601 FM 969 RD  TX1 WASHINGTON 4500 NORWOOD LN  TX1- Rio Garfield Site Plan	Tru by Hilton Arboretum	11603 JOLLYVILLE RD Bldg A
Turner's Crossing - North Amenity Center  Turner's Crossing Booster Pump Station  12743 N TURNERSVILLE RD  Turner's Crossing North Turnersville Road  12743 N TURNERSVILLE RD  Turners Crossing North - Phase 2 Construction Plans  12743-1/2 N TURNERSVILLE RD  Turners Crossing North Offsite Utilities  12743-1/2 N TURNERSVILLE RD  Turners Crossing North Offsite Utilities  12743-1/2 N TURNERSVILLE RD  Turners Crossing North Phase 1 Construction Plans  12743-1/2 N TURNERSVILLE RD  Tuscany Park Tract 3  2401 FERGUSON LN  Tuscany Park Tract 4  9219 TUSCANY WAY  Two Worlds Multifamily  6905 E RIVERSIDE DR  TX-12 100 MW Bess Power Plant  TX-12 100 MW Bess Power Plant  TXI CALLAHAN 12900 HAROLD GREEN RD  TXI CALLAHAN 12900 HAROLD GREEN RD  TXI CALLAHAN II HAROLD GREEN RD  TXI GILBERT HAROLD GREEN RD  TXI GILBERT II (WITHDRAWAL AND RESUBMITTAL) HAROLD GREEN RD  TXI Hornsby Bend East  4501 N DUNLAP RD  TXI Hornsby Bend West  910-1/2 S DUNLAP RD  TXI MCCRUMMEN 13101 HAROLD GREEN RD  TXI MCCRUMMEN 13101 HAROLD GREEN RD  TXI MCCRUMMEN 13101 HAROLD GREEN RD  TXI MCKETTA 1901 S FM 973 RD  TXI MCKETTA 1901 S FM 973 RD  TXI MINMS 12601 FM 969 RD  TXI SAN TAROLD GREEN RD  TXI SAN TAROLD GREEN RD  TXI PRENTICE-DEARING 12601 HAROLD GREEN RD  TXI PRENTICE-DEARING 12601 HAROLD GREEN RD  TXI SAN TAROLD GREEN RD  TXI SAN TAROLD GREEN RD  TXI SAN TAROLD GREEN RD  12601 FM 969 RD  TXI PRENTICE-DEARING 12601 HAROLD GREEN RD  TXI SAN TAROLD GREEN RD  TXI SAN TAROLD GREEN RD  TXI PRENTICE-DEARING 12601 HAROLD GREEN RD  TXI SAN TAROLD GREEN RD  TXI SAN TAROLD GREEN RD  TXI WASHINGTON 4500 NORWOOD LN  TXI- Rio Garfield Site Plan	Tumbleweed Hill	7201 COLINA VISTA LOOP
Turner's Crossing Booster Pump Station  12743 N TURNERSVILLE RD  Turner's Crossing North Turnersville Road  12743 N TURNERSVILLE RD  Turners Crossing North - Phase 2 Construction Plans  12743-1/2 N TURNERSVILLE RD  Turners Crossing North Offsite Utilities  12743-1/2 N TURNERSVILLE RD  Turners Crossing North Offsite Utilities  12743-1/2 N TURNERSVILLE RD  Turners Crossing North Phase 1 Construction Plans  12743-1/2 N TURNERSVILLE RD  Turners Crossing North Phase 1 Construction Plans  12743-1/2 N TURNERSVILLE RD  Turners Crossing North Phase 1 Construction Plans  12743-1/2 N TURNERSVILLE RD  Tuscany Park Tract 3  2401 FERGUSON LN  9219 TUSCANY WAY  Two Worlds Multifamily  6905 E RIVERSIDE DR  TX-12 100 MW Bess Power Plant  16253-1/2 CAMERON RD  TXD CALLAHAN 12900 HAROLD GREEN RD  12900 TESLA RD  TXI CALLAHAN 12900 HAROLD GREEN RD  TXI GLIBERT HAROLD GREEN RD  TESLA RD  TXI GLIBERT HAROLD GREEN RD  TESLA RD  TXI GLIBERT II (WITHDRAWAL AND RESUBMITTAL) HAROLD GREEN RD  TXI Hornsby Bend East  4501 N DUNLAP RD  TXI Hornsby Bend West  910-1/2 S DUNLAP RD  TXI MCCRUMMEN 13101 HAROLD GREEN RD  13101 TESLA RD  TXI MCCRUMMEN 13101 HAROLD GREEN RD  13101 TESLA RD  TXI MCKETTA 1901 S FM 973 RD  1901 S FM 973 RD  1901 S FM 973 RD  TXI PRENTICE-DEARING 12601 HAROLD GREEN RD  TXI PRENTICE-DEARING 12601 HAROLD GREEN RD  TXI PRENTICE-DEARING 12601 HAROLD GREEN RD  TXI Sand and Gravel Operations - Webberville Site Plan Revision  18601 FM 969 RD  TXI WASHINGTON 4500 NORWOOD LN  TXI- Rio Garfield Site Plan	Tumbling Gym	1501 BARNEY DR
Turner's Crossing North Turnersville Road  Turners Crossing North - Phase 2 Construction Plans  Turners Crossing North Offsite Utilities  12743-1/2 N TURNERSVILLE RD  Turners Crossing North Offsite Utilities  12743-1/2 N TURNERSVILLE RD  Turners Crossing North Phase 1 Construction Plans  12743-1/2 N TURNERSVILLE RD  Turners Crossing North Phase 1 Construction Plans  12743-1/2 N TURNERSVILLE RD  Turners Crossing North Phase 1 Construction Plans  12743-1/2 N TURNERSVILLE RD  Turners Crossing North Phase 1 Construction Plans  12743-1/2 N TURNERSVILLE RD  12749-1/2 N TURNERSVILLE RD  12749-1/2 N TURNERSVILLE RD  12749-1/2 N TURNERSVILLE RD  12749-1/2 N TURNERSVILLE RD  12740-1/2	Turner's Crossing - North Amenity Center	6410 TURNER FOREST AVE
Turners Crossing North - Phase 2 Construction Plans  12743-1/2 N TURNERSVILLE RD  Turners Crossing North Offsite Utilities  12743-1/2 N TURNERSVILLE RD  Turners Crossing North Phase 1 Construction Plans  12743-1/2 N TURNERSVILLE RD  Tuscany Park Tract 3  2401 FERGUSON LN  Tuscany Park Tract 4  9219 TUSCANY WAY  Two Worlds Multifamily  6905 E RIVERSIDE DR  TX-12 100 MW Bess Power Plant  Tx-12 100 MW Bess Power Plant  Tx2 100 MW Bess Power Plant  Tx3 CALLAHAN 12900 HAROLD GREEN RD  Tx4 CALLAHAN 12900 HAROLD GREEN RD  Tx5 CALLAHAN 18 HAROLD GREEN RD  Tx6 CALLAHAN II HAROLD GREEN RD  Tx7 GILBERT II (WITHDRAWAL AND RESUBMITTAL) HAROLD GREEN RD  Tx8 GILBERT II (WITHDRAWAL AND RESUBMITTAL) HAROLD GREEN RD  Tx8 Hornsby Bend East  4501 N DUNLAP RD  TX1 MCCRUMMEN 13101 HAROLD GREEN RD  Tx8 MCCRUMMEN 13101 HAROLD GREEN RD  Tx8 MCCRUMMEN 13101 HAROLD GREEN RD  Tx8 MCKETTA 1901 S FM 973 RD  Tx8 MCKETTA 1901 S FM 973 RD  Tx8 MCKETTA 1901 S FM 969 RD  Tx8 PRENTICE-DEARING 12601 HAROLD GREEN RD  Tx8 Sand and Gravel Operations - Webberville Site Plan Revision  Tx8 NorwOOD LN  Tx8 RO SorwOOD LN  Tx8 RO SorwOOD LN	Turner's Crossing Booster Pump Station	12743 N TURNERSVILLE RD
Turners Crossing North Offsite Utilities  12743-1/2 N TURNERSVILLE RD  Turners Crossing North Phase 1 Construction Plans  12743-1/2 N TURNERSVILLE RD  Tuscany Park Tract 3  2401 FERGUSON LN  Tuscany Park Tract 4  9219 TUSCANY WAY  Two Worlds Multifamily  6905 E RIVERSIDE DR  TX-12 100 MW Bess Power Plant  16253-1/2 CAMERON RD  TXDOT Campus Consolidation Project Offsite Wastewater Main  6232-1/2 E STASSNEY LN  TXI CALLAHAN 12900 HAROLD GREEN RD  12900 TESLA RD  TXI GALLAHAN II HAROLD GREEN RD  TESLA RD  TXI GILBERT II (WITHDRAWAL AND RESUBMITTAL) HAROLD GREEN RD  TXI Hornsby Bend East  TXI Hornsby Bend West  910-1/2 S DUNLAP RD  TXI MCCRUMMEN 13101 HAROLD GREEN RD  TXI MCCRUMMEN 13101 HAROLD GREEN RD  TXI MCKETTA 1901 S FM 973 RD  TXI MIMMS 12601 FM 969 RD  TXI PRENTICE-DEARING 12601 HAROLD GREEN RD  TXI Sand and Gravel Operations - Webberville Site Plan Revision  TXI - Rio Garfield Site Plan  3605 NORWOOD LN	Turner's Crossing North Turnersville Road	12743 N TURNERSVILLE RD
Turners Crossing North Phase 1 Construction Plans  12743-1/2 N TURNERSVILLE RD  Tuscany Park Tract 3  2401 FERGUSON LN  Tuscany Park Tract 4  9219 TUSCANY WAY  Two Worlds Multifamily  6905 E RIVERSIDE DR  TX-12 100 MW Bess Power Plant  16253-1/2 CAMERON RD  TXDOT Campus Consolidation Project Offsite Wastewater Main  7XDOT Campus Consolidation Project Offsite Wastewater Main  7XI CALLAHAN 12900 HAROLD GREEN RD  12900 TESLA RD  TXI CALLAHAN II HAROLD GREEN RD  TESLA RD  TXI GILBERT HAROLD GREEN RD  TXI GILBERT II (WITHDRAWAL AND RESUBMITTAL) HAROLD GREEN RD  TXI Hornsby Bend East  TXI Hornsby Bend West  910-1/2 S DUNLAP RD  TXI MCCRUMMEN 13101 HAROLD GREEN RD  TXI MCCRUMMEN 13101 HAROLD GREEN RD  TXI MCKETTA 1901 S FM 973 RD  TXI MIMMS 12601 FM 969 RD  TXI PRENTICE-DEARING 12601 HAROLD GREEN RD  TXI Sand and Gravel Operations - Webberville Site Plan Revision  TXI WASHINGTON 4500 NORWOOD LN  TXI- Rio Garfield Site Plan  3605 NORWOOD LN	Turners Crossing North - Phase 2 Construction Plans	12743-1/2 N TURNERSVILLE RD
Tuscany Park Tract 3  2401 FERGUSON LN  Tuscany Park Tract 4  9219 TUSCANY WAY  Two Worlds Multifamily  6905 E RIVERSIDE DR  TX-12 100 MW Bess Power Plant  16253-1/2 CAMERON RD  TXDOT Campus Consolidation Project Offsite Wastewater Main  6232-1/2 E STASSNEY LN  TXI CALLAHAN 12900 HAROLD GREEN RD  12900 TESLA RD  TXI CALLAHAN II HAROLD GREEN RD  TESLA RD  TXI GILBERT HAROLD GREEN RD  TESLA RD  TXI GILBERT II (WITHDRAWAL AND RESUBMITTAL) HAROLD GREEN RD  TXI Hornsby Bend East  4501 N DUNLAP RD  TXI Hornsby Bend West  910-1/2 S DUNLAP RD  TXI MCCRUMMEN 13101 HAROLD GREEN RD  TXI MCCRUMMEN 13101 HAROLD GREEN RD  TXI MIMMS 12601 FM 969 RD  TXI PRENTICE-DEARING 12601 HAROLD GREEN RD  TXI Sand and Gravel Operations - Webberville Site Plan Revision  TXI WASHINGTON 4500 NORWOOD LN  TXI- Rio Garfield Site Plan	Turners Crossing North Offsite Utilities	12743-1/2 N TURNERSVILLE RD
Tuscany Park Tract 4  Two Worlds Multifamily  6905 E RIVERSIDE DR  TX-12 100 MW Bess Power Plant  TxDOT Campus Consolidation Project Offsite Wastewater Main  6232-1/2 E STASSNEY LN  TXI CALLAHAN 12900 HAROLD GREEN RD  TXI CALLAHAN II HAROLD GREEN RD  TXI GILBERT HAROLD GREEN RD  TXI GILBERT II (WITHDRAWAL AND RESUBMITTAL) HAROLD GREEN RD  TXI Hornsby Bend East  TXI Hornsby Bend West  TXI MCCRUMMEN 13101 HAROLD GREEN RD  TXI MCKETTA 1901 S FM 973 RD  TXI MIMMS 12601 FM 969 RD  TXI PRENTICE-DEARING 12601 HAROLD GREEN RD  TXI Sand and Gravel Operations - Webberville Site Plan Revision  TXI WASHINGTON 4500 NORWOOD LN  TXI- Rio Garfield Site Plan	Turners Crossing North Phase 1 Construction Plans	12743-1/2 N TURNERSVILLE RD
Two Worlds Multifamily  TX-12 100 MW Bess Power Plant  TX-12 100 MW Bess Power Plant  TXDOT Campus Consolidation Project Offsite Wastewater Main  TXDOT Campus Consolidation Project Offsite Wastewater Main  TXI CALLAHAN 12900 HAROLD GREEN RD  TXI CALLAHAN II HAROLD GREEN RD  TXI CALLAHAN II HAROLD GREEN RD  TXI GILBERT HAROLD GREEN RD  TXI GILBERT II (WITHDRAWAL AND RESUBMITTAL) HAROLD GREEN RD  TXI Hornsby Bend East  TXI Hornsby Bend West  910-1/2 S DUNLAP RD  TXI MCCRUMMEN 13101 HAROLD GREEN RD  TXI MCCRUMMEN 13101 HAROLD GREEN RD  TXI MIMMS 12601 FM 969 RD  TXI PRENTICE-DEARING 12601 HAROLD GREEN RD  TXI Sand and Gravel Operations - Webberville Site Plan Revision  TXI WASHINGTON 4500 NORWOOD LN  TXI- Rio Garfield Site Plan	Tuscany Park Tract 3	2401 FERGUSON LN
TX-12 100 MW Bess Power Plant  TxDOT Campus Consolidation Project Offsite Wastewater Main  Export Campus Consolidation Project Offsite Wastewater Main  Export Campus Consolidation Project Offsite Wastewater Main  Export Callahan 12900 Harold Green RD  Txl Callahan II Harold Green RD  Txl Callahan II Harold Green RD  Txl Gilbert Harold Green RD  Txl Gilbert II (Withdrawal And Resubmittal) Harold Green RD  Txl Hornsby Bend East  Txl Hornsby Bend West  Txl Hornsby Bend West  Txl McCrummen 13101 Harold Green RD  Txl McCrummen 13101 Harold Green RD  Txl McKetta 1901 S FM 973 RD  Txl Mimms 12601 FM 969 RD  Txl Prentice-Dearing 12601 Harold Green RD  Txl Sand and Gravel Operations - Webberville Site Plan Revision  Txl Mashington 4500 Norwood Ln  Txl-Rio Garfield Site Plan	Tuscany Park Tract 4	9219 TUSCANY WAY
TXDOT Campus Consolidation Project Offsite Wastewater Main  TXI CALLAHAN 12900 HAROLD GREEN RD  TXI CALLAHAN II HAROLD GREEN RD  TXI GILBERT HAROLD GREEN RD  TXI GILBERT II (WITHDRAWAL AND RESUBMITTAL) HAROLD GREEN RD  TXI Hornsby Bend East  TXI Hornsby Bend West  TXI Hornsby Bend West  TXI MCCRUMMEN 13101 HAROLD GREEN RD  TXI MCKETTA 1901 S FM 973 RD  TXI MIMMS 12601 FM 969 RD  TXI PRENTICE-DEARING 12601 HAROLD GREEN RD  TXI Sand and Gravel Operations - Webberville Site Plan Revision  TXI WASHINGTON 4500 NORWOOD LN  TXI-Rio Garfield Site Plan	Two Worlds Multifamily	6905 E RIVERSIDE DR
TXI CALLAHAN 12900 HAROLD GREEN RD  TXI CALLAHAN II HAROLD GREEN RD  TXI GILBERT HAROLD GREEN RD  TXI GILBERT II (WITHDRAWAL AND RESUBMITTAL) HAROLD GREEN RD  TXI Hornsby Bend East  TXI Hornsby Bend West  TXI HORNSBY Bend West  TXI MCCRUMMEN 13101 HAROLD GREEN RD  TXI MCKETTA 1901 S FM 973 RD  TXI MIMMS 12601 FM 969 RD  TXI PRENTICE-DEARING 12601 HAROLD GREEN RD  TXI Sand and Gravel Operations - Webberville Site Plan Revision  TXI WASHINGTON 4500 NORWOOD LN  TXI-Rio Garfield Site Plan	TX-12 100 MW Bess Power Plant	16253-1/2 CAMERON RD
TXI CALLAHAN II HAROLD GREEN RD  TXI GILBERT HAROLD GREEN RD  TXI GILBERT II (WITHDRAWAL AND RESUBMITTAL) HAROLD GREEN RD  TXI Hornsby Bend East  TXI Hornsby Bend West  TXI HORDSY BEND  TXI MCCRUMMEN 13101 HAROLD GREEN RD  TXI MCCRUMMEN 13101 HAROLD GREEN RD  TXI MCKETTA 1901 S FM 973 RD  TXI MIMMS 12601 FM 969 RD  TXI PRENTICE-DEARING 12601 HAROLD GREEN RD  TXI Sand and Gravel Operations - Webberville Site Plan Revision  TXI WASHINGTON 4500 NORWOOD LN  TXI-Rio Garfield Site Plan  TXI-Rio Garfield Site Plan	TxDOT Campus Consolidation Project Offsite Wastewater Main	
TXI GILBERT HAROLD GREEN RD  TXI GILBERT II (WITHDRAWAL AND RESUBMITTAL) HAROLD GREEN RD  TXI Hornsby Bend East  TXI Hornsby Bend West  TXI HORNSBY BEND  TXI MCCRUMMEN 13101 HAROLD GREEN RD  TXI MCCRUMMEN 13101 HAROLD GREEN RD  TXI MCKETTA 1901 S FM 973 RD  TXI MIMMS 12601 FM 969 RD  TXI PRENTICE-DEARING 12601 HAROLD GREEN RD  TXI Sand and Gravel Operations - Webberville Site Plan Revision  TXI WASHINGTON 4500 NORWOOD LN  TXI-Rio Garfield Site Plan  TXI-Rio Garfield Site Plan	TXI CALLAHAN 12900 HAROLD GREEN RD	12900 TESLA RD
TXI GILBERT II (WITHDRAWAL AND RESUBMITTAL) HAROLD GREEN RD  TXI Hornsby Bend East  4501 N DUNLAP RD  TXI Hornsby Bend West  910-1/2 S DUNLAP RD  TXI MCCRUMMEN 13101 HAROLD GREEN RD  13101 TESLA RD  TXI MCKETTA 1901 S FM 973 RD  1901 S FM 973 RD  TXI MIMMS 12601 FM 969 RD  12601 FM 969 RD  TXI PRENTICE-DEARING 12601 HAROLD GREEN RD  TXI Sand and Gravel Operations - Webberville Site Plan Revision  TXI WASHINGTON 4500 NORWOOD LN  TXI- Rio Garfield Site Plan  3605 NORWOOD LN	TXI CALLAHAN II HAROLD GREEN RD	TESLA RD
TXI Hornsby Bend East  TXI Hornsby Bend West  TXI Hornsby Bend West  910-1/2 S DUNLAP RD  TXI MCCRUMMEN 13101 HAROLD GREEN RD  13101 TESLA RD  TXI MCKETTA 1901 S FM 973 RD  1901 S FM 973 RD  12601 FM 969 RD  TXI MIMMS 12601 FM 969 RD  TXI PRENTICE-DEARING 12601 HAROLD GREEN RD  TXI Sand and Gravel Operations - Webberville Site Plan Revision  TXI WASHINGTON 4500 NORWOOD LN  TXI- Rio Garfield Site Plan  4500 NORWOOD LN	TXI GILBERT HAROLD GREEN RD	TESLA RD
TXI Hornsby Bend West       910-1/2 S DUNLAP RD         TXI MCCRUMMEN 13101 HAROLD GREEN RD       13101 TESLA RD         TXI MCKETTA 1901 S FM 973 RD       1901 S FM 973 RD         TXI MIMMS 12601 FM 969 RD       12601 FM 969 RD         TXI PRENTICE-DEARING 12601 HAROLD GREEN RD       12601 TESLA RD         TXI Sand and Gravel Operations - Webberville Site Plan Revision       18601 FM 969 RD         TXI WASHINGTON 4500 NORWOOD LN       4500 NORWOOD LN         TXI- Rio Garfield Site Plan       3605 NORWOOD LN	TXI GILBERT II (WITHDRAWAL AND RESUBMITTAL) HAROLD GREEN RD	TESLA RD
TXI MCCRUMMEN 13101 HAROLD GREEN RD  TXI MCKETTA 1901 S FM 973 RD  1901 S FM 973 RD  12601 FM 969 RD  TXI PRENTICE-DEARING 12601 HAROLD GREEN RD  TXI Sand and Gravel Operations - Webberville Site Plan Revision  TXI WASHINGTON 4500 NORWOOD LN  TXI-Rio Garfield Site Plan  13101 TESLA RD  12601 FM 969 RD  12601 TESLA RD  4500 NORWOOD LN  3605 NORWOOD LN	TXI Hornsby Bend East	4501 N DUNLAP RD
TXI MCKETTA 1901 S FM 973 RD  TXI MIMMS 12601 FM 969 RD  TXI PRENTICE-DEARING 12601 HAROLD GREEN RD  TXI Sand and Gravel Operations - Webberville Site Plan Revision  TXI WASHINGTON 4500 NORWOOD LN  TXI-Rio Garfield Site Plan  1901 S FM 973 RD  12601 FM 969 RD  12601 TESLA RD  4500 NORWOOD LN  3605 NORWOOD LN	TXI Hornsby Bend West	910-1/2 S DUNLAP RD
TXI MIMMS 12601 FM 969 RD  TXI PRENTICE-DEARING 12601 HAROLD GREEN RD  12601 TESLA RD  TXI Sand and Gravel Operations - Webberville Site Plan Revision  TXI WASHINGTON 4500 NORWOOD LN  TXI-Rio Garfield Site Plan  3605 NORWOOD LN	TXI MCCRUMMEN 13101 HAROLD GREEN RD	13101 TESLA RD
TXI PRENTICE-DEARING 12601 HAROLD GREEN RD 12601 TESLA RD  TXI Sand and Gravel Operations - Webberville Site Plan Revision 18601 FM 969 RD  TXI WASHINGTON 4500 NORWOOD LN 4500 NORWOOD LN  TXI- Rio Garfield Site Plan 3605 NORWOOD LN	TXI MCKETTA 1901 S FM 973 RD	1901 S FM 973 RD
TXI Sand and Gravel Operations - Webberville Site Plan Revision  18601 FM 969 RD  TXI WASHINGTON 4500 NORWOOD LN  TXI- Rio Garfield Site Plan  3605 NORWOOD LN	TXI MIMMS 12601 FM 969 RD	12601 FM 969 RD
TXI WASHINGTON 4500 NORWOOD LN  TXI- Rio Garfield Site Plan  4500 NORWOOD LN  3605 NORWOOD LN	TXI PRENTICE-DEARING 12601 HAROLD GREEN RD	12601 TESLA RD
TXI- Rio Garfield Site Plan 3605 NORWOOD LN	TXI Sand and Gravel Operations - Webberville Site Plan Revision	18601 FM 969 RD
	TXI WASHINGTON 4500 NORWOOD LN	4500 NORWOOD LN
Ullrich Low Service Pump Station Electrical Feed Renewal 3602-1/2 REDBUD TRL Unit C	TXI- Rio Garfield Site Plan	3605 NORWOOD LN
•	Ullrich Low Service Pump Station Electrical Feed Renewal	3602-1/2 REDBUD TRL Unit C

### **V. List of Construction Sites FY22**

OLTON BLUFF SPRINGS RD
OYOLA LN
CORDIA AVE
MON AVE
WARD LN
ESQUICENTENNIAL BLVD
EY VIEW RD
V US 290 HWY SVRD EB
INNEY FALLS PKWY
GHT RANCH RD
A AVE
RMER LN
CARPMENT BLVD
AGBY DR
UVAL RD
TORF ST
RWILDE BLVD
ERWILDE BLVD
OGA AVE
1620 RD
GRANDE ST
FRIC BLVD
GARZA LN
FON SPRINGS RD
TA PARKE DR
OLD CT
FM 969 RD
SLOPE DR
NUE D
OTH ST
VER ST
290 HWY SVRD WB
_N
69 RD
AMAR BLVD
STST
ETTY COOK DR
HAPPELL LN
620 RD
ATHERLY DR
TH LAKESHORE BLVD
H ST
1325 RD
BERVILLE RD
BERVILLE RD
LLS BRANCH PKWY Bldg 1
1 35 SVRD SB
/ MARY ST
W SH 71
T GATE BLVD

### **V. List of Construction Sites FY22**

Westgate Retail Building (with/resub of (sp-2016-0312c)	8801 WEST GATE BLVD
Westminster Expansion	4300 BULL CREEK RD
Westminster Presbyterian Church	3208 EXPOSITION BLVD
Whisper Valley Community Center(with/resub of SP-2015-0124C)	N FM 973 RD
Whisper Valley, Village 1	N FM 973 RD
Whisper Valley, Village 1 - Phase 2	E BRAKER LN
Whisper Valley, Village 1 - Phase 3 Construction Plans	9501 N FM 973 RD
Whisper Valley, Village 1 - Phase 4 Construction Plans	9501 N FM 973 RD
WhiteWater Car Wash - Parmer	1901 E PARMER LN
Wilder	4802 S CONGRESS AVE
Wildhorse Flats	10525 WILDHORSE RANCH TRL
Wildhorse Ranch Amenity Center	10000 WILDHORSE RANCH TRL
Wildhorse Ranch Amenity Center Subdivision Construction Plans	10000 WILDHORSE RANCH TRL
William Cannon Drive Phase 2 Utility Adjustment	7921-1/2 E WILLIAM CANNON DR
Windsor Park Towers	6007 N IH 35 SVRD NB
Windsor Village	5900 WESTMINSTER DR
WJE Office Expansion	9511 NORTH LAKE CREEK PKWY
Wolf Corner Phase II	8103 WOLF LN
Woodbridge Subdivision	5306 SAMUEL HUSTON AVE
Woodland Greens Multifamily	11214 N FM 620 RD
Woodland Park Development	2209 WOODLAND AVE
Woodrow Studios	6800 WOODROW AVE
WPD-Boggy Creek erosion control structure & bank stabilization-UCC-200326-10-01	6600-6813 SHELTON RD
WPD-East Bouldin Creek□ Bank Stabilization-UCC-191024-02-02	2607 STACY LN
WPD-Fort Branch Creek Delores Tributary Waste Removal Stream Restoration- UCC-201107-04-02	5106 DELORES AVE
WPD-LKA Meredith Street Storm Drain, water & wastewater Improvements	3606-3615 CHERRY LN
WPD-MLK TOD Stormwater Conveyance Improvements	2800-2808 E MARTIN LUTHER KING JR BLVD
WPD-MLK TOD Stormwater Conveyance Improvements Ph. 2	2700-2715 E MARTIN LUTHER KING JR BLVD
WPD-Williamson Creek & Bitter Creek Tributary Rehabilitation	6712-6715 BRANCHWOOD DR
X Space Group	4229 N FM 620 RD
Yager Flats Multifamily	4818 E YAGER LN
Yager Lane Offsite Utilities	5005 E PARMER LN
Yom Tract Subdivision (W/R C8-2017-0094.0B)	8016 W US 290 HWY
Zilker Metro Park - Maintenance Barn Replacement	2338 COLUMBUS DR
Zilker Studios	1508 S LAMAR BLVD
Zilker Train Track Renovation Project	2100 LOU NEFF RD
Zion Rest Missionary Baptist Church	3341 PAISANO TRL

## g. MCM 7: Public Education and Outreach/Public Involvement and Participation

#### i. Public Education and Outreach

The public education and awareness efforts of the City of Austin encompass a wide variety of water quality-related programs. Watershed Protection, Austin Resource Recovery, and Austin Water each have programs that provide water quality and pollution prevention education to citizens in the Austin area.

#### Austin Water (AW)

#### Status of Implementation and Compliance

AW's customer outreach programs are geared at protecting the City's sanitary sewer system by promoting the proper disposal of commercial and residential fats, oil and grease (FOG) and appropriate discarding of items that are frequently flushed down the toilet but should not be, like disposable wipes and unused pharmaceuticals.

During the reporting period, the following activities were accomplished:

	MCM 7 Public Education and Outreach FY22				
Activity/BMP	Quantifiable Target	Achievement	Completion	Department	
Public Outreach-	4 outreach	8 outreach events	September	AW	
Stop the Blob!	events/year	conducted	30, 2022		
Social Media	Quarterly post on	At least one (1) social	September	AW	
Campaign-Stop	AW social media   media posts quarterly   30, 2022				
the Blob!	14 total social media				
		posts			

During FY22, Austin Water continued to educate customers about proper disposal of FOG and the dangers of flushing items other than toilet paper using various outreach materials. Handouts and complimentary items to help properly dispose of FOG (collapsible funnels, can lids, pan scrapers, etc.) are provided at outreach events and included in outreach giveaways offered to apartment complexes following a SSO. All related handouts are located on the Austin Water website. Copies of all outreach materials are available upon request.

#### FOG focused outreach events during the reporting period:

Date	Event	Location	Visitors
11/14/2021	21st Annual Mighty Texas Dog Walk	Camp Mabry	400+
3/30/2022	City of Austin Health & Lifestyle Expo	Palmer Events Center	450
4/3/2022	ABC Kite Fest	Zilker Park	500+
4/6-7/2022	Texas Water Conference	Henry B. Gonzalez Convention	450
		Center (San Antonio)	
5/10-11/2022	TCEQ Trade Fair and Conference	Austin Convention Center	275
5/21/2022	Community Connections Resource Fair	Lyndon B. Johnson HS	125
6/18/2022	Soul Food Truck Festival	Huston-Tillotson University	125
8/12-14/2022	Austin Fall Home & Garden Show	Austin Convention Center	275





The AW Stop the Grease Blob webpage was updated several times in FY22, including reformatting for easier viewing, adding "Holiday FOG Tips" information, adding a photo gallery of pictures from community events and adding a "Community Outreach Events" calendar. As noted above, the Austin Water Stop the Grease Blob webpage includes links to the various FOG related outreach materials such as the residential Grease Blob handout and the one-page flyer on proper grease disposal for multi-family property managers to print for their residents.

Print, digital and radio advertisements related to the Austin Water FOG outreach program ran on several platforms during October and November 2021. The print advertisements were in the Community Impact paper, digital ads were on Community Impact, Audacy Inc., KUT, Sun Radio and Waterloo Media and radio spots were on KUT, Sun Radio, and Waterloo Media. In addition, in November 2021, Austin Water assisted the local CBS News with a piece on proper FOG disposal in time for holiday meal preparation (https://cbsaustin.com/news/local/why-you-should-never-dump-turkey-grease-down-the-drain).

Related to social media, the Austin Water Facebook, Twitter and Instagram accounts all saw an increase in followers during FY22. In FY22, there were 14 "Stop the Grease Blob" (including at least one post during each quarter of the FY) and 6 "Only Flush Toilet Paper" related posts on the social media platforms.

#### Watershed Protection Department (WPD)

#### Status of Implementation and Compliance

The public education and awareness efforts of WPD encompass a wide variety of elements to encourage and assist citizens to help protect water quality in the full purpose jurisdiction. WPD coordinates a multitude of programs to accomplish outreach and education. Some of these program goals include educating students within the Austin Independent School District, providing responsible gardening information and tips to residents and landscape professionals, providing information and tools to pet owners, and providing oil-change buckets to home mechanics.

During the reporting period, the following activities were accomplished:



### MCM 7 Public Education and Outreach FY22

Activity/BMP	Quantifiable Target	Achievement	Completion	Department
Elementary School: Earth Camp and Earth School	Offer Earth Camp or Earth School to 100% of AISD Elementary Schools each school year	Earth Camp or Earth School offered to 100% of AISD Elementary Schools	September 30, 2022	WPD
Storm Drain Marking	Support at least one storm drain marking event each quarter	45 storm drain marking events supported	September 30, 2022	WPD
Grow Green	Promote the website 4 times annually	8 promotions of the website	September 30, 2022	WPD
Scoop the Poop	Fulfill 100% of requests from the Parks and Recreation Department (PARD) for pet waste bags and dispensers	3,672,000 pet waste bags provided to PARD 123 pet waste bag dispensers provided to PARD	September 30, 2022	WPD
Scoop the Poop	Mail information to 25 pet-friendly business and 25 pet-friendly apartments	169 mailouts to pet-friendly businesses and 75 mailouts to pet-friendly apartments	September 30, 2022	WPD
East Austin Environmental Initiative	Participate in at least 2 community events each year	Participated in 4 community events	September 30, 2022	WPD
Shade Tree Mechanic	Provide educational information and free oil-change bucket to 100% of citizen requests	13 oil-change buckets provided to citizens	September 30, 2022	WPD
Pollution Hotline	5,000 online advertising interactions (community member clicks on web advertisement)	5,994 online advertising interactions	September 30 <sup>th</sup> , 2022	WPD
	Quarterly post on WPD social media	4 posts on WPD social media advertising the hotline	September 30 <sup>th</sup> , 2022	WPD

#### Additional details and accomplishments of the program

- Displayed prominent interpretive signage about the endangered Barton Springs and Austin Blind salamanders, hydrology of the Edwards Aquifer, the history of the springs, and the importance of stewardship at the main entries to Barton Springs Pool.
- Displayed signs (English/Spanish) at Eliza Spring, Sunken Gardens and Upper Barton
   Springs to raise awareness about endangered salamanders and restricted activities.
- Continued to provide materials such as an audio tour of Barton Springs Pool that citizens
  can stream on their phones, the "Who's swimming with you?" brochure in both English
  and Spanish, and Barton Springs salamander masks.
- Provided Grow Green landscaping education that includes a focus on reducing the use of landscaping chemicals by using integrated pest management techniques.
- Continued support for the Splash! groundwater education exhibit near Barton Springs.
- The Pollution Hotline was advertised on CapMetro bus wraps.



#### 8 Week Campaign:

(17) Bus Queens = 1,851,844 (estimated views)

(50) Paid Interiors = 238,000

(50) SAB Interiors = 238,000

CapMetro
Investment: \$15,500

#### Austin Resource Recovery (ARR)

#### Status of Implementation and Compliance

ARR implements education programs aimed to reduce the generation of litter and promote proper disposal of household hazardous waste. ARR advertises via social media, ARR's website, utility bill inserts, newspaper ads, etc. Programs encourage proper disposal of waste, recycling, and "smart" trash habits.

During the reporting period, the following activities were accomplished:

MCM 7 Public Education and Outreach FY22				
Activity/BMP	Quantifiable Target	Achievement	Completion	Department
Storm water education specific social media posts	12 social media posts focusing on proper disposal of plastic film, HHW and how to properly collect and set out leaves and yard trimmings.	66 social media posts	September 30, 2022	ARR
Inclusions in electronic newsletter (either as a feature or side bar item)	4 mentions in newsletter about proper disposal of plastic film, HHW, and collecting and setting out leaves and yard trimmings.	5 mentions in electronic newsletters	September 30, 2022	ARR

Campaigns promoting safe battery disposal and use of plastic bags were also completed.

#### ii. Public Involvement and Participation

#### Status of Implementation and Compliance

The City used to maintain a combination of co-sponsorships and contracts for different programs with Keep Austin Beautiful (KAB) Program, a 501(c) (3) non-profit organization. In 2021, the City changed to one contract in which different organizations compete for varying components.

During the reporting period, the following activities were accomplished:

MCM 7 Public Involvement and Participation FY22				
Activity/BMP	Quantifiable Target	Achievement	Completion	Department
Contract for projects and programs in the areas of cleanup, beautification, habitat and creek restoration, and education	Maintain 1 contract with external organizations	1 contract maintained by WPD with external organizations	September 30, 2022	WPD

#### Additional details and accomplishments of the program

- Creek Stewardship, part of the contract with external organizations, and executed by Keep Austin Beautiful (Adopt-A-Creek), executed 56 volunteer events mobilizing 714 volunteers engaged in creek cleanups (9,920 lb of trash removed).
- Clean Lady Brid Lake, part of the contract with external organizations, and executed by Keep Austin Beautiful, executed 12 volunteer events mobilizing 823 volunteers who removed 11,748 lb of trash from the lake.
- Clean Creek Campus, part of the contract with external organizations, and executed by Keep Austin Beautiful, engaged with 44 schools in Austin, teaching a total of 282 classes on creek health and stewardship, serving a total of 1,826 students.
- Floodplain Reforestation, part of the contract with external organizations, and executed by Tree Folks, planted 4.68 acres of City of Austin owned land with16,297 tree seedlings of 26 different native species as well as added 500 seeds of locally collected native tree seeds. This reforestation aims to increase tree canopy diversity and health in the Blackland Prairie ecoregion floodplain.

#### iii. Evaluation of the effectiveness of this MCM

It is difficult to directly measure the effectiveness of education through pollution reduction rates; however, it may be evaluated through the amount of people reached. The City has a variety of educational programs to ensure that communications reach a large number and a wide variety of citizens. Education programs reach people through social media posts, email newsletters,

websites with helpful information, printed information at garden centers, and in-person events such as conventions and school programs.

Along with ARR's numerous social media posts that reached thousands of people, they also participated in an Earth Day event where staff answered questions, collected used household batteries for recycling, and gave away kitchen compost collectors. ARR also hosted other battery recycling events around the City during FY22.

WPD reached 9,000 students through youth education and partnership programs. There were 5,994 online advertising interactions related to water pollution prevention, 802 storm drains marked by community members, 5,000 attendees recorded at outreach events, and 128,976 visitors to the growgreen.org website.

Austin Water had a total of approximately 2600 visitors at their booths during the events they participated in during FY22.

No changes to the SWMP related to MCM7 programs are being proposed at this time.

#### h. MCM 8: Monitoring, Evaluation, and Reporting

#### i. Dry Weather Screening

#### Status of Implementation and Compliance

The Dry Weather Screening Program aims to detect the presence of illicit connections and improper discharges to the MS4. The dry weather screening process targets outfalls in areas of the City where illicit discharges are more likely to occur based on historic pollutant data, while accounting for every watershed within COA jurisdiction. Selected target outfalls covering all areas of the MS4 are screened at least once during the permit term. WPD screens target outfalls for flow during dry weather periods (June – September and no rainfall in the previous 72 hours).

During the reporting period, the following activities were accomplished:

MCM 8 Monitoring Programs FY22  Dry Weather Screening					
Activity/BMP	Quantifiable Target	Achievement	Deadline	Department	
Dry Weather	Screen 135 outfalls 356 outfalls September WPD				
Screening		screened	30, 2022		

During the reporting period there were 4 outfalls found to have >1 gallon per minute, none were found to be illicit discharges.

#### ii. Wet Weather Screening

#### Status of Implementation and Compliance

WPD implements a program that uses a visual assessment to provide a post-storm event evaluation of the storm water runoff in the Austin area waterways. Each watershed monitoring site(s) will be screened at least once during the permit term. A visual assessment of storm water flow will be completed at each monitoring site within 36 hours of a storm event. For the purposes of this monitoring program, a storm event will be defined as any event with greater than 0.10 inches of rain.

During the reporting period, the following activities were accomplished:

	MCM 8 Maintenance Activities FY22 Wet Weather Screening				
Activity	Quantifiable Target	Achievement	Completion	Department	
Wet weather Monitoring	Conduct wet weather monitoring in 5 watersheds. If 5 monitoring events are not possible in one year due to drought or untimely rain events, monitoring events will be increased the following year.	7 wet weather monitoring events conducted	September 30, 2022	WPD	

#### iii. Industrial and High-Risk Monitoring Program

The City of Austin does not conduct industrial and high-risk monitoring at facilities and instead conducts inspections at permitted facilities maintaining either an NOI or NEC. Inspections will be conducted once per permit term to verify compliance with TXR050000. Please refer to MCM 5 for further information on the industrial inspection program.

#### iv. Wet Weather Characterization Program

The City of Austin implements Option 2 of the permit, Representative Rapid Bioassessment Monitoring. Option 2 requires storm event monitoring in permit Years 1 and 4 and the implementation of an approved rapid bioassessment monitoring program. The stormwater permit was renewed in August 2018 and stormwater monitoring commenced in Year 1 of the permit, October 1, 2018-September 30, 2019. Storm event monitoring was conducted during the reporting period, Year 4 of the permit.

#### Representative Monitoring

The Watershed Protection Department (WPD) implements the City's Representative Monitoring Program. The principal objectives in the effort to satisfy the representative monitoring requirements for Part IV.A.2 of the permit are to characterize not only the quality and quantity of stormwater discharges, but the effect these discharges may have on aquatic environments in

the Austin area. These objectives were met through the continued implementation of a monitoring program composed of traditional chemical water quality measures and biological integrity assessments.

Streams that receive stormwater discharges from Austin's MS4 have been selected to represent the variety and intensity of development pressures on Austin's surface water resources. Storm event monitoring is conducted at sites with USGS stations and at sites selected to characterize stormwater influences and flow during storm events. A minimum of four sites are sampled in Year 1 and Year 4 of the permit period. The composite samples are analyzed for nutrients, metals, field, and physical parameters. An overview of Austin area watersheds and the representative monitoring site locations is included in Figure 1.

#### **Stormwater Sampling Component**

The stormwater monitoring component of the program consists of four monitoring sites at outfalls located within four watersheds. Information about each monitoring location has been included in Table 1.

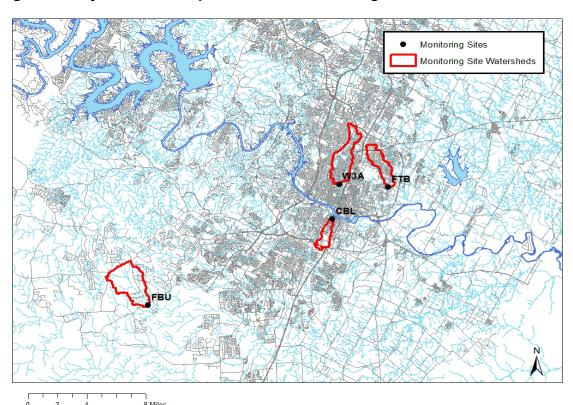


Figure 1. City of Austin Representative Monitoring Locations

**Table 1. Stormwater Monitoring Site Locations** 

Watershed	Site No.	Monitoring Site Location	Drainage Are (Acres)	a Land Use	Receiving Water Body (Segment No.)
Bear Creek			, ,	•	, , , , , , , , , , , , , , , , , , , ,
	001	Bear Creek @ FM 1826	3563	Undeveloped	1427
Waller Creek					•
	002	Waller Creek @ 23 <sup>rd</sup> St.	2524	Mixed Urban	1429
Fort Branch Creek					
	003	Fort Branch near Webberville Road	1600	Residential (Mixed Urban	1428
Blunn Creek					
	004	Blunn Creek near Little Stacey Park	786	Mixed Urban	1429

#### Sample Collection and Analysis

Stormwater monitoring consists of the collection of composite stormwater samples using automatic water quality samplers (Isco3700) and bubbler-type flow meters (generally ISCO 4200) at each outfall during storm events. The sample aliquots are collected for at least the first three hours of runoff or for the entire period of discharge if the duration is less than 3 hours. Sample aliquots are collected based on equal volumes of runoff. In addition to the composite sample, one grab sample is collected at each of the four outfalls during the first 2 hours of runoff of the same runoff event. The samples are taken to an EPA-approved water quality laboratory for analysis. Grab samples are tested for the parameters listed in Table 2. Stormwater monitoring staff record pH (S.U.) and temperature (°C) data from the grab samples prior to transporting the samples to the laboratory. All data was successfully entered into NetDMR (see Appendix F).

**Table 2. Grab Sample Parameters** 

PARAMETER	UNITS
Oil and Grease	mg/l
E.Coli	MPN/100ml
Hardness (as CaCO <sub>3</sub> )	mg/l

In addition to the event mean concentration data collected from laboratory analyses, the following information is collected for each sampled storm event:

- date and duration (hours);
- rainfall measurements or estimates (inches);
- duration (hours) between the storm event sampled and the end of the previous measurable (greater than 0.1" rainfall) storm event; and
- estimate of total volume (gallons) of the discharge sampled.

#### Rapid Bioassessment Component

(http://austintexas.gov/department/environmental-integrity-index)

The Environmental Integrity Index (EII) is the primary routine surface water monitoring program of the Watershed Protection Department (WPD) (COA1997) and is a critical piece of the WPD master planning process (COA 2001). WPD has implemented the EII as a tool to monitor and assess the ecological integrity and the degree of impairment of Austin's creek watersheds. In accordance with the approved rapid bioassessment monitoring program; the City of Austin performs EII studies on the following four watersheds on a semi-annual rotation: Barton Creek, Onion Creek, Walnut Creek, and Bull Creek. The WPD sampled the following Barton Springs Zone watersheds during the FY21 reporting period: Barton and Williamson creeks (See Table 5).

Sample sites within each watershed are selected for each defined sampling reach, with reaches representing contiguous areas of similar geomorphology and anthropogenic impacts. Each watershed is monitored for six index components: water quality, sediment quality, contact recreation, aesthetics, physical integrity, and aquatic life support. Water quality samples are collected quarterly, and data are collected for all other components once per sampling year.

Each of the six components are averaged by site to produce the overall EII score. The aquatic life support score integrates benthic macroinvertebrate data collected using Surber samplers and periphyton (diatoms) collected from rock scrapings.

EII scores are reported on 100-point basis and are associated with narrative score descriptions, see (Table 3).

**Table 3. Narrative Ell score descriptions** 

Narrative Score	Ell Score	e Range
Narrative Score	Lower	Upper
Excellent	89	100
Very Good	76	88
Good	64	75
Fair	51	63
Marginal	39	50
Poor	26	38
Bad	13	25
Very Bad	0	12

The EII narrative scores for all the EII watersheds sampled during the reporting period are found in Table 5. EII sampling was conducted in 23 watersheds see (Table 4). The watersheds which required EII sampling this reporting period (Bear, Little Barton, Little Bear, Onion and Slaughter Creeks) are highlighted in Table 4. Data and resulting analyses obtained from monitoring additional watersheds are included for informational purposes.

**Table 4.** Total EII scores by watershed for FY 21-22 EII component.

	Wa	atershed EII	Water	Sediment	Contact			Aquatic
Watershed		Score	Quality	Quality	Recreation	Aesthetics	Habitat	Life
Bull Creek	85	Very Good	74	71	87	92	91	94
Bee West	85	Very Good	64	89	90	90	86	89
Bear Creek	80	Very Good	63	78	66	88	90	94
Carson Creek	76	Very Good	56	90	58	84	78	88
Cottonmouth Creek	69	Good	52	84	52	79	76	73
Dry Creek East	66	Good	58	85	61	54	60	75
Dry Creek West	74	Good	60	69	63	88	84	83
Little Barton Creek	86	Very Good	64	87	95	94	89	88
Little Bear Creek	74	Good	64	84	58	84	78	77
Lake Creek	68	Good	63	81	61	74	76	50
Marble Creek	64	Good	50	83	46	61	72	74
North Fork Dry								
Creek	61	Fair	55	84	65	54	47	60
Onion Creek	84	Very Good	69	88	71	90	89	94
Rattan Creek	48	Marginal	62	0	64	60	56	0
Rinard Creek	76	Very Good	64	84	78	80	70	80
South Boggy Creek	66	Good	59	75	38	77	69	79
South Fork Dry								
Creek	67	Good	62	86	78	56	54	65
Slaughter Creek	75	Good	65	77	66	82	84	78
Taylor Slough North	74	Good	69	62	62	93	82	76
Taylor Slough South	60	Fair	44	74	25	93	70	57
West Bull Creek	83	Very Good	73	88	80	78	85	92
Eanes Creek	74	Good	56	62	74	87	80	84
Commons Ford Creek	75	Good	74	87	96	57	62	74

Current total EII watershed scores indicate that 20 of 23 watersheds scored "good" or better in total overall EII score in the FY22 reporting period.

#### Other Water Quality Monitoring

#### **Barton Springs Complex Sediment Monitoring**

WPD staff in FY16 completed a new monitoring program to evaluate the spatial and temporal extent of organochlorine and PAH contamination in multiple watersheds in Austin including Barton Creek and published these summary reports in FY17.

http://www.austintexas.gov/watershed protection/publications/document.cfm?id=276630 http://www.austintexas.gov/watershed protection/publications/document.cfm?id=283711

#### Barton Springs Complex Water Quality Monitoring - Biweekly Monitoring

During the reporting period, WPD staff monitored conventional water quality parameters, including physical parameters and nutrients, yielding a total of 12 samples from Barton Springs (see Appendix E).

#### <u>Barton Springs and Associated Springs – Semi-annual and Annual Monitoring</u>

An expanded list of water chemistry analytes was analyzed from Barton Springs on a quarterly basis. One sample for organic analytes and five samples for ions and metals were collected from Barton Springs in this reporting period. Organic analytes in water at Barton Springs were less than detection limits (see Appendix E).

#### **Barton Springs Continuous Monitoring**

A multi-probe data logger has been continually deployed at a spring-fed cave at the bottom of Barton Springs Pool. The units are serviced every three to four weeks for cleaning and recalibration. Field parameter and discharge data continues to be monitored by the United States Geological Survey (USGS) in cooperation with City of Austin staff on a 15-minute interval basis and is available real-time via the web.

(http://waterdata.usgs.gov/tx/nwis/dv?referred module=sw&site no=08155500).

Physical parameters including temperature, conductivity, dissolved oxygen, turbidity, and pH may be accessed real-time or as daily averages from the USGS website. The City maintains a contract with USGS. The long-term historic average is 62 ft<sup>3</sup>/s.

#### Critical Environmental Feature Protection

During the site development permit application process, WPD reviewed site plans for large-scale residential and commercial development to ensure that Critical Environmental Features (CEF's) are properly identified and buffered from development. WPD staff identified new CEF's during a review of approximately 1,111 site development permit applications. Approximately 271 acres of new protective buffers were established by WPD staff, bringing the cumulative citywide total to approximately 8,888 acres.

MCM 8 Monitoring Programs FY22 Water Quality and Biological Monitoring					
Activity/BMP	Quantifiable Target	Achievement	Completion	Department	
Comprehensive monitoring at Barton Springs and other associated spring outlets	Conduct one monitoring event	1 monitoring event(s) conducted	September 30, 2022	WPD	
Barton Springs Pool and Spring Monitoring	Conduct spring outlet and surface water sampling 1 time per month	12 spring outlet and surface water sampling events conducted	September 30, 2022	WPD	

#### v. Floatables Monitoring

Please refer to MCM1 of the Annual Report for information regarding the Floatables Monitoring program.

#### vi. Impaired Water Bodies and TMDL Requirements

#### Four Austin Streams

Walnut Creek, Waller Creek, Spicewood Tributary of Shoal Creek, Taylor Slough South

A TMDL was adopted and approved by the TCEQ and EPA in 2015 for 9 TMDLs in Four Austin Streams. The entire water bodies of each creek were included in the TMDL except for Waller Creek. Construction of the Waller Creek Flood Control Tunnel and associated redevelopment drastically changed the hydrodynamics of the lower portion of Waller Creek.

An Implementation Plan (I-Plan) was approved by the TCEQ and EPA in 2015 and the City of Austin participated in its implementation until its expiration in 2020. Stakeholders began meeting in June 2021 to work on the development of a new I-Plan. Local MS4 Operators that have jurisdictional areas along at least one of the creeks and interested stakeholders and community members engaged in developing strategies to reduce bacteria levels so that the creeks may be safe to use recreationally. The I-Plan was approved and published August 24, 2022.

During the reporting period, the following activities were accomplished in the 4 Streams TMDL areas:

#### Wastewater Infrastructure and OSSFs

B	OFAUS	
	7	
10	UNDED 1333	

## TMDL Measures - Four Streams FY22 Wastewater Infrastructure and OSSFs

Activity/BMP	Quantifiable Target	Achievement	Completion	Department
Respond to wastewater emergencies	Respond to overflow emergencies within 1 hour 95%* of the time.	379 Emergency response incidents. 93% of emergencies responded to within 1 hour	September 30, 2022	AW
Inspect City Owned Lift Stations	Inspect 100% of City lift stations	113 City Lift stations 100% inspected weekly	Weekly	AW
Investigation and Enforcement Actions (customer driven)	Respond to 100% of complaints or notices of potential violation	2 complaint investigations conducted, and 2 complaint notices received (100%)	September 30, 2022	AW
Investigation of illegal discharges (customer driven)	Respond to 100% of complaints or notices of potential violation	2 complaint investigations conducted, and 2 complaint notices received (100%)	September 30, 2022	AW

\*AW will always strive to maintain a 1-hour response time, 95% of the time; however, in the event of a shortage of multiple staff members, weather emergencies, or other unforeseen extenuating circumstances, it will be attained 90% of the time.

AW had major emergencies occurring simultaneously during the reporting period which made the 1-hour response time goal difficult to achieve.

#### **Animal Sources**

ST OF AUST	TMDL Measure	s – Four Stream	าร FY22		
COLVED IN	Animal Sources				
Activity/BMP	Quantifiable Target	Achievement	Completion	Department	
Scoop the Poop	Fulfill 100% of requests from the Parks and Recreation Department for pet waste bags and dispensers	3,672,000 pet waste bags provided to PARD 123 pet waste bag dispensers provided to PARD	September 30, 2022	WPD	
Scoop the Poop	Support one tabling event at Walnut Creek Metro Park which is an off-leash dog park	N/A	September 30, 2022	WPD	
Scoop the Poop	Check and maintain 1 kiosk at Walnut Creek Metro Park	N/A	September 30, 2022	WPD	
Scoop the Poop	Mail information to pet- friendly business and pet-friendly apartments	169 mailouts to pet- friendly businesses 75 mailouts to pet-	September 30, 2022	WPD	

WPD staff scheduled three tabling events at Walnut Creek Metro Park; however, all events were rained out. Walnut Creek programs (newly added to the 2022 approved SWMP) are planned for FY23.

friendly apartments

#### **Residential Education**

TMDL Measures – Four Streams FY22  Residential Education				
Activity/BMP	Quantifiable Target	Achievement	Completion	Department
Elementary School: Earth Camp and Earth School	Offer Earth Camp or Earth School to 100% of AISD Elementary Schools each school year	Earth Camp or Earth School offered to 100% of AISD Elementary Schools	September 30, annually	WPD
Public Outreach-Stop the Blob!	4 outreach events City-wide	8 outreach events conducted	September 30, annually	AW
Provide apartment complexes information related to Stop the Blob!	Offer to provide information (door hangers, flyers) about proper FOG disposal to each apartment complex that has a grease related SSO.	Handouts and items to help properly dispose of FOG were provided to apartments after an SSO	Within a month of confirmation of a grease related SSO.	AW

#### Illicit Discharge Detection and Elimination - Dry Weather Screening



## TMDL Measures – Four Streams FY22 *Illicit Discharges, Detection and Elimination*

Activity/BMP	Quantifiable Target	Achievement	Deadline	Department
Dry Weather	Screen 20 outfalls	81 outfalls	September	WPD
Screening		screened	30, 2022	

#### **Homeless Encampments**



## TMDL Measures – Four Streams\* FY22 Homeless Encampments

Activity/BMP	Quantifiable Target	Achievement	Completion	Department
Provide educational pamphlets to new individuals that are encountered	Provide 30 pamphlets	28 Pamphlets provided	September 30, 2022	WPD
Maintain portable toilets in the Walnut and Waller Creek Watersheds	Maintain 4 portable toilets in Walnut and/or Waller Creek Watersheds	2 portable toilets maintained	September 30, 2022, FY23	APH
WPD Project Manager Position	Fund 1 WPD full time employee for field responses related to homeless concerns.	Funded 1 WPD and 1 PARD full time employees related to homelessness concerns	Through September 30, 2022	WPD

<sup>\*</sup>These targets will be established Walnut Creek Waller and/or Waller Creek Watersheds. Significant homeless populations historically do not reside in Taylor Slough South or the Spicewood Tributary of Shoal Creek. Data also suggests that limited populations reside in the TMDL portion of Waller Creek.

The SWMP was not approved until August 25, 2022, leaving one month left in the reporting period. Two portable toilets were stationed in the Waller Creek Watershed; however, there was inadequate time to contract and station two others by the end of FY22 (September 30, 2022). Two portable toilets were, however, stationed in the Williamson Creek Watershed.

#### Gilleland Creek

A TMDL was adopted by the TCEQ in 2007 and approved by the EPA in 2009 for the Gilleland Creek Watershed due to concentrations of indicator bacteria exceeding the criteria used to evaluate attainment of contact recreation use. An I-Plan was approved by the TCEQ and EPA in 2011 and revised in 2017. The City of Austin has participated in its implementation since its inception.

During the reporting period, the following activities were accomplished:

#### **Residential Education**

TMDL Measures – Gilleland FY22  Residential Education				
Activity/BMP	Quantifiable Target	Achievement	Completion	Department
Public Outreach- Stop the Blob!	4 outreach events City-wide	8 outreach events conducted	September 30, 2022	AW
Provide multi- family household facilities informational materials related to Stop the Blob!	Offer to provide informational materials (door hangers, flyers, etc.) about proper FOG disposal to each multi-family household facility that has a grease related SSO.	Handouts and complimentary items to help properly dispose of FOG (collapsible funnels, can lids, pan scrapers, etc.) were provided at to apartment complexes following an SSO	Within a month of confirmation of a grease related SSO.	AW

#### Illicit Discharge Detection and Elimination

TMDL Measures – Gilleland Creek  Illicit Discharge Detection and Elimination  FY22				
Activity/BMP	Quantifiable Target	Achievement	Deadline	Department
Dry weather screening of outfalls with a diameter ≥36" in Gilleland Creek TMDL area (16 outfalls total)	20% (~3 outfalls) per year, until all outfalls have been screened once in the permit term	4 outfalls screened	September 30, 2022	WPD

#### **Wastewater Infrastructure and OSSFs**



## TMDL Measures – Gilleland Creek Wastewater Infrastructure and OSSFs FY22

Activity/BMP	Quantifiable Target	Achievement	Completion	Department
Respond to wastewater emergencies	Respond to overflow emergencies within 1 hour 95% of the time.	379 Emergency response incidents. 93%* of emergencies responded to within 1 hour	September 30, 2022	AW
Inspect City Owned Lift Stations	Inspect 100% of City lift stations	113 City Lift stations 100% inspected weekly	Weekly	AW
Investigation and Enforcement Actions (customer driven)	Respond to 100% of complaints or notices of potential violation	2 complaint investigations conducted, and 2 complaint notices received (100%)	September 30, 2022	AW
Investigation of illegal discharges (customer driven)	Respond to 100% of complaints or notices of potential violation	2 complaint investigations conducted, and 2 complaint notices received (100%)	September 30, 2022	AW

\*AW will always strive to maintain a 1-hour response time, 95% of the time; however, in the event of a shortage of multiple staff members, weather emergencies, or other unforeseen extenuating circumstances, it will be attained 90% of the time.

AW had major emergencies occurring simultaneously during the reporting period which made the 1-hour response time goal difficult to achieve.

#### Gilleland and Four Streams Watersheds



# TMDL Measures – All TMDL Watersheds Wastewater Infrastructure FY22

Activity/BMP	Quantifiable Target	Achievement	Completion	Department
MSI inspection pipes of lines 24" and larger in the CWQZ in Gilleland Creek, Spicewood Springs, Taylor Slough South, Waller Creek, and Walnut Creek.	129,000 linear feet	54,813 linear feet inspected in FY22 65,035 total linear feet inspected	By September 30 of 2024	AW
TV Inspection of the sewer pipes in the CWQZ in Gilleland Creek and Spicewood Springs	39,500 linear feet	30,875 linear feet inspected in FY22 56,064 total linear feet inspected	By September 30 of 2022	AW
TV Inspection of the sewer pipes in the CWQZ in Taylor Slough South and Waller Creek	21,500 linear feet	27,072 linear feet inspected in FY22 86,399 total linear feet inspected	By September 30 of 2023	AW
TV Inspection of the sewer pipes in the CWQZ in Walnut Creek	555,000 linear feet	163,517 linear feet inspected in FY22 252,951 total linear feet inspected	By September 30 of 2026	AW

#### **Benchmark Assessment**

The City utilizes the Waste Load Allocations (WLA) as identified in the two approved TMDLs, Four Austin Streams and Gilleland Creek. WLAs were determined for each sampling event and compared to the benchmark.

All events were below the benchmark values. No BMPs changes are being proposed.

#### Four Austin Streams

Waste Load Allocations (WLAsw) for Indicator Bacteria in Four Austin Streams

Assessment Unit	Site Name	Date	E COLI BACTERIA (MPN/100ML)	Flow (cfs)	WLA	Site Averag e (Billion MPN/da v)
1403J_01	Spicewood Tributary of Shoal	1/27/22	238	0.24	1.4	0.53
1403J_01	Spicewood Tributary of Shoal	3/29/22	72.3	0.05	0.09	
1403J_01	Spicewood Tributary of Shoal	9/28/22	95.9	0.04	0.09	
1403K_01	Taylor Slough South @ Reed Park	1/27/22	98.5	0.12	0.29	0.99
1403K_01	Taylor Slough South @ Reed Park	3/29/22	1120	0.08	2.19	
1403K_01	Taylor Slough South @ Reed Park	9/28/22	1990	0.01	0.49	
1429C_03	Waller Creek @ Shipe Park	1/27/22	2420	0.01	0.59	0.21
1429C_03	Waller Creek @ Shipe Park	3/29/22	120	0.01	0.03	
1429C_03	Waller Creek @ Shipe Park	9/28/22	27.5	0.001	0	
1429C_02	Waller Creek Upstream of 23rd Street	1/27/22	548	0.29	3.89	7.61
1429C_02	Waller Creek Upstream of 23rd Street	3/29/22	727	0.89	15.83	
1429C_02	Waller Creek Upstream of 23rd Street	9/28/22	579	0.22	3.12	
1428B_05	Walnut Creek @ MoPac/Loop 1	3/29/22	1	0.1	0	NA
1428B_041	Walnut Creek Downstream of IH35	3/28/22	116	1.87	5.31	NA

<sup>\*</sup>Some monitoring events were not included because there was no flow at the time of monitoring; therefore, a WLA could not be calculated.

#### Gilleland Creek

No samples were obtained in Gilleland Creek during the reporting period.

#### TMDL and Impaired Waterbodies Summary

City departments work together to prioritize sites for the clean-up of trash and debris associated with individuals experiencing homelessness. A contract maintained by WPD resulted in the removal of 167.4 tons of trash and debris. Additionally, another contract maintained by WPD resulted in the removal of 264,000 lbs of trash and debris from WPD assets. HEAL moved 220 individuals into shelter during FY22.

Projects were conducted in Waller and Walnut Creek watersheds to stabilize banks, reduce erosion, and improve the functioning of ponds. Further capital Improvement Projects have been funded and are in the planning phase along Waller and Walnut Creeks to advance missions to protect the community from flooding, erosion, and water pollution.



#### **Proposed SWMP Modifications**

The City of Austin will continue to monitor and assess the ecological integrity of watersheds through implementation of the Environmental Integrity Index (EII) program as it has in the past. The EII will continue to be a comprehensive base-line monitoring program that collects data on chemical, physical, and biological parameters to assess the integrity of Austin's urban watersheds in the context of less-impacted suburban and rural watersheds. However, the EII has recently evolved from a simple monitoring program to a mathematic model-based program fueled by the data collected over the past 25 years with extensive GIS data on the geophysical and anthropogenic characteristics of each watershed. This enables the City to greatly increase the spatial extent and resolution of assessments in addition to contextualizing the annual empirical bioassessment data. The annual data feedback loop will continue to improve the model while also identifying anthropogenic and/or climatic impacts specific to each watershed.

To address concerns regarding historic inequity, the City will shift from reporting data from the seven watersheds that are exclusively on the south and west sides of town to watersheds that are representative of all cardinal regions of town. Protocols for bioassessments (benthic macroinvertebrate and diatom community) will remain the same as in the past. Raw data for all watersheds will be retained in perpetuity in the City of Austin Watershed Resource Monitoring (WRM) database. Specific watersheds and frequency of sampling will change but will remain of same or increased quantity. These changes will be finalized following permit renewal.

No other changes to the SWMP related to MCM8 programs are being proposed at this time.

#### **APPENDIX A**

#### Water Quality Improvements, Degradations, and Progress Towards Measurable Goals or Measured Reduction in Pollutants

#### Water Quality Improvements

The City has seen encouraging trends in bacteria reductions in TMDL waterbodies over the last 5 years. Austin Water is implementing a scheduled inspection program in TDML areas. WPD conducts bacteria source isolation investigations in TMDL and other waterbodies to locate leaks. An investigation was conducted during the reporting period on Little Shoal Creek to isolate high bacteria levels. The Watershed Protection Department (WPD) is in the process of pursuing resolution on contamination source leads documented as a result of the investigation.



#### Water Quality Degradation

Trash in the City full purpose area has increased in recent years. Several departments have implemented programs and established contracts with external vendors to remove trash within their jurisdictional areas. A trash survey was conducted by WPD in FY22 to understand, quantify, and reduce litter and illegal dumping in aquatic resources. Although the study was not able to identify a single source or easy-to-implement solution, it has increased WPD's understanding and provided additional insight into strategies to address this problem.

#### Measurable Goals Progress

The City has continued to strive to meet and exceed measurable goals. This progress has been detailed in each MCM section within this report. Most goals were met or exceeded during the reporting period. The SWMP was approved with approximately one month left in the reporting period, therefore, not all goals were attainable in the short time frame. The City will continue striving to meet goals in FY23.

#### Measured Reductions in Pollutants

The City has implemented numerous programs to reduce pollutants in stormwater and improve water quality. The following displays measurements of the City's efforts to reduce pollutants during the FY22 reporting period:

- Collected 2,823 tons of dirt, leaves, and debris from roadways throughout the City.
- Collected 43,479 tons of yard trimmings and compost materials from residential bins.
- Collected 5,636 tons of residential brush and 8,454 tons of residential bulk materials.
- Removed approximately 3.69 tons of floatable trash/debris from 2 floatable booms.
- Removed approximately 29.65 tons of floatable trash and debris from Lady Bird Lake.
- Removed 51 tons of dead animals from roadways.
- Removed 418 tons of waste from City containers and illegally dumped waste from public areas.
- Properly disposed of approximately 1,908,540 pounds of household hazardous waste.
- Recycled 106,207 pounds of waste oil and 1,650 pounds of oil filters.
- Recycled 258,619 pounds of paint.
- Properly disposed of 42,180 pounds of corrosive materials.
- Properly disposed of 774,793 pounds of flammable materials. Recovered approximately 2,824,420 gallons and 283 cubic yards of pollutants during pollution investigations.

#### **APPENDIX B**

#### **Annual Expenditures & Assessment of Controls**

The City has compiled annual expenditure information for the FY22 reporting period from October 1, 2021 to September 30, 2022 and the proposed budget for the FY23 reporting period from October 1, 2022 to September 30, 2023. The table below is a breakdown of the major elements of the SWMP and reflects current operation budgets of City programs utilized to satisfy the City's TPDES MS4 stormwater permit requirements. The expenditure information may in some cases include expenses for activities not directly required by the permit.

Minimum Control Measure (MCM)	FY22	FY23
	Actual	Budget
MS4 Maintenance Activities	\$61,179,939	\$62,990,811
Post-Construction Storm Water Control Measures	\$7,807,621	\$10,426,818
Illicit Discharge Detection and Elimination	\$20,939,540	\$17,452,936
Pollution Prevention/Good Housekeeping for Municipal Operation	\$213,793	\$205,074
Industrial and High Risk Runoff	\$1,174,636	\$1,304,742
Construction Site Stormwater Runoff	\$3,405,208	\$3,032,728
Public Education and Outreach/Public Involvement and Participation	\$6,054,605	\$6,476,164
Monitoring Programs	\$1,940,407	\$2,013,703
Total Expenditures	\$102,715,749	\$102,255,594

No revisions to the assessment of controls or fiscal analysis reported in the permit application are necessary.

#### **APPENDIX C**

#### **NPDES & TPDES Notices and COA Inspection Summary**

Below is a summary of the number of Notices of Intent, Change, Termination, and Small Construction received from construction site operators and industrial facilities applying for NPDES and TPDES coverage for storm water discharges. The number of inspections conducted by the City of Austin at construction sites and industrial facilities during the reporting period has been included.

During the reporting period, the City received the following permit notices:

#### **TPDES Construction General Permit (CGP) TXR150000**

- 83 Notices of Intent
- 44 Notices of Termination
- 69 Construction Site Notices
- 21 Construction Site Notice Termination
- 20 Notices of Change

#### TPDES Multi-Sector General Permit (MSGP) TXR050000

- 0 Notices of Intent
- 0 No Exposure Certification

#### **TPDES General Permit TXG110000**

• 0 Notices of Intent

The WPD also maintains a database of industrial facilities in the City full purpose jurisdiction that have submitted Notices of Intent or No Exposure Certifications to the TCEQ. This information is obtained and updated by referring to TCEQ Central Registry and can be found in MCM5 of this report.

During the reporting period, the following amount of construction and industrial inspections were conducted by the City:

- 26,672 construction inspections at permitted development sites.
- 437 industrial inspections at facilities that store hazardous materials.
- 165 industrial inspections at facilities that may be contributing a substantial pollutant load to the MS4.

Date	Site Name	Medium	Parameter	Result	Unit	Method
5/3/22	Bear Creek	Benthic	ACARIFORMES (AQUATIC MITES)	3	Count	SURBER
	@ Bear Creek Pass	Macroinvertebrate				
5/3/22	Bear Creek	Benthic	ARGIA	12	Count	SURBER
5/5/22	@ Bear	Macroinvertebrate	ARGIA	12	Count	SURBER
	Creek Pass	iviacionivertebrate				
5/3/22	Bear Creek	Benthic	AURITROCHUS	1	Count	SURBER
3,3,22	@ Bear	Macroinvertebrate	, to time en es	1	Count	SOMBEN
	Creek Pass					
5/3/22	Bear Creek	Benthic	BAETODES	2	Count	SURBER
	@ Bear	Macroinvertebrate				
	Creek Pass					
5/3/22	Bear Creek	Benthic	BRECHMORHOGA MENDAX	1	Count	SURBER
	@ Bear	Macroinvertebrate		1		
	Creek Pass			1		
5/3/22	Bear Creek	Benthic	CALOPARYPHUS/EUPARYPHUS	3	Count	SURBER
	@ Bear	Macroinvertebrate		1		
	Creek Pass					
5/3/22	Bear Creek	Benthic	CAMELOBAETIDIUS	10	Count	SURBER
	@ Bear	Macroinvertebrate		1		
	Creek Pass			1		
5/3/22	Bear Creek	Benthic	CHEUMATOPSYCHE	38	Count	SURBER
	@ Bear	Macroinvertebrate				
	Creek Pass			1		
5/3/22	Bear Creek	Benthic	CHIMARRA	63	Count	SURBER
	@ Bear	Macroinvertebrate		1		
	Creek Pass			1	_	
5/3/22	Bear Creek	Benthic	CHIRONOMIDAE	8	Count	SURBER
	@ Bear	Macroinvertebrate		1		
F /0 /00	Creek Pass	D 11:	DAGWIELEA	1		CURSES
5/3/22	Bear Creek	Benthic	DASYHELEA	1	Count	SURBER
	@ Bear	Macroinvertebrate		1		
F /2 /22	Creek Pass	Donthio	DUCESHDAE	10	Courst	CHDDED
5/3/22	Bear Creek	Benthic Macroinvertebrate	DUGESIIDAE	10	Count	SURBER
	@ Bear	Macroinvertebrate		1		
5/3/22	Creek Pass Bear Creek	Benthic	FALLCEON QUILLERI	24	Count	SURBER
J  J  ZZ	@ Bear	Macroinvertebrate	I ALLOLON QUILLENI	24	Count	JONBER
	Creek Pass	iviacionivei tebrate		1		
5/3/22	Bear Creek	Benthic	HELISOMA	2	Count	SURBER
J, J, ZZ	@ Bear	Macroinvertebrate	1.22.001411.	-	Count	JONDEN
	Creek Pass	- Macroniver tebrate		1		
5/3/22	Bear Creek	Benthic	HETAERINA	2	Count	SURBER
-, -,	@ Bear	Macroinvertebrate		1		
	Creek Pass			1		
5/3/22	Bear Creek	Benthic	HEXACYLLOEPUS FERRUGINEUS	2	Count	SURBER
-, -, - <b>-</b>	@ Bear	Macroinvertebrate		1		
	Creek Pass			1		
5/3/22	Bear Creek	Benthic	HYALELLA	6	Count	SURBER
	@ Bear	Macroinvertebrate		1		
	Creek Pass			1		
5/3/22	Bear Creek	Benthic	HYDROPTILA	2	Count	SURBER
	@ Bear	Macroinvertebrate		1		
	Creek Pass			1		

5/3/22	Bear Creek @ Bear	Benthic Macroinvertebrate	LIODESSUS	1	Count	SURBER
5/3/22	Bear Creek  @ Bear  Creek Pass	Benthic Macroinvertebrate	LYMNAEA	1	Count	SURBER
5/3/22	Bear Creek  @ Bear  Creek Pass	Benthic Macroinvertebrate	MICROCYLLOEPUS PUSILLUS	11	Count	SURBER
5/3/22	Bear Creek @ Bear Creek Pass	Benthic Macroinvertebrate	SIMULIUM	18	Count	SURBER
5/3/22	Bear Creek @ Bear Creek Pass	Benthic Macroinvertebrate	STENELMIS	1	Count	SURBER
5/3/22	Bear Creek @ Bear Creek Pass	Benthic Macroinvertebrate	SURAGINA CONCINNA	1	Count	SURBER
5/3/22	Bear Creek @ Bear Creek Pass	Benthic Macroinvertebrate	SYMPETRUM VICINUM	1	Count	SURBER
5/3/22	Bear Creek @ Bear Creek Pass	Benthic Macroinvertebrate	TANYPODINAE	7	Count	SURBER
5/3/22	Bear Creek @ Bear Creek Pass	Benthic Macroinvertebrate	TRICORYTHODES	17	Count	SURBER
5/3/22	Bear Creek @ Bear Creek Pass	Diatom	ACHNANTHES PYRENAICUM	32	Count	VISUAL ASSESSMENT
5/3/22	Bear Creek @ Bear Creek Pass	Diatom	ACHNANTHIDIUM CALEDONICUM	15	Count	VISUAL ASSESSMENT
5/3/22	Bear Creek @ Bear Creek Pass	Diatom	ACHNANTHIDIUM MINUTISSIMUM	23	Count	VISUAL ASSESSMENT
5/3/22	Bear Creek @ Bear Creek Pass	Diatom	CALONEIS VENTRICOSA	2	Count	VISUAL ASSESSMENT
5/3/22	Bear Creek @ Bear Creek Pass	Diatom	COCCONEIS PEDICULUS	2	Count	VISUAL ASSESSMENT
5/3/22	Bear Creek @ Bear Creek Pass	Diatom	CYMBELLA LAEVIS	12	Count	VISUAL ASSESSMENT
5/3/22	Bear Creek @ Bear Creek Pass	Diatom	DELICATOPHYCUS DELICATULUS	147	Count	VISUAL ASSESSMENT
5/3/22	Bear Creek @ Bear Creek Pass	Diatom	DELICATOPHYCUS VERENAE	8	Count	VISUAL ASSESSMENT
5/3/22	Bear Creek @ Bear Creek Pass	Diatom	DENTICULA ELEGANS	4	Count	VISUAL ASSESSMENT
5/3/22	Bear Creek @ Bear Creek Pass	Diatom	DENTICULA KUETZINGII	43	Count	VISUAL ASSESSMENT

5/3/22	Bear Creek  @ Bear  Creek Pass	Diatom	DOROFEYUKEA KOTSCHYI	3	Count	VISUAL ASSESSMENT
5/3/22	Bear Creek  @ Bear Creek Pass	Diatom	ENCYONEMA EVERGLADIANUM	15	Count	VISUAL ASSESSMENT
5/3/22	Bear Creek  @ Bear  Creek Pass	Diatom	ENCYONEMA NORVEGICUM	2	Count	VISUAL ASSESSMENT
5/3/22	Bear Creek @ Bear Creek Pass	Diatom	EPITHEMIA GIBBA	4	Count	VISUAL ASSESSMENT
5/3/22	Bear Creek  @ Bear Creek Pass	Diatom	EUCOCCONEIS FLEXELLA	1	Count	VISUAL ASSESSMENT
5/3/22	Bear Creek  @ Bear Creek Pass	Diatom	EUNOTIA ARCUS	2	Count	VISUAL ASSESSMENT
5/3/22	Bear Creek  @ Bear Creek Pass	Diatom	FRAGILARIA CAPUCINA	4	Count	VISUAL ASSESSMENT
5/3/22	Bear Creek @ Bear Creek Pass	Diatom	FRAGILARIA TENERA	4	Count	VISUAL ASSESSMENT
5/3/22	Bear Creek @ Bear Creek Pass	Diatom	GOMPHONEMA CLAVATUM	4	Count	VISUAL ASSESSMENT
5/3/22	Bear Creek  @ Bear Creek Pass	Diatom	GOMPHONEMA LATERIPUNCTATUM	79	Count	VISUAL ASSESSMENT
5/3/22	Bear Creek  @ Bear Creek Pass	Diatom	GOMPHONEMA MINUTUM	2	Count	VISUAL ASSESSMENT
5/3/22	Bear Creek @ Bear Creek Pass	Diatom	GOMPHONEMA PARVULUM	2	Count	VISUAL ASSESSMENT
5/3/22	Bear Creek @ Bear Creek Pass	Diatom	GOMPHONEMA VIBRIO	2	Count	VISUAL ASSESSMENT
5/3/22	Bear Creek @ Bear Creek Pass	Diatom	HANTZSCHIA AMPHIOXYS	1	Count	VISUAL ASSESSMENT
5/3/22	Bear Creek  @ Bear Creek Pass	Diatom	NAVICULA RADIOSA	10	Count	VISUAL ASSESSMENT
5/3/22	Bear Creek @ Bear Creek Pass	Diatom	NITZSCHIA AMPHIBIA	18	Count	VISUAL ASSESSMENT
5/3/22	Bear Creek @ Bear Creek Pass	Diatom	SELLAPHORA STROEMII	4	Count	VISUAL ASSESSMENT
5/3/22	Bear Creek @ Bear Creek Pass	Diatom	ULNARIA ULNA	55	Count	VISUAL ASSESSMENT
5/10/22	Bear Creek @ Twin Creeks Road	Benthic Macroinvertebrate	ACARIFORMES (AQUATIC MITES)	7	Count	SURBER

5/10/22	Bear Creek @ Twin Creeks Road	Benthic Macroinvertebrate	ARGIA	7	Count	SURBER
5/10/22	Bear Creek @ Twin Creeks Road	Benthic Macroinvertebrate	CAENIS	2	Count	SURBER
5/10/22	Bear Creek @ Twin Creeks Road	Benthic Macroinvertebrate	CALOPARYPHUS/EUPARYPHUS	1	Count	SURBER
5/10/22	Bear Creek @ Twin Creeks Road	Benthic Macroinvertebrate	CERATOPOGONIDAE	1	Count	SURBER
5/10/22	Bear Creek @ Twin Creeks Road	Benthic Macroinvertebrate	CHEUMATOPSYCHE	9	Count	SURBER
5/10/22	Bear Creek @ Twin Creeks Road	Benthic Macroinvertebrate	CHIRONOMIDAE	15	Count	SURBER
5/10/22	Bear Creek @ Twin Creeks Road	Benthic Macroinvertebrate	CINCINNATIA INTEGRA	2	Count	SURBER
5/10/22	Bear Creek @ Twin Creeks Road	Benthic Macroinvertebrate	DUGESIIDAE	4	Count	SURBER
5/10/22	Bear Creek @ Twin Creeks Road	Benthic Macroinvertebrate	FALLCEON QUILLERI	10	Count	SURBER
5/10/22	Bear Creek @ Twin Creeks Road	Benthic Macroinvertebrate	GYRAULUS	1	Count	SURBER
5/10/22	Bear Creek @ Twin Creeks Road	Benthic Macroinvertebrate	HELISOMA	3	Count	SURBER
5/10/22	Bear Creek @ Twin Creeks Road	Benthic Macroinvertebrate	HETAERINA	1	Count	SURBER
5/10/22	Bear Creek @ Twin Creeks Road	Benthic Macroinvertebrate	HIRUDINIDA	1	Count	SURBER
5/10/22	Bear Creek @ Twin Creeks Road	Benthic Macroinvertebrate	HYALELLA	63	Count	SURBER
5/10/22	Bear Creek @ Twin	Benthic Macroinvertebrate	HYDROPTILA	12	Count	SURBER

	Creeks Road					
5/10/22	Bear Creek @ Twin Creeks Road	Benthic Macroinvertebrate	OECETIS	1	Count	SURBER
5/10/22	Bear Creek @ Twin Creeks Road	Benthic Macroinvertebrate	OLIGOCHAETA	2	Count	SURBER
5/10/22	Bear Creek @ Twin Creeks Road	Benthic Macroinvertebrate	OSTRACODA	1	Count	SURBER
5/10/22	Bear Creek @ Twin Creeks Road	Benthic Macroinvertebrate	PETROPHILA (MOTH)	2	Count	SURBER
5/10/22	Bear Creek @ Twin Creeks Road	Benthic Macroinvertebrate	PHYSELLA	6	Count	SURBER
5/10/22	Bear Creek @ Twin Creeks Road	Benthic Macroinvertebrate	PSEPHENUS TEXANUS	3	Count	SURBER
5/10/22	Bear Creek @ Twin Creeks Road	Benthic Macroinvertebrate	SISYRA VICARIA	1	Count	SURBER
5/10/22	Bear Creek @ Twin Creeks Road	Benthic Macroinvertebrate	STENELMIS	5	Count	SURBER
5/10/22	Bear Creek @ Twin Creeks Road	Benthic Macroinvertebrate	STENONEMA FEMORATUM	2	Count	SURBER
5/10/22	Bear Creek @ Twin Creeks Road	Benthic Macroinvertebrate	TANYPODINAE	4	Count	SURBER
5/10/22	Bear Creek @ Twin Creeks Road	Benthic Macroinvertebrate	TROPISTERNUS	2	Count	SURBER
5/10/22	Bear Creek @ Twin Creeks Road	Diatom	ACHNANTHES PYRENAICUM	1	Count	VISUAL ASSESSMENT
5/10/22	Bear Creek @ Twin Creeks Road	Diatom	ACHNANTHIDIUM CALEDONICUM	5	Count	VISUAL ASSESSMENT
5/10/22	Bear Creek @ Twin Creeks Road	Diatom	ACHNANTHIDIUM MINUTISSIMUM	233	Count	VISUAL ASSESSMENT

5/10/22	Bear Creek @ Twin Creeks Road	Diatom	AMPHORA INARIENSIS	8	Count	VISUAL ASSESSMENT
5/10/22	Bear Creek @ Twin Creeks Road	Diatom	AMPHORA OVALIS	2	Count	VISUAL ASSESSMENT
5/10/22	Bear Creek @ Twin Creeks Road	Diatom	AMPHORA PEDICULUS	7	Count	VISUAL ASSESSMENT
5/10/22	Bear Creek @ Twin Creeks Road	Diatom	CALONEIS VENTRICOSA	2	Count	VISUAL ASSESSMENT
5/10/22	Bear Creek @ Twin Creeks Road	Diatom	COCCONEIS LINEATA	3	Count	VISUAL ASSESSMENT
5/10/22	Bear Creek @ Twin Creeks Road	Diatom	COCCONEIS PEDICULUS	25	Count	VISUAL ASSESSMENT
5/10/22	Bear Creek @ Twin Creeks Road	Diatom	DELICATOPHYCUS DELICATULUS	1	Count	VISUAL ASSESSMENT
5/10/22	Bear Creek @ Twin Creeks Road	Diatom	DENTICULA KUETZINGII	60	Count	VISUAL ASSESSMENT
5/10/22	Bear Creek @ Twin Creeks Road	Diatom	ENCYONEMA EVERGLADIANUM	6	Count	VISUAL ASSESSMENT
5/10/22	Bear Creek @ Twin Creeks Road	Diatom	ENCYONEMA SILESIACUM	1	Count	VISUAL ASSESSMENT
5/10/22	Bear Creek @ Twin Creeks Road	Diatom	ENCYONOPSIS MICROCEPHALA	2	Count	VISUAL ASSESSMENT
5/10/22	Bear Creek @ Twin Creeks Road	Diatom	EPITHEMIA GIBBA	6	Count	VISUAL ASSESSMENT
5/10/22	Bear Creek @ Twin Creeks Road	Diatom	EPITHEMIA TURGIDA	9	Count	VISUAL ASSESSMENT
5/10/22	Bear Creek @ Twin Creeks Road	Diatom	EUNOTIA ARCUS	2	Count	VISUAL ASSESSMENT
5/10/22	Bear Creek @ Twin	Diatom	FRAGILARIA CAPUCINA	5	Count	VISUAL ASSESSMENT

	Creeks Road					
5/10/22	Bear Creek @ Twin Creeks Road	Diatom	GOMPHONEMA AFFINE	2	Count	VISUAL ASSESSMENT
5/10/22	Bear Creek @ Twin Creeks Road	Diatom	GOMPHONEMA LATERIPUNCTATUM	2	Count	VISUAL ASSESSMENT
5/10/22	Bear Creek @ Twin Creeks Road	Diatom	GOMPHONEMA PARVULUM	2	Count	VISUAL ASSESSMENT
5/10/22	Bear Creek @ Twin Creeks Road	Diatom	MASTOGLOIA LACUSTRIS	1	Count	VISUAL ASSESSMENT
5/10/22	Bear Creek @ Twin Creeks Road	Diatom	NAVICULA CRYPTOTENELLA	3	Count	VISUAL ASSESSMENT
5/10/22	Bear Creek @ Twin Creeks Road	Diatom	NAVICULA EIDRIGIANA	4	Count	VISUAL ASSESSMENT
5/10/22	Bear Creek @ Twin Creeks Road	Diatom	NAVICULA HINTZII	2	Count	VISUAL ASSESSMENT
5/10/22	Bear Creek @ Twin Creeks Road	Diatom	NAVICULA RADIOSA	2	Count	VISUAL ASSESSMENT
5/10/22	Bear Creek @ Twin Creeks Road	Diatom	NAVICULA TENELLOIDES	2	Count	VISUAL ASSESSMENT
5/10/22	Bear Creek @ Twin Creeks Road	Diatom	NITZSCHIA AMPHIBIA	10	Count	VISUAL ASSESSMENT
5/10/22	Bear Creek @ Twin Creeks Road	Diatom	NITZSCHIA AMPHIBIOIDES	3	Count	VISUAL ASSESSMENT
5/10/22	Bear Creek @ Twin Creeks Road	Diatom	NITZSCHIA LINEARIS	1	Count	VISUAL ASSESSMENT
5/10/22	Bear Creek @ Twin Creeks Road	Diatom	NITZSCHIA PERMINUTA	1	Count	VISUAL ASSESSMENT
5/10/22	Bear Creek @ Twin Creeks Road	Diatom	REIMERIA SINUATA	59	Count	VISUAL ASSESSMENT

5/10/22	Bear Creek @ Twin Creeks Road	Diatom	ULNARIA ACUS	1	Count	VISUAL ASSESSMENT
5/10/22	Bear Creek @ Twin Creeks Road	Diatom	ULNARIA ULNA	27	Count	VISUAL ASSESSMENT
5/5/22	Onion @ Hudson Tract	Benthic Macroinvertebrate	ACARIFORMES (AQUATIC MITES)	2	Count	SURBER
5/5/22	Onion @ Hudson Tract	Benthic Macroinvertebrate	AMBRYSUS	8	Count	SURBER
5/5/22	Onion @ Hudson Tract	Benthic Macroinvertebrate	ARGIA	29	Count	SURBER
5/5/22	Onion @ Hudson Tract	Benthic Macroinvertebrate	BEROSUS	1	Count	SURBER
5/5/22	Onion @ Hudson Tract	Benthic Macroinvertebrate	BEZZIA / PALPOMYIA	3	Count	SURBER
5/5/22	Onion @ Hudson Tract	Benthic Macroinvertebrate	CERATOPOGON	2	Count	SURBER
5/5/22	Onion @ Hudson Tract	Benthic Macroinvertebrate	CHEUMATOPSYCHE	67	Count	SURBER
5/5/22	Onion @ Hudson Tract	Benthic Macroinvertebrate	CHIMARRA	19	Count	SURBER
5/5/22	Onion @ Hudson Tract	Benthic Macroinvertebrate	CHIRONOMIDAE	14	Count	SURBER
5/5/22	Onion @ Hudson Tract	Benthic Macroinvertebrate	CORYDALUS CORNUTUS	1	Count	SURBER
5/5/22	Onion @ Hudson Tract	Benthic Macroinvertebrate	DASYHELEA	1	Count	SURBER
5/5/22	Onion @ Hudson Tract	Benthic Macroinvertebrate	ERPETOGOMPHUS	23	Count	SURBER
5/5/22	Onion @ Hudson Tract	Benthic Macroinvertebrate	FALLCEON QUILLERI	5	Count	SURBER
5/5/22	Onion @ Hudson Tract	Benthic Macroinvertebrate	HETAERINA	5	Count	SURBER
5/5/22	Onion @ Hudson Tract	Benthic Macroinvertebrate	HEXACYLLOEPUS FERRUGINEUS	6	Count	SURBER
5/5/22	Onion @ Hudson Tract	Benthic Macroinvertebrate	HYALELLA	5	Count	SURBER

5/5/22	Onion @ Hudson	Benthic Macroinvertebrate	ITHYTRICHIA CLAVATA	1	Count	SURBER
5/5/22	Tract Onion @ Hudson	Benthic Macroinvertebrate	LYMNAEA	1	Count	SURBER
5/5/22	Onion @ Hudson Tract	Benthic Macroinvertebrate	MICROCYLLOEPUS PUSILLUS	8	Count	SURBER
5/5/22	Onion @ Hudson Tract	Benthic Macroinvertebrate	OECETIS	1	Count	SURBER
5/5/22	Onion @ Hudson Tract	Benthic Macroinvertebrate	OLIGOCHAETA	1	Count	SURBER
5/5/22	Onion @ Hudson Tract	Benthic Macroinvertebrate	PHYSELLA	16	Count	SURBER
5/5/22	Onion @ Hudson Tract	Benthic Macroinvertebrate	PROBEZZIA	1	Count	SURBER
5/5/22	Onion @ Hudson Tract	Benthic Macroinvertebrate	RHAGOVELIA	5	Count	SURBER
5/5/22	Onion @ Hudson Tract	Benthic Macroinvertebrate	SIMULIUM	1	Count	SURBER
5/5/22	Onion @ Hudson Tract	Benthic Macroinvertebrate	STENONEMA FEMORATUM	9	Count	SURBER
5/5/22	Onion @ Hudson Tract	Benthic Macroinvertebrate	TABANUS WHITNEYOMYIA ATYLOTUS COMPLEX	1	Count	SURBER
5/5/22	Onion @ Hudson Tract	Benthic Macroinvertebrate	TANYPODINAE	4	Count	SURBER
5/5/22	Onion @ Hudson Tract	Benthic Macroinvertebrate	TRICORYTHODES	2	Count	SURBER
5/5/22	Onion @ Hudson Tract	Diatom	ACHNANTHIDIUM CALEDONICUM	9	Count	VISUAL ASSESSMENT
5/5/22	Onion @ Hudson Tract	Diatom	ACHNANTHIDIUM MINUTISSIMUM	59	Count	VISUAL ASSESSMENT
5/5/22	Onion @ Hudson Tract	Diatom	ADLAFIA BRYOPHILA	1	Count	VISUAL ASSESSMENT
5/5/22	Onion @ Hudson Tract	Diatom	AMPHORA INARIENSIS	2	Count	VISUAL ASSESSMENT
5/5/22	Onion @ Hudson	Diatom	AMPHORA PEDICULUS	2	Count	VISUAL ASSESSMENT
5/5/22	Tract Onion @ Hudson Tract	Diatom	BRACHYSIRA NEOEXILIS	2	Count	VISUAL ASSESSMENT

5/5/22	Onion @ Hudson	Diatom	BRACHYSIRA VITREA	2	Count	VISUAL ASSESSMENT
	Tract					
5/5/22	Onion @ Hudson Tract	Diatom	DELICATOPHYCUS DELICATULUS	165	Count	VISUAL ASSESSMENT
5/5/22	Onion @ Hudson Tract	Diatom	DENTICULA KUETZINGII	4	Count	VISUAL ASSESSMENT
5/5/22	Onion @ Hudson Tract	Diatom	ENCYONEMA EVERGLADIANUM	8	Count	VISUAL ASSESSMENT
5/5/22	Onion @ Hudson Tract	Diatom	ENCYONEMA SILESIACUM	6	Count	VISUAL ASSESSMENT
5/5/22	Onion @ Hudson Tract	Diatom	ENCYONOPSIS MICROCEPHALA	62	Count	VISUAL ASSESSMENT
5/5/22	Onion @ Hudson Tract	Diatom	EPITHEMIA ARGUS	4	Count	VISUAL ASSESSMENT
5/5/22	Onion @ Hudson Tract	Diatom	FRAGILARIA CAPUCINA	2	Count	VISUAL ASSESSMENT
5/5/22	Onion @ Hudson Tract	Diatom	GOMPHONEMA LATERIPUNCTATUM	27	Count	VISUAL ASSESSMENT
5/5/22	Onion @ Hudson Tract	Diatom	HALAMPHORA MONTANA	2	Count	VISUAL ASSESSMENT
5/5/22	Onion @ Hudson Tract	Diatom	MASTOGLOIA LACUSTRIS	21	Count	VISUAL ASSESSMENT
5/5/22	Onion @ Hudson Tract	Diatom	MASTOGLOIA SMITHII	6	Count	VISUAL ASSESSMENT
5/5/22	Onion @ Hudson Tract	Diatom	NAVICULA CRYPTOTENELLA	18	Count	VISUAL ASSESSMENT
5/5/22	Onion @ Hudson Tract	Diatom	NAVICULA RADIOSA	26	Count	VISUAL ASSESSMENT
5/5/22	Onion @ Hudson Tract	Diatom	NITZSCHIA AMPHIBIA	2	Count	VISUAL ASSESSMENT
5/5/22	Onion @ Hudson Tract	Diatom	NITZSCHIA AMPHIBIOIDES	9	Count	VISUAL ASSESSMENT
5/5/22	Onion @ Hudson Tract	Diatom	NITZSCHIA RECTA	1	Count	VISUAL ASSESSMENT
5/5/22	Onion @ Hudson Tract	Diatom	NITZSCHIA SERPENTIRAPHE	12	Count	VISUAL ASSESSMENT
5/5/22	Onion @ Hudson Tract	Diatom	PINNULARIA DIVERGENTISSIMA	4	Count	VISUAL ASSESSMENT

5/5/22	Onion @ Hudson Tract	Diatom	SELLAPHORA PUPULA	2	Count	VISUAL ASSESSMENT
5/5/22	Onion @ Hudson Tract	Diatom	STAUROSIRA CONSTRUENS	24	Count	VISUAL ASSESSMENT
5/5/22	Onion @ Hudson Tract	Diatom	STAUROSIRA VENTER	2	Count	VISUAL ASSESSMENT
5/5/22	Onion @ Hudson Tract	Diatom	TRYBLIONELLA ANGUSTATA	2	Count	VISUAL ASSESSMENT
5/5/22	Onion @ Hudson Tract	Diatom	ULNARIA ACUS	10	Count	VISUAL ASSESSMENT
5/5/22	Onion @ Hudson Tract	Diatom	ULNARIA ULNA	4	Count	VISUAL ASSESSMENT
5/11/22	Onion Creek @ McKinney Falls ds Lower Falls	Benthic Macroinvertebrate	ACARIFORMES (AQUATIC MITES)	1	Count	SURBER
5/11/22	Onion Creek @ McKinney Falls ds Lower Falls	Benthic Macroinvertebrate	ARGIA	2	Count	SURBER
5/11/22	Onion Creek @ McKinney Falls ds Lower Falls	Benthic Macroinvertebrate	BEROSUS	1	Count	SURBER
5/11/22	Onion Creek @ McKinney Falls ds Lower Falls	Benthic Macroinvertebrate	CAMELOBAETIDIUS	6	Count	SURBER
5/11/22	Onion Creek @ McKinney Falls ds Lower Falls	Benthic Macroinvertebrate	CHEUMATOPSYCHE	41	Count	SURBER
5/11/22	Onion Creek @ McKinney Falls ds Lower Falls	Benthic Macroinvertebrate	CHIMARRA	24	Count	SURBER
5/11/22	Onion Creek @ McKinney Falls ds Lower Falls	Benthic Macroinvertebrate	CHIRONOMIDAE	29	Count	SURBER
5/11/22	Onion Creek @ McKinney Falls ds Lower Falls	Benthic Macroinvertebrate	CORYDALUS CORNUTUS	1	Count	SURBER

	•			-		
5/11/22	Onion Creek @ McKinney Falls ds Lower Falls	Benthic Macroinvertebrate	DASYHELEA	1	Count	SURBER
5/11/22	Onion Creek @ McKinney Falls ds Lower Falls	Benthic Macroinvertebrate	DUGESIIDAE	6	Count	SURBER
5/11/22	Onion Creek @ McKinney Falls ds Lower Falls	Benthic Macroinvertebrate	FALLCEON QUILLERI	17	Count	SURBER
5/11/22	Onion Creek @ McKinney Falls ds Lower Falls	Benthic Macroinvertebrate	HELICOPSYCHE	1	Count	SURBER
5/11/22	Onion Creek @ McKinney Falls ds Lower Falls	Benthic Macroinvertebrate	HEMERODROMIA	1	Count	SURBER
5/11/22	Onion Creek @ McKinney Falls ds Lower Falls	Benthic Macroinvertebrate	HETAERINA	1	Count	SURBER
5/11/22	Onion Creek @ McKinney Falls ds Lower Falls	Benthic Macroinvertebrate	HEXACYLLOEPUS FERRUGINEUS	2	Count	SURBER
5/11/22	Onion Creek @ McKinney Falls ds Lower Falls	Benthic Macroinvertebrate	HYDROPTILA	1	Count	SURBER
5/11/22	Onion Creek @ McKinney Falls ds Lower Falls	Benthic Macroinvertebrate	NEMOTELUS	1	Count	SURBER
5/11/22	Onion Creek @ McKinney Falls ds Lower Falls	Benthic Macroinvertebrate	NEOCHOROTERPES	3	Count	SURBER
5/11/22	Onion Creek @ McKinney Falls ds Lower Falls	Benthic Macroinvertebrate	NEOELMIS CAESA	1	Count	SURBER
5/11/22	Onion Creek @ McKinney	Benthic Macroinvertebrate	PETROPHILA (MOTH)	9	Count	SURBER

	Falls ds					
E /4.4 /2.2	Lower Falls	D 11:	CTENELANG			CURRER
5/11/22	Onion Creek @ McKinney Falls ds Lower Falls	Benthic Macroinvertebrate	STENELMIS	7	Count	SURBER
5/11/22	Onion Creek @ McKinney Falls ds Lower Falls	Benthic Macroinvertebrate	TANYPODINAE	11	Count	SURBER
5/11/22	Onion Creek @ McKinney Falls ds Lower Falls	Benthic Macroinvertebrate	TRICORYTHODES	18	Count	SURBER
5/11/22	Onion Creek @ McKinney Falls ds Lower Falls	Benthic Macroinvertebrate	VACUPERNIUS PACKERI	1	Count	SURBER
5/11/22	Onion Creek @ McKinney Falls ds Lower Falls	Diatom	ACHNANTHES PYRENAICUM	2	Count	VISUAL ASSESSMENT
5/11/22	Onion Creek @ McKinney Falls ds Lower Falls	Diatom	ACHNANTHIDIUM MINUTISSIMUM	100	Count	VISUAL ASSESSMENT
5/11/22	Onion Creek @ McKinney Falls ds Lower Falls	Diatom	AMPHORA COPULATA	1	Count	VISUAL ASSESSMENT
5/11/22	Onion Creek @ McKinney Falls ds Lower Falls	Diatom	AMPHORA INARIENSIS	1	Count	VISUAL ASSESSMENT
5/11/22	Onion Creek @ McKinney Falls ds Lower Falls	Diatom	AMPHORA OVALIS	6	Count	VISUAL ASSESSMENT
5/11/22	Onion Creek @ McKinney Falls ds Lower Falls	Diatom	AMPHORA PEDICULUS	3	Count	VISUAL ASSESSMENT
5/11/22	Onion Creek @ McKinney Falls ds Lower Falls	Diatom	COCCONEIS LINEATA	2	Count	VISUAL ASSESSMENT

5/11/22	Onion Creek @ McKinney Falls ds Lower Falls	Diatom	COCCONEIS PEDICULUS	14	Count	VISUAL ASSESSMENT
5/11/22	Onion Creek @ McKinney Falls ds Lower Falls	Diatom	CYCLOTELLA MENEGHINIANA	12	Count	VISUAL ASSESSMENT
5/11/22	Onion Creek @ McKinney Falls ds Lower Falls	Diatom	CYMBELLA TURGIDULA	18	Count	VISUAL ASSESSMENT
5/11/22	Onion Creek @ McKinney Falls ds Lower Falls	Diatom	DELICATOPHYCUS DELICATULUS	2	Count	VISUAL ASSESSMENT
5/11/22	Onion Creek @ McKinney Falls ds Lower Falls	Diatom	DENTICULA KUETZINGII	41	Count	VISUAL ASSESSMENT
5/11/22	Onion Creek @ McKinney Falls ds Lower Falls	Diatom	DENTICULA SUBTILIS	4	Count	VISUAL ASSESSMENT
5/11/22	Onion Creek @ McKinney Falls ds Lower Falls	Diatom	DOROFEYUKEA KOTSCHYI	4	Count	VISUAL ASSESSMENT
5/11/22	Onion Creek @ McKinney Falls ds Lower Falls	Diatom	ENCYONEMA NORVEGICUM	2	Count	VISUAL ASSESSMENT
5/11/22	Onion Creek @ McKinney Falls ds Lower Falls	Diatom	ENCYONEMA SILESIACUM	22	Count	VISUAL ASSESSMENT
5/11/22	Onion Creek @ McKinney Falls ds Lower Falls	Diatom	ENCYONOPSIS MICROCEPHALA	60	Count	VISUAL ASSESSMENT
5/11/22	Onion Creek @ McKinney Falls ds Lower Falls	Diatom	EPITHEMIA TURGIDA	2	Count	VISUAL ASSESSMENT
5/11/22	Onion Creek @ McKinney	Diatom	FRAGILARIA CAPUCINA	2	Count	VISUAL ASSESSMENT

	Falls ds Lower Falls					
5/11/22	Onion Creek @ McKinney Falls ds Lower Falls	Diatom	GOMPHONEMA LAGENULA	2	Count	VISUAL ASSESSMENT
5/11/22	Onion Creek @ McKinney Falls ds Lower Falls	Diatom	GOMPHONEMA MINUTUM	12	Count	VISUAL ASSESSMENT
5/11/22	Onion Creek @ McKinney Falls ds Lower Falls	Diatom	GOMPHONEMA PARVULUM	8	Count	VISUAL ASSESSMENT
5/11/22	Onion Creek @ McKinney Falls ds Lower Falls	Diatom	GRUNOWIA SOLGENSIS	5	Count	VISUAL ASSESSMENT
5/11/22	Onion Creek @ McKinney Falls ds Lower Falls	Diatom	GRUNOWIA TABELLARIA	28	Count	VISUAL ASSESSMENT
5/11/22	Onion Creek @ McKinney Falls ds Lower Falls	Diatom	NAVICULA CRYPTOTENELLA	19	Count	VISUAL ASSESSMENT
5/11/22	Onion Creek @ McKinney Falls ds Lower Falls	Diatom	NAVICULA ERIFUGA	19	Count	VISUAL ASSESSMENT
5/11/22	Onion Creek @ McKinney Falls ds Lower Falls	Diatom	NAVICULA LEPTOSTRIATA	2	Count	VISUAL ASSESSMENT
5/11/22	Onion Creek @ McKinney Falls ds Lower Falls	Diatom	NAVICULA MENISCULUS	2	Count	VISUAL ASSESSMENT
5/11/22	Onion Creek @ McKinney Falls ds Lower Falls	Diatom	NAVICULA RADIOSA	2	Count	VISUAL ASSESSMENT
5/11/22	Onion Creek @ McKinney Falls ds Lower Falls	Diatom	NAVICULA TENELLOIDES	32	Count	VISUAL ASSESSMENT

= /4 : /= :	T	1	T	1 -	1 -	
5/11/22	Onion Creek @ McKinney Falls ds Lower Falls	Diatom	NAVICULA TRIVIALIS	6	Count	VISUAL ASSESSMENT
5/11/22	Onion Creek @ McKinney Falls ds Lower Falls	Diatom	NAVICULA VENETA	4	Count	VISUAL ASSESSMENT
5/11/22	Onion Creek @ McKinney Falls ds Lower Falls	Diatom	NITZSCHIA AMPHIBIA	10	Count	VISUAL ASSESSMENT
5/11/22	Onion Creek @ McKinney Falls ds Lower Falls	Diatom	NITZSCHIA AMPHIBIOIDES	1	Count	VISUAL ASSESSMENT
5/11/22	Onion Creek @ McKinney Falls ds Lower Falls	Diatom	NITZSCHIA DISSIPATA	2	Count	VISUAL ASSESSMENT
5/11/22	Onion Creek @ McKinney Falls ds Lower Falls	Diatom	NITZSCHIA INCONSPICUA	4	Count	VISUAL ASSESSMENT
5/11/22	Onion Creek @ McKinney Falls ds Lower Falls	Diatom	NITZSCHIA PALEA	2	Count	VISUAL ASSESSMENT
5/11/22	Onion Creek @ McKinney Falls ds Lower Falls	Diatom	REIMERIA SINUATA	30	Count	VISUAL ASSESSMENT
5/11/22	Onion Creek @ McKinney Falls ds Lower Falls	Diatom	SELLAPHORA STROEMII	6	Count	VISUAL ASSESSMENT
5/11/22	Onion Creek @ McKinney Falls ds Lower Falls	Diatom	ULNARIA ULNA	6	Count	VISUAL ASSESSMENT
5/11/22	Onion Creek @ South Austin Regional WWTP (SAR)	Benthic Macroinvertebrate	ACARIFORMES (AQUATIC MITES)	2	Count	SURBER

= /4.4./0.0	Ι	I =	1.50		Ι	0.15555
5/11/22	Onion Creek @ South Austin Regional WWTP (SAR)	Benthic Macroinvertebrate  Benthic	ARGIA	1 13	Count	SURBER
5/11/22	Onion Creek @ South Austin Regional WWTP (SAR)	Macroinvertebrate	CAMELOBAETIDIUS	13	Count	SURBER
5/11/22	Onion Creek @ South Austin Regional WWTP (SAR)	Benthic Macroinvertebrate	CHEUMATOPSYCHE	107	Count	SURBER
5/11/22	Onion Creek @ South Austin Regional WWTP (SAR)	Benthic Macroinvertebrate	CHIMARRA	91	Count	SURBER
5/11/22	Onion Creek @ South Austin Regional WWTP (SAR)	Benthic Macroinvertebrate	CHIRONOMIDAE	7	Count	SURBER
5/11/22	Onion Creek @ South Austin Regional WWTP (SAR)	Benthic Macroinvertebrate	CORYDALUS CORNUTUS	1	Count	SURBER
5/11/22	Onion Creek @ South Austin Regional WWTP (SAR)	Benthic Macroinvertebrate	CULOPTILA	1	Count	SURBER
5/11/22	Onion Creek @ South Austin Regional WWTP (SAR)	Benthic Macroinvertebrate	DUGESIIDAE	6	Count	SURBER
5/11/22	Onion Creek @	Benthic Macroinvertebrate	FALLCEON QUILLERI	68	Count	SURBER

1	1					T
	South					
	Austin					
	Regional					
	WWTP					
-1	(SAR)					
5/11/22	Onion	Benthic	FERRISSIA	1	Count	SURBER
	Creek @	Macroinvertebrate				
	South					
	Austin					
	Regional					
	WWTP					
F /44 /22	(SAR)	Doublis	LIEVA CVI LOEDIIC FEDDIICINEUC	1	Carrat	CLIDDED
5/11/22	Onion	Benthic	HEXACYLLOEPUS FERRUGINEUS	3	Count	SURBER
	Creek @	Macroinvertebrate				
	South Austin					
	Regional					
	WWTP					
	(SAR)					
5/11/22	Onion	Benthic	HYDROPSYCHE	5	Count	SURBER
J/ 11/ 44	Creek @	Macroinvertebrate	INDIOL SIGHE		Count	JONDEN
	South	Wideronivertebrate				
	Austin					
	Regional					
	WWTP					
	(SAR)					
5/11/22	Onion	Benthic	ISONYCHIA	9	Count	SURBER
-, ,	Creek @	Macroinvertebrate				
	South					
	Austin					
	Regional					
	WWTP					
	(SAR)					
5/11/22	Onion	Benthic	MACRELMIS TEXANA	2	Count	SURBER
	Creek @	Macroinvertebrate				
	South					
	Austin					
	Regional					
	WWTP					
	(SAR)				_	
5/11/22	Onion	Benthic	METRICHIA NIGRITTA	5	Count	SURBER
	Creek @	Macroinvertebrate				
	South					
	Austin					
	Regional					
	WWTP					
E/11/22	(SAR) Onion	Benthic	MICROCVILOEDUS DUSULUS	1	Count	SURBER
5/11/22	Creek @	Macroinvertebrate	MICROCYLLOEPUS PUSILLUS	1	Count	SUKBEK
	South	iviacionivertebrate				
	Austin					
	Regional					
	WWTP					
	(SAR)					
5/11/22	Onion	Benthic	NEOCHOROTERPES	11	Count	SURBER
-,,	Creek @	Macroinvertebrate				
	South					
	Austin			1	1	1

	Regional WWTP					
5/11/22	(SAR) Onion Creek @ South Austin Regional WWTP (SAR)	Benthic Macroinvertebrate	NEOELMIS CAESA	1	Count	SURBER
5/11/22	Onion Creek @ South Austin Regional WWTP (SAR)	Benthic Macroinvertebrate	PETROPHILA (MOTH)	13	Count	SURBER
5/11/22	Onion Creek @ South Austin Regional WWTP (SAR)	Benthic Macroinvertebrate	SIMULIUM	19	Count	SURBER
5/11/22	Onion Creek @ South Austin Regional WWTP (SAR)	Benthic Macroinvertebrate	SMICRIDEA	8	Count	SURBER
5/11/22	Onion Creek @ South Austin Regional WWTP (SAR)	Benthic Macroinvertebrate	STENELMIS	1	Count	SURBER
5/11/22	Onion Creek @ South Austin Regional WWTP (SAR)	Benthic Macroinvertebrate	TANYPODINAE	1	Count	SURBER
5/11/22	Onion Creek @ South Austin Regional WWTP (SAR)	Benthic Macroinvertebrate	THRAULODES GONZALESI	5	Count	SURBER
5/11/22	Onion Creek @ South Austin Regional	Benthic Macroinvertebrate	TRAVERELLA PRESIDANA	4	Count	SURBER

	WWTP					
	(SAR)					
5/11/22	Onion Creek @ South Austin Regional WWTP (SAR)	Diatom	ACHNANTHIDIUM MINUTISSIMUM	48	Count	VISUAL ASSESSMENT
5/11/22	Onion Creek @ South Austin Regional WWTP (SAR)	Diatom	AMPHORA OVALIS	2	Count	VISUAL ASSESSMENT
5/11/22	Onion Creek @ South Austin Regional WWTP (SAR)	Diatom	AMPHORA PEDICULUS	6	Count	VISUAL ASSESSMENT
5/11/22	Onion Creek @ South Austin Regional WWTP (SAR)	Diatom	COCCONEIS LINEATA	31	Count	VISUAL ASSESSMENT
5/11/22	Onion Creek @ South Austin Regional WWTP (SAR)	Diatom	COCCONEIS PEDICULUS	13	Count	VISUAL ASSESSMENT
5/11/22	Onion Creek @ South Austin Regional WWTP (SAR)	Diatom	CYMBELLA LAEVIS	2	Count	VISUAL ASSESSMENT
5/11/22	Onion Creek @ South Austin Regional WWTP (SAR)	Diatom	DENTICULA KUETZINGII	2	Count	VISUAL ASSESSMENT
5/11/22	Onion Creek @ South Austin Regional WWTP (SAR)	Diatom	DIPLONEIS SMITHII	2	Count	VISUAL ASSESSMENT

5/11/22	Onion Creek @ South Austin Regional WWTP	Diatom	ENCYONEMA SILESIACUM	21	Count	VISUAL ASSESSMENT
	(SAR)					
5/11/22	Onion Creek @ South	Diatom	ENCYONOPSIS MICROCEPHALA	119	Count	VISUAL ASSESSMENT
	Austin Regional WWTP (SAR)					
5/11/22	Onion Creek @ South Austin	Diatom	GOMPHONEMA MINUTUM	119	Count	VISUAL ASSESSMENT
- / - / 00	Regional WWTP (SAR)					
5/11/22	Onion Creek @ South Austin Regional WWTP	Diatom	GOMPHONEMA PARVULUM	1	Count	VISUAL ASSESSMENT
	(SAR)					
5/11/22	Onion Creek @ South Austin Regional WWTP (SAR)	Diatom	MELOSIRA VARIANS	2	Count	VISUAL ASSESSMENT
5/11/22	Onion Creek @ South Austin Regional WWTP (SAR)	Diatom	NAVICULA ANTONII	2	Count	VISUAL ASSESSMENT
5/11/22	Onion Creek @ South Austin Regional WWTP (SAR)	Diatom	NAVICULA CRYPTOTENELLA	14	Count	VISUAL ASSESSMENT
5/11/22	Onion Creek @ South Austin Regional WWTP (SAR)	Diatom	NAVICULA ERIFUGA	4	Count	VISUAL ASSESSMENT
5/11/22	Onion Creek @	Diatom	NAVICULA TENELLOIDES	4	Count	VISUAL ASSESSMENT

	1			1	1	T
	South					
	Austin					
	Regional					
	WWTP					
F /11 /22	(SAR)	Distant	NAVICIU A TRIBUNICTATA	2	Carret	VICTIAL
5/11/22	Onion	Diatom	NAVICULA TRIPUNCTATA	2	Count	VISUAL
	Creek @					ASSESSMENT
	South Austin					
	Regional					
	WWTP					
	(SAR)					
5/11/22	Onion	Diatom	NITZSCHIA DISSIPATA	2	Count	VISUAL
3/11/22	Creek @	Bidtoili	WITZSCHIIX BISSHIXIIX	_	Count	ASSESSMENT
	South					
	Austin					
	Regional					
	WWTP					
	(SAR)					
5/11/22	Onion	Diatom	NITZSCHIA INCONSPICUA	2	Count	VISUAL
	Creek @					ASSESSMENT
	South					
	Austin					
	Regional					
	WWTP					
= /4.4 /0.0	(SAR)					
5/11/22	Onion	Diatom	REIMERIA SINUATA	79	Count	VISUAL
	Creek @					ASSESSMENT
	South Austin					
	Regional					
	WWTP					
	(SAR)					
5/11/22	Onion	Diatom	RHOICOSPHENIA ABBREVIATA	8	Count	VISUAL
3, 11, 22	Creek @	Biacom	THE TOTAL OF THE TANK THE BREVIA THE		Count	ASSESSMENT
	South					
	Austin					
	Regional					
	WWTP					
	(SAR)					
5/11/22	Onion	Diatom	STAUROSIRA CONSTRUENS	2	Count	VISUAL
	Creek @					ASSESSMENT
	South					
	Austin					
	Regional					
	WWTP					
= /4.4 /0.0	(SAR)		<u> </u>	1.0		
5/11/22	Onion	Diatom	ULNARIA ULNA	13	Count	VISUAL
	Creek @					ASSESSMENT
	South Austin					
	Regional			1	1	1
	Regional W/W/TP					
	WWTP					
5/10/22	WWTP (SAR)	Benthic	ACARIFORMES (ACIDATIC MITES)	2	Count	SURBER
5/10/22	WWTP	Benthic Macroinvertebrate	ACARIFORMES (AQUATIC MITES)	2	Count	SURBER

	Creeks Road (OC1)					
5/10/22	Onion Creek @ Twin Creeks Road (OC1)	Benthic Macroinvertebrate	ARGIA	2	Count	SURBER
5/10/22	Onion Creek @ Twin Creeks Road (OC1)	Benthic Macroinvertebrate	AURITROCHUS	1	Count	SURBER
5/10/22	Onion Creek @ Twin Creeks Road (OC1)	Benthic Macroinvertebrate	CAMELOBAETIDIUS	6	Count	SURBER
5/10/22	Onion Creek @ Twin Creeks Road (OC1)	Benthic Macroinvertebrate	CHEUMATOPSYCHE	172	Count	SURBER
5/10/22	Onion Creek @ Twin Creeks Road (OC1)	Benthic Macroinvertebrate	CHIMARRA	31	Count	SURBER
5/10/22	Onion Creek @ Twin Creeks Road (OC1)	Benthic Macroinvertebrate	CHIRONOMIDAE	66	Count	SURBER
5/10/22	Onion Creek @ Twin Creeks Road (OC1)	Benthic Macroinvertebrate	CINCINNATIA INTEGRA	2	Count	SURBER
5/10/22	Onion Creek @ Twin Creeks Road (OC1)	Benthic Macroinvertebrate	CORYDALUS CORNUTUS	1	Count	SURBER
5/10/22	Onion Creek @ Twin Creeks Road (OC1)	Benthic Macroinvertebrate	DUGESIIDAE	32	Count	SURBER
5/10/22	Onion Creek @ Twin Creeks Road (OC1)	Benthic Macroinvertebrate	FALLCEON QUILLERI	62	Count	SURBER
5/10/22	Onion Creek @ Twin Creeks Road (OC1)	Benthic Macroinvertebrate	GYRAULUS	7	Count	SURBER

		1				
5/10/22	Onion Creek @ Twin Creeks Road (OC1)	Benthic Macroinvertebrate	HELICOPSYCHE	5	Count	SURBER
5/10/22	Onion Creek @ Twin Creeks Road (OC1)	Benthic Macroinvertebrate	HEXACYLLOEPUS FERRUGINEUS	3	Count	SURBER
5/10/22	Onion Creek @ Twin Creeks Road (OC1)	Benthic Macroinvertebrate	HYALELLA	4	Count	SURBER
5/10/22	Onion Creek @ Twin Creeks Road (OC1)	Benthic Macroinvertebrate	HYDROPTILA	33	Count	SURBER
5/10/22	Onion Creek @ Twin Creeks Road (OC1)	Benthic Macroinvertebrate	MACRELMIS TEXANA	4	Count	SURBER
5/10/22	Onion Creek @ Twin Creeks Road (OC1)	Benthic Macroinvertebrate	NEOCHOROTERPES	5	Count	SURBER
5/10/22	Onion Creek @ Twin Creeks Road (OC1)	Benthic Macroinvertebrate	NEOELMIS CAESA	1	Count	SURBER
5/10/22	Onion Creek @ Twin Creeks Road (OC1)	Benthic Macroinvertebrate	OSTRACODA	1	Count	SURBER
5/10/22	Onion Creek @ Twin Creeks Road (OC1)	Benthic Macroinvertebrate	PETROPHILA (MOTH)	22	Count	SURBER
5/10/22	Onion Creek @ Twin Creeks Road (OC1)	Benthic Macroinvertebrate	PHYSELLA	1	Count	SURBER
5/10/22	Onion Creek @ Twin Creeks Road (OC1)	Benthic Macroinvertebrate	PSEPHENUS TEXANUS	6	Count	SURBER
5/10/22	Onion Creek @ Twin	Benthic Macroinvertebrate	SIMULIUM	5	Count	SURBER

	Creeks Road (OC1)					
5/10/22	Onion Creek @ Twin Creeks Road (OC1)	Benthic Macroinvertebrate	STENELMIS	6	Count	SURBER
5/10/22	Onion Creek @ Twin Creeks Road (OC1)	Benthic Macroinvertebrate	TANYPODINAE	3	Count	SURBER
5/10/22	Onion Creek @ Twin Creeks Road (OC1)	Benthic Macroinvertebrate	TRICORYTHODES	7	Count	SURBER
5/10/22	Onion Creek @ Twin Creeks Road (OC1)	Benthic Macroinvertebrate	VACUPERNIUS PACKERI	2	Count	SURBER
5/10/22	Onion Creek @ Twin Creeks Road (OC1)	Diatom	ACHNANTHIDIUM MINUTISSIMUM	46	Count	VISUAL ASSESSMENT
5/10/22	Onion Creek @ Twin Creeks Road (OC1)	Diatom	AMPHORA COPULATA	4	Count	VISUAL ASSESSMENT
5/10/22	Onion Creek @ Twin Creeks Road (OC1)	Diatom	AMPHORA INARIENSIS	6	Count	VISUAL ASSESSMENT
5/10/22	Onion Creek @ Twin Creeks Road (OC1)	Diatom	AMPHORA PEDICULUS	68	Count	VISUAL ASSESSMENT
5/10/22	Onion Creek @ Twin Creeks Road (OC1)	Diatom	CALONEIS BACILLUM	1	Count	VISUAL ASSESSMENT
5/10/22	Onion Creek @ Twin Creeks Road (OC1)	Diatom	COCCONEIS LINEATA	39	Count	VISUAL ASSESSMENT
5/10/22	Onion Creek @ Twin Creeks Road (OC1)	Diatom	COCCONEIS PEDICULUS	13	Count	VISUAL ASSESSMENT

5/10/22	Onion Creek @ Twin Creeks Road (OC1)	Diatom	CRATICULA BUDERI (TINY CUSPIDATA)	1	Count	VISUAL ASSESSMENT
5/10/22	Onion Creek @ Twin Creeks Road (OC1)	Diatom	CYCLOTELLA MENEGHINIANA	26	Count	VISUAL ASSESSMENT
5/10/22	Onion Creek @ Twin Creeks Road (OC1)	Diatom	CYMBELLA ASPERA	3	Count	VISUAL ASSESSMENT
5/10/22	Onion Creek @ Twin Creeks Road (OC1)	Diatom	DENTICULA KUETZINGII	4	Count	VISUAL ASSESSMENT
5/10/22	Onion Creek @ Twin Creeks Road (OC1)	Diatom	ENCYONEMA NEOGRACILE	4	Count	VISUAL ASSESSMENT
5/10/22	Onion Creek @ Twin Creeks Road (OC1)	Diatom	ENCYONEMA SILESIACUM	9	Count	VISUAL ASSESSMENT
5/10/22	Onion Creek @ Twin Creeks Road (OC1)	Diatom	EPITHEMIA GIBBA	8	Count	VISUAL ASSESSMENT
5/10/22	Onion Creek @ Twin Creeks Road (OC1)	Diatom	EPITHEMIA TURGIDA	37	Count	VISUAL ASSESSMENT
5/10/22	Onion Creek @ Twin Creeks Road (OC1)	Diatom	EUNOTIA FORMICA	4	Count	VISUAL ASSESSMENT
5/10/22	Onion Creek @ Twin Creeks Road (OC1)	Diatom	FRAGILARIA CAPUCINA	6	Count	VISUAL ASSESSMENT
5/10/22	Onion Creek @ Twin Creeks Road (OC1)	Diatom	GOMPHONEMA AFFINE	2	Count	VISUAL ASSESSMENT
5/10/22	Onion Creek @ Twin	Diatom	GOMPHONEMA MINUTUM	24	Count	VISUAL ASSESSMENT

	Creeks Road (OC1)					
5/10/22	Onion Creek @ Twin Creeks Road (OC1)	Diatom	NAVICULA CRYPTOTENELLA	8	Count	VISUAL ASSESSMENT
5/10/22	Onion Creek @ Twin Creeks Road (OC1)	Diatom	NAVICULA ERIFUGA	5	Count	VISUAL ASSESSMENT
5/10/22	Onion Creek @ Twin Creeks Road (OC1)	Diatom	NAVICULA MENISCULUS	1	Count	VISUAL ASSESSMENT
5/10/22	Onion Creek @ Twin Creeks Road (OC1)	Diatom	NAVICULA RADIOSA	28	Count	VISUAL ASSESSMENT
5/10/22	Onion Creek @ Twin Creeks Road (OC1)	Diatom	NAVICULA TENELLOIDES	42	Count	VISUAL ASSESSMENT
5/10/22	Onion Creek @ Twin Creeks Road (OC1)	Diatom	NITZSCHIA AMPHIBIA	29	Count	VISUAL ASSESSMENT
5/10/22	Onion Creek @ Twin Creeks Road (OC1)	Diatom	NITZSCHIA AMPHIBIOIDES	2	Count	VISUAL ASSESSMENT
5/10/22	Onion Creek @ Twin Creeks Road (OC1)	Diatom	NITZSCHIA DISSIPATA	4	Count	VISUAL ASSESSMENT
5/10/22	Onion Creek @ Twin Creeks Road (OC1)	Diatom	NITZSCHIA INCONSPICUA	2	Count	VISUAL ASSESSMENT
5/10/22	Onion Creek @ Twin Creeks Road (OC1)	Diatom	NITZSCHIA PALEA	2	Count	VISUAL ASSESSMENT
5/10/22	Onion Creek @ Twin Creeks Road (OC1)	Diatom	NITZSCHIA RECTA	1	Count	VISUAL ASSESSMENT

				_		
5/10/22	Onion Creek @ Twin Creeks	Diatom	REIMERIA SINUATA	28	Count	VISUAL ASSESSMENT
5/10/22	Road (OC1) Onion Creek @ Twin Creeks	Diatom	RHOICOSPHENIA ABBREVIATA	2	Count	VISUAL ASSESSMENT
5/10/22	Road (OC1) Onion Creek @ Twin Creeks Road (OC1)	Diatom	SELLAPHORA STROEMII	2	Count	VISUAL ASSESSMENT
5/10/22	Onion Creek @ Twin Creeks Road (OC1)	Diatom	STAURONEIS PHOENICENTERON	2	Count	VISUAL ASSESSMENT
5/10/22	Onion Creek @ Twin Creeks Road (OC1)	Diatom	TABULARIA FASCICULATA	1	Count	VISUAL ASSESSMENT
5/10/22	Onion Creek @ Twin Creeks Road (OC1)	Diatom	ULNARIA ACUS	6	Count	VISUAL ASSESSMENT
5/10/22	Onion Creek @ Twin Creeks Road (OC1)	Diatom	ULNARIA ULNA	30	Count	VISUAL ASSESSMENT
5/5/22	Onion Creek near Driftwood (Hwy 150)	Benthic Macroinvertebrate	ACARIFORMES (AQUATIC MITES)	2	Count	SURBER
5/5/22	Onion Creek near Driftwood (Hwy 150)	Benthic Macroinvertebrate	ARGIA	27	Count	SURBER
5/5/22	Onion Creek near Driftwood (Hwy 150)	Benthic Macroinvertebrate	BAETODES	2	Count	SURBER
5/5/22	Onion Creek near Driftwood (Hwy 150)	Benthic Macroinvertebrate	BRECHMORHOGA MENDAX	5	Count	SURBER
5/5/22	Onion Creek near Driftwood (Hwy 150)	Benthic Macroinvertebrate	CAMELOBAETIDIUS	13	Count	SURBER
5/5/22	Onion Creek near	Benthic Macroinvertebrate	CHEUMATOPSYCHE	99	Count	SURBER

	Driftwood					
5/5/22	(Hwy 150) Onion Creek near Driftwood (Hwy 150)	Benthic Macroinvertebrate	CHIMARRA	147	Count	SURBER
5/5/22	Onion Creek near Driftwood (Hwy 150)	Benthic Macroinvertebrate	CHIRONOMIDAE	8	Count	SURBER
5/5/22	Onion Creek near Driftwood (Hwy 150)	Benthic Macroinvertebrate	CORYDALUS CORNUTUS	7	Count	SURBER
5/5/22	Onion Creek near Driftwood (Hwy 150)	Benthic Macroinvertebrate	DUGESIIDAE	17	Count	SURBER
5/5/22	Onion Creek near Driftwood (Hwy 150)	Benthic Macroinvertebrate	FALLCEON QUILLERI	8	Count	SURBER
5/5/22	Onion Creek near Driftwood (Hwy 150)	Benthic Macroinvertebrate	HEXACYLLOEPUS FERRUGINEUS	1	Count	SURBER
5/5/22	Onion Creek near Driftwood (Hwy 150)	Benthic Macroinvertebrate	HYDROPSYCHE	4	Count	SURBER
5/5/22	Onion Creek near Driftwood (Hwy 150)	Benthic Macroinvertebrate	ISONYCHIA	6	Count	SURBER
5/5/22	Onion Creek near Driftwood (Hwy 150)	Benthic Macroinvertebrate	LEPTOHYPHES	66	Count	SURBER
5/5/22	Onion Creek near Driftwood (Hwy 150)	Benthic Macroinvertebrate	MACRELMIS TEXANA	11	Count	SURBER
5/5/22	Onion Creek near Driftwood (Hwy 150)	Benthic Macroinvertebrate	MICROCYLLOEPUS PUSILLUS	26	Count	SURBER
5/5/22	Onion Creek near Driftwood (Hwy 150)	Benthic Macroinvertebrate	NEOELMIS CAESA	2	Count	SURBER
5/5/22	Onion Creek near Driftwood (Hwy 150)	Benthic Macroinvertebrate	NEOTRICHIA	3	Count	SURBER
5/5/22	Onion Creek near Driftwood (Hwy 150)	Benthic Macroinvertebrate	OLIGOCHAETA	1	Count	SURBER

5/5/22	Onion Creek near	Benthic Macroinvertebrate	OSTRACODA	2	Count	SURBER
	Driftwood (Hwy 150)					
5/5/22	Onion Creek near Driftwood (Hwy 150)	Benthic Macroinvertebrate	RHAGOVELIA	2	Count	SURBER
5/5/22	Onion Creek near Driftwood (Hwy 150)	Benthic Macroinvertebrate	SIMULIUM	26	Count	SURBER
5/5/22	Onion Creek near Driftwood (Hwy 150)	Benthic Macroinvertebrate	SMICRIDEA	1	Count	SURBER
5/5/22	Onion Creek near Driftwood (Hwy 150)	Benthic Macroinvertebrate	TABANUS WHITNEYOMYIA ATYLOTUS COMPLEX	1	Count	SURBER
5/5/22	Onion Creek near Driftwood (Hwy 150)	Benthic Macroinvertebrate	TANYPODINAE	1	Count	SURBER
5/5/22	Onion Creek near Driftwood (Hwy 150)	Benthic Macroinvertebrate	THRAULODES GONZALESI	7	Count	SURBER
5/5/22	Onion Creek near Driftwood (Hwy 150)	Benthic Macroinvertebrate	TRAVERELLA PRESIDANA	2	Count	SURBER
5/5/22	Onion Creek near Driftwood (Hwy 150)	Diatom	ACHNANTHIDIUM CALEDONICUM	51	Count	VISUAL ASSESSMENT
5/5/22	Onion Creek near Driftwood (Hwy 150)	Diatom	ACHNANTHIDIUM MINUTISSIMUM	2	Count	VISUAL ASSESSMENT
5/5/22	Onion Creek near Driftwood (Hwy 150)	Diatom	AMPHORA COPULATA	1	Count	VISUAL ASSESSMENT
5/5/22	Onion Creek near Driftwood (Hwy 150)	Diatom	CYMBELLA EXCISA	2	Count	VISUAL ASSESSMENT
5/5/22	Onion Creek near Driftwood (Hwy 150)	Diatom	DELICATOPHYCUS DELICATULUS	263	Count	VISUAL ASSESSMENT
5/5/22	Onion Creek near Driftwood (Hwy 150)	Diatom	DELICATOPHYCUS VERENAE	18	Count	VISUAL ASSESSMENT
5/5/22	Onion Creek near	Diatom	DENTICULA KUETZINGII	8	Count	VISUAL ASSESSMENT

	Driftwood					
5/5/22	(Hwy 150) Onion Creek near Driftwood	Diatom	ENCYONEMA EVERGLADIANUM	2	Count	VISUAL ASSESSMENT
5/5/22	(Hwy 150) Onion Creek near Driftwood	Diatom	EPITHEMIA GIBBA	2	Count	VISUAL ASSESSMENT
5/5/22	(Hwy 150) Onion Creek near Driftwood	Diatom	EUCOCCONEIS FLEXELLA	4	Count	VISUAL ASSESSMENT
5/5/22	(Hwy 150) Onion Creek near Driftwood	Diatom	EUNOTIA ARCUS	7	Count	VISUAL ASSESSMENT
5/5/22	(Hwy 150) Onion Creek near Driftwood	Diatom	FRAGILARIA CAPUCINA	4	Count	VISUAL ASSESSMENT
5/5/22	(Hwy 150) Onion Creek near Driftwood (Hwy 150)	Diatom	FRAGILARIA TENERA	2	Count	VISUAL ASSESSMENT
5/5/22	Onion Creek near Driftwood (Hwy 150)	Diatom	GOMPHONEMA LATERIPUNCTATUM	76	Count	VISUAL ASSESSMENT
5/5/22	Onion Creek near Driftwood	Diatom	GOMPHONEMA VIBRIO	1	Count	VISUAL ASSESSMENT
5/5/22	(Hwy 150) Onion Creek near Driftwood	Diatom	MASTOGLOIA LACUSTRIS	25	Count	VISUAL ASSESSMENT
5/5/22	(Hwy 150) Onion Creek near Driftwood (Hwy 150)	Diatom	MASTOGLOIA SMITHII	2	Count	VISUAL ASSESSMENT
5/5/22	Onion Creek near Driftwood (Hwy 150)	Diatom	NAVICULA RADIOSA	13	Count	VISUAL ASSESSMENT
5/5/22	Onion Creek near Driftwood (Hwy 150)	Diatom	NITZSCHIA AMPHIBIA	3	Count	VISUAL ASSESSMENT
5/5/22	Onion Creek near Driftwood	Diatom	PINNULARIA MICROSTAURON	1	Count	VISUAL ASSESSMENT
5/5/22	(Hwy 150) Onion Creek near Driftwood (Hwy 150)	Diatom	ULNARIA ULNA	13	Count	VISUAL ASSESSMENT

5/17/22	Onion Creek Upstream of Footbridge (OC3)	Benthic Macroinvertebrate	ACARIFORMES (AQUATIC MITES)	2	Count	SURBER
5/17/22	Onion Creek Upstream of Footbridge (OC3)	Benthic Macroinvertebrate	AMBRYSUS	1	Count	SURBER
5/17/22	Onion Creek Upstream of Footbridge (OC3)	Benthic Macroinvertebrate	ARGIA	10	Count	SURBER
5/17/22	Onion Creek Upstream of Footbridge (OC3)	Benthic Macroinvertebrate	BRECHMORHOGA MENDAX	2	Count	SURBER
5/17/22	Onion Creek Upstream of Footbridge (OC3)	Benthic Macroinvertebrate	CAMELOBAETIDIUS	4	Count	SURBER
5/17/22	Onion Creek Upstream of Footbridge (OC3)	Benthic Macroinvertebrate	CHEUMATOPSYCHE	77	Count	SURBER
5/17/22	Onion Creek Upstream of Footbridge (OC3)	Benthic Macroinvertebrate	CHIMARRA	3	Count	SURBER
5/17/22	Onion Creek Upstream of Footbridge (OC3)	Benthic Macroinvertebrate	CHIRONOMIDAE	12	Count	SURBER
5/17/22	Onion Creek Upstream of Footbridge (OC3)	Benthic Macroinvertebrate	CINCINNATIA INTEGRA	8	Count	SURBER
5/17/22	Onion Creek Upstream of	Benthic Macroinvertebrate	CORYDALUS CORNUTUS	1	Count	SURBER

	Footbridge					
- / - /	(OC3)					
5/17/22	Onion Creek Upstream of Footbridge (OC3)	Benthic Macroinvertebrate	DUGESIIDAE	6	Count	SURBER
5/17/22	Onion Creek Upstream of Footbridge (OC3)	Benthic Macroinvertebrate	FALLCEON QUILLERI	64	Count	SURBER
5/17/22	Onion Creek Upstream of Footbridge (OC3)	Benthic Macroinvertebrate	FARRODES TEXANUS	6	Count	SURBER
5/17/22	Onion Creek Upstream of Footbridge (OC3)	Benthic Macroinvertebrate	GLOSSIPHONIIDAE	4	Count	SURBER
5/17/22	Onion Creek Upstream of Footbridge (OC3)	Benthic Macroinvertebrate	GYRAULUS	98	Count	SURBER
5/17/22	Onion Creek Upstream of Footbridge (OC3)	Benthic Macroinvertebrate	HELICOPSYCHE	13	Count	SURBER
5/17/22	Onion Creek Upstream of Footbridge (OC3)	Benthic Macroinvertebrate	HELISOMA ANCEPS	1	Count	SURBER
5/17/22	Onion Creek Upstream of Footbridge (OC3)	Benthic Macroinvertebrate	HYALELLA	14	Count	SURBER
5/17/22	Onion Creek Upstream of Footbridge (OC3)	Benthic Macroinvertebrate	HYDROPTILA	9	Count	SURBER
5/17/22	Onion Creek	Benthic Macroinvertebrate	MACRELMIS TEXANA	4	Count	SURBER

	Upstream of Footbridge (OC3)					
5/17/22	Onion Creek Upstream of Footbridge (OC3)	Benthic Macroinvertebrate	MICROCYLLOEPUS PUSILLUS	16	Count	SURBER
5/17/22	Onion Creek Upstream of Footbridge (OC3)	Benthic Macroinvertebrate	OECETIS	2	Count	SURBER
5/17/22	Onion Creek Upstream of Footbridge (OC3)	Benthic Macroinvertebrate	PETROPHILA (MOTH)	2	Count	SURBER
5/17/22	Onion Creek Upstream of Footbridge (OC3)	Benthic Macroinvertebrate	PSEPHENUS TEXANUS	1	Count	SURBER
5/17/22	Onion Creek Upstream of Footbridge (OC3)	Benthic Macroinvertebrate	SIMULIUM	1	Count	SURBER
5/17/22	Onion Creek Upstream of Footbridge (OC3)	Benthic Macroinvertebrate	SMICRIDEA	9	Count	SURBER
5/17/22	Onion Creek Upstream of Footbridge (OC3)	Benthic Macroinvertebrate	STENELMIS	2	Count	SURBER
5/17/22	Onion Creek Upstream of Footbridge (OC3)	Benthic Macroinvertebrate	TANYPODINAE	2	Count	SURBER
5/17/22	Onion Creek Upstream of Footbridge (OC3)	Benthic Macroinvertebrate	THRAULODES GONZALESI	7	Count	SURBER

5/17/22	Onion Creek Upstream of Footbridge (OC3)	Benthic Macroinvertebrate	TRICORYTHODES	66	Count	SURBER
5/17/22	Onion Creek Upstream of Footbridge (OC3)	Diatom	ACHNANTHES PYRENAICUM	8	Count	VISUAL ASSESSMENT
5/17/22	Onion Creek Upstream of Footbridge (OC3)	Diatom	ACHNANTHIDIUM MINUTISSIMUM	50	Count	VISUAL ASSESSMENT
5/17/22	Onion Creek Upstream of Footbridge (OC3)	Diatom	AMPHORA COPULATA	9	Count	VISUAL ASSESSMENT
5/17/22	Onion Creek Upstream of Footbridge (OC3)	Diatom	AMPHORA INARIENSIS	12	Count	VISUAL ASSESSMENT
5/17/22	Onion Creek Upstream of Footbridge (OC3)	Diatom	AMPHORA PEDICULUS	41	Count	VISUAL ASSESSMENT
5/17/22	Onion Creek Upstream of Footbridge (OC3)	Diatom	CALONEIS BACILLUM	2	Count	VISUAL ASSESSMENT
5/17/22	Onion Creek Upstream of Footbridge (OC3)	Diatom	COCCONEIS LINEATA	29	Count	VISUAL ASSESSMENT
5/17/22	Onion Creek Upstream of Footbridge (OC3)	Diatom	COCCONEIS PEDICULUS	13	Count	VISUAL ASSESSMENT
5/17/22	Onion Creek Upstream of	Diatom	COCCONEIS PLACENTULA	3	Count	VISUAL ASSESSMENT

	Footbridge (OC3)					
5/17/22	Onion Creek Upstream of Footbridge (OC3)	Diatom	CYCLOTELLA MENEGHINIANA	1	Count	VISUAL ASSESSMENT
5/17/22	Onion Creek Upstream of Footbridge (OC3)	Diatom	CYMBELLA EXCISA	2	Count	VISUAL ASSESSMENT
5/17/22	Onion Creek Upstream of Footbridge (OC3)	Diatom	DELICATOPHYCUS DELICATULUS	9	Count	VISUAL ASSESSMENT
5/17/22	Onion Creek Upstream of Footbridge (OC3)	Diatom	DENTICULA KUETZINGII	6	Count	VISUAL ASSESSMENT
5/17/22	Onion Creek Upstream of Footbridge (OC3)	Diatom	DIPLONEIS PUELLA	1	Count	VISUAL ASSESSMENT
5/17/22	Onion Creek Upstream of Footbridge (OC3)	Diatom	ENCYONEMA EVERGLADIANUM	8	Count	VISUAL ASSESSMENT
5/17/22	Onion Creek Upstream of Footbridge (OC3)	Diatom	ENCYONEMA NORVEGICUM	2	Count	VISUAL ASSESSMENT
5/17/22	Onion Creek Upstream of Footbridge (OC3)	Diatom	ENCYONEMA SILESIACUM	4	Count	VISUAL ASSESSMENT
5/17/22	Onion Creek Upstream of Footbridge (OC3)	Diatom	ENCYONOPSIS MICROCEPHALA	19	Count	VISUAL ASSESSMENT
5/17/22	Onion Creek	Diatom	EPITHEMIA GIBBA	3	Count	VISUAL ASSESSMENT

	1					Ţ
	Upstream of Footbridge (OC3)					
5/17/22	Onion Creek Upstream of Footbridge (OC3)	Diatom	EPITHEMIA TURGIDA	2	Count	VISUAL ASSESSMENT
5/17/22	Onion Creek Upstream of Footbridge (OC3)	Diatom	EUNOTIA BILUNARIS	2	Count	VISUAL ASSESSMENT
5/17/22	Onion Creek Upstream of Footbridge (OC3)	Diatom	EUNOTIA FORMICA	4	Count	VISUAL ASSESSMENT
5/17/22	Onion Creek Upstream of Footbridge (OC3)	Diatom	FRAGILARIA CAPUCINA	2	Count	VISUAL ASSESSMENT
5/17/22	Onion Creek Upstream of Footbridge (OC3)	Diatom	FRAGILARIA TENERA	2	Count	VISUAL ASSESSMENT
5/17/22	Onion Creek Upstream of Footbridge (OC3)	Diatom	GOMPHONEMA AFFINE	4	Count	VISUAL ASSESSMENT
5/17/22	Onion Creek Upstream of Footbridge (OC3)	Diatom	GOMPHONEMA PARVULUM	2	Count	VISUAL ASSESSMENT
5/17/22	Onion Creek Upstream of Footbridge (OC3)	Diatom	GOMPHONEMA VIBRIO	2	Count	VISUAL ASSESSMENT
5/17/22	Onion Creek Upstream of Footbridge (OC3)	Diatom	GRUNOWIA TABELLARIA	16	Count	VISUAL ASSESSMENT

5/17/22	Onion	Diatom	GYROSIGMA REIMERI	6	Count	VISUAL
	Creek					ASSESSMENT
	Upstream					
	of					
	Footbridge					
5/17/22	(OC3) Onion	Diatom	LUTICOLA GOEPPERTIANA	2	Count	VISUAL
3/1//22	Creek	Diatom	LOTICOLA GOEPPERTIANA	2	Count	ASSESSMENT
	Upstream					ASSESSIVIEIVI
	of					
	Footbridge					
	(OC3)					
5/17/22	Onion	Diatom	MASTOGLOIA SMITHII	3	Count	VISUAL
	Creek					ASSESSMENT
	Upstream					
	of Footbridge					
	(OC3)					
5/17/22	Onion	Diatom	NAVICULA CRYPTOTENELLA	10	Count	VISUAL
5, 2., 22	Creek				234110	ASSESSMENT
	Upstream					
	of					
	Footbridge					
	(OC3)					
5/17/22	Onion	Diatom	NAVICULA ERIFUGA	10	Count	VISUAL
	Creek					ASSESSMENT
	Upstream of					
	Footbridge					
	(OC3)					
5/17/22	Onion	Diatom	NAVICULA RADIOSA	4	Count	VISUAL
	Creek					ASSESSMENT
	Upstream					
	of					
	Footbridge					
F /17/22	(OC3)	Distant	NAME OF A TENELLOIDES	20	Carrat	VICTIAL
5/17/22	Onion Creek	Diatom	NAVICULA TENELLOIDES	29	Count	VISUAL ASSESSMENT
	Upstream					ASSESSIVILIVI
	of					
	Footbridge					
	(OC3)					
5/17/22	Onion	Diatom	NITZSCHIA AMPHIBIA	14	Count	VISUAL
	Creek					ASSESSMENT
	Upstream					
	of Cootheidee					
	Footbridge					
5/17/22	(OC3) Onion	Diatom	NITZSCHIA DISSIPATA	27	Count	VISUAL
J  11   ZZ	Creek	Diatoili	IVITZ3CITIA DI33IPATA	21	Count	ASSESSMENT
	Upstream					7.55255IVIZIVI
	of					
	Footbridge					
	(OC3)					
5/17/22	Onion	Diatom	NITZSCHIA INCONSPICUA	1	Count	VISUAL
	Creek					ASSESSMENT
	Upstream					
	of					

	Footbridge (OC3)					
5/17/22	Onion Creek Upstream of Footbridge (OC3)	Diatom	NITZSCHIA LINEARIS	1	Count	VISUAL ASSESSMENT
5/17/22	Onion Creek Upstream of Footbridge (OC3)	Diatom	NITZSCHIA PALEA	4	Count	VISUAL ASSESSMENT
5/17/22	Onion Creek Upstream of Footbridge (OC3)	Diatom	NITZSCHIA PERMINUTA	6	Count	VISUAL ASSESSMENT
5/17/22	Onion Creek Upstream of Footbridge (OC3)	Diatom	REIMERIA SINUATA	77	Count	VISUAL ASSESSMENT
5/17/22	Onion Creek Upstream of Footbridge (OC3)	Diatom	RHOICOSPHENIA ABBREVIATA	2	Count	VISUAL ASSESSMENT
5/17/22	Onion Creek Upstream of Footbridge (OC3)	Diatom	SELLAPHORA STROEMII	29	Count	VISUAL ASSESSMENT
5/17/22	Onion Creek Upstream of Footbridge (OC3)	Diatom	TRYBLIONELLA APICULATA	2	Count	VISUAL ASSESSMENT
5/17/22	Onion Creek Upstream of Footbridge (OC3)	Diatom	ULNARIA ULNA	15	Count	VISUAL ASSESSMENT
5/10/22	Slaughter Creek @ FM 1826 (USGS)	Benthic Macroinvertebrate	ACARIFORMES (AQUATIC MITES)	61	Count	KICK NET
5/10/22	Slaughter Creek @ FM 1826 (USGS)	Benthic Macroinvertebrate	ANOPHELES	2	Count	KICK NET

5/10/22	Slaughter Creek @ FM 1826 (USGS)	Benthic Macroinvertebrate	ARGIA	3	Count	KICK NET
5/10/22	Slaughter Creek @ FM 1826 (USGS)	Benthic Macroinvertebrate	BEZZIA / PALPOMYIA	9	Count	KICK NET
5/10/22	Slaughter Creek @ FM 1826 (USGS)	Benthic Macroinvertebrate	CAENIS	21	Count	KICK NET
5/10/22	Slaughter Creek @ FM 1826 (USGS)	Benthic Macroinvertebrate	CALLIBAETIS	16	Count	KICK NET
5/10/22	Slaughter Creek @ FM 1826 (USGS)	Benthic Macroinvertebrate	CHIRONOMIDAE	14	Count	KICK NET
5/10/22	Slaughter Creek @ FM 1826 (USGS)	Benthic Macroinvertebrate	DASYHELEA	4	Count	KICK NET
5/10/22	Slaughter Creek @ FM 1826 (USGS)	Benthic Macroinvertebrate	DUBIRAPHIA	1	Count	KICK NET
5/10/22	Slaughter Creek @ FM 1826 (USGS)	Benthic Macroinvertebrate	DYTHEMIS FUGAX	1	Count	KICK NET
5/10/22	Slaughter Creek @ FM 1826 (USGS)	Benthic Macroinvertebrate	ENALLAGMA	7	Count	KICK NET
5/10/22	Slaughter Creek @ FM 1826 (USGS)	Benthic Macroinvertebrate	HYALELLA	42	Count	KICK NET
5/10/22	Slaughter Creek @ FM 1826 (USGS)	Benthic Macroinvertebrate	ISCHNURA	1	Count	KICK NET
5/10/22	Slaughter Creek @ FM 1826 (USGS)	Benthic Macroinvertebrate	MESOVELIA	10	Count	KICK NET
5/10/22	Slaughter Creek @ FM 1826 (USGS)	Benthic Macroinvertebrate	MICROVELIA	5	Count	KICK NET
5/10/22	Slaughter Creek @ FM 1826 (USGS)	Benthic Macroinvertebrate	NEOGERRIS	1	Count	KICK NET
5/10/22	Slaughter Creek @	Benthic Macroinvertebrate	PHYSELLA	3	Count	KICK NET

	FM 1826 (USGS)					
5/10/22	Slaughter Creek @ FM 1826 (USGS)	Benthic Macroinvertebrate	POLYCENTROPUS / CERNOTINA	1	Count	KICK NET
5/10/22	Slaughter Creek @ FM 1826 (USGS)	Benthic Macroinvertebrate	PROCLOEON	39	Count	KICK NET
5/10/22	Slaughter Creek @ FM 1826 (USGS)	Benthic Macroinvertebrate	SCIRTIDAE	1	Count	KICK NET
5/10/22	Slaughter Creek @ FM 1826 (USGS)	Benthic Macroinvertebrate	SIMOCEPHALUS SERRULATUS	3	Count	KICK NET
5/10/22	Slaughter Creek @ FM 1826 (USGS)	Benthic Macroinvertebrate	STENELMIS	2	Count	KICK NET
5/10/22	Slaughter Creek @ FM 1826 (USGS)	Benthic Macroinvertebrate	STENONEMA FEMORATUM	8	Count	KICK NET
5/10/22	Slaughter Creek @ FM 1826 (USGS)	Benthic Macroinvertebrate	SYMPETRUM	15	Count	KICK NET
5/10/22	Slaughter Creek @ FM 1826 (USGS)	Benthic Macroinvertebrate	TANYPODINAE	4	Count	KICK NET
5/10/22	Slaughter Creek @ FM 1826 (USGS)	Benthic Macroinvertebrate	TRICHOCORIXA	1	Count	KICK NET
5/10/22	Slaughter Creek @ FM 1826 (USGS)	Diatom	ACHNANTHIDIUM CALEDONICUM	32	Count	VISUAL ASSESSMENT
5/10/22	Slaughter Creek @ FM 1826 (USGS)	Diatom	ACHNANTHIDIUM MINUTISSIMUM	57	Count	VISUAL ASSESSMENT
5/10/22	Slaughter Creek @ FM 1826 (USGS)	Diatom	ADLAFIA BRYOPHILA	16	Count	VISUAL ASSESSMENT
5/10/22	Slaughter Creek @ FM 1826 (USGS)	Diatom	AMPHORA COPULATA	2	Count	VISUAL ASSESSMENT
5/10/22	Slaughter Creek @ FM 1826 (USGS)	Diatom	ANOMOEONEIS SPHAEROPHORA	1	Count	VISUAL ASSESSMENT

5/10/22	Slaughter Creek @ FM 1826	Diatom	BRACHYSIRA NEOEXILIS	3	Count	VISUAL ASSESSMENT
5/10/22	(USGS) Slaughter Creek @ FM 1826 (USGS)	Diatom	CYMBELLA LAEVIS	4	Count	VISUAL ASSESSMENT
5/10/22	Slaughter Creek @ FM 1826 (USGS)	Diatom	DELICATOPHYCUS DELICATULUS	11	Count	VISUAL ASSESSMENT
5/10/22	Slaughter Creek @ FM 1826 (USGS)	<u>a</u>		4	Count	VISUAL ASSESSMENT
5/10/22	Slaughter Creek @ FM 1826 (USGS)	Diatom	DENTICULA KUETZINGII	54	Count	VISUAL ASSESSMENT
5/10/22	Slaughter Creek @ FM 1826 (USGS)	Diatom	DENTICULA SUBTILIS	10	Count	VISUAL ASSESSMENT
5/10/22	Slaughter Creek @ FM 1826 (USGS)	Diatom	DIPLONEIS SMITHII	2	Count	VISUAL ASSESSMENT
5/10/22	Slaughter Creek @ FM 1826 (USGS)	Diatom	ENCYONEMA EVERGLADIANUM	89	Count	VISUAL ASSESSMENT
5/10/22	Slaughter Creek @ FM 1826 (USGS)	Diatom	ENCYONEMA NORVEGICUM	6	Count	VISUAL ASSESSMENT
5/10/22	Slaughter Creek @ FM 1826 (USGS)	Diatom	ENCYONEMA SILESIACUM	4	Count	VISUAL ASSESSMENT
5/10/22	Slaughter Creek @ FM 1826 (USGS)	Diatom	ENCYONOPSIS MICROCEPHALA	56	Count	VISUAL ASSESSMENT
5/10/22	Slaughter Creek @ FM 1826 (USGS)	Diatom	EUCOCCONEIS FLEXELLA	2	Count	VISUAL ASSESSMENT
5/10/22	Slaughter Creek @ FM 1826 (USGS)	Diatom	EUNOTIA ARCUS	2	Count	VISUAL ASSESSMENT
5/10/22	Slaughter Creek @ FM 1826 (USGS)	Diatom	FRAGILARIA CAPUCINA	4	Count	VISUAL ASSESSMENT
5/10/22	Slaughter Creek @	Diatom	GOMPHONEMA LATERIPUNCTATUM	5	Count	VISUAL ASSESSMENT

	FM 1826 (USGS)					
5/10/22	Slaughter Creek @ FM 1826 (USGS)	Diatom	ICONELLA TENERA	2	Count	VISUAL ASSESSMENT
5/10/22	Slaughter Creek @ FM 1826 (USGS)	Diatom	MASTOGLOIA LACUSTRIS	21	Count	VISUAL ASSESSMENT
5/10/22	Slaughter Creek @ FM 1826 (USGS)	Diatom	MASTOGLOIA SMITHII	27	Count	VISUAL ASSESSMENT
5/10/22	Slaughter Creek @ FM 1826 (USGS)	Diatom	NAVICULA CRYPTOTENELLA	16	Count	VISUAL ASSESSMENT
5/10/22	Slaughter Creek @ FM 1826 (USGS)	Diatom	NAVICULA MINIMA	2	Count	VISUAL ASSESSMENT
5/10/22	Slaughter Creek @ FM 1826 (USGS)	Diatom	NAVICULA RADIOSA	7	Count	VISUAL ASSESSMENT
5/10/22	Slaughter Creek @ FM 1826 (USGS)	Diatom	NAVICULA VENETA	4	Count	VISUAL ASSESSMENT
5/10/22	Slaughter Creek @ FM 1826 (USGS)	Diatom	NITZSCHIA AMPHIBIA	4	Count	VISUAL ASSESSMENT
5/10/22	Slaughter Creek @ FM 1826 (USGS)	Diatom	NITZSCHIA AMPHIBIOIDES	23	Count	VISUAL ASSESSMENT
5/10/22	Slaughter Creek @ FM 1826 (USGS)	Diatom	PSEUDOFALLACIA TENERA	4	Count	VISUAL ASSESSMENT
5/10/22	Slaughter Creek @ FM 1826 (USGS)	Diatom	SELLAPHORA STROEMII	22	Count	VISUAL ASSESSMENT
5/10/22	Slaughter Creek @ FM 1826 (USGS)	Diatom	ULNARIA ACUS	2	Count	VISUAL ASSESSMENT
5/10/22	Slaughter Creek @ FM 1826 (USGS)	Diatom	ULNARIA ULNA	2	Count	VISUAL ASSESSMENT
5/17/22	Slaughter Creek @ Pine Valley Drive	Benthic Macroinvertebrate	ACARIFORMES (AQUATIC MITES)	2	Count	SURBER

5/17/22	Slaughter Creek @ Pine Valley Drive	Benthic Macroinvertebrate	ARHYNCHOBDELLIDA	2	Count	SURBER
5/17/22	Slaughter Creek @ Pine Valley Drive	Benthic Macroinvertebrate	CAENIS	1	Count	SURBER
5/17/22	Slaughter Creek @ Pine Valley Drive	Benthic Macroinvertebrate	CHEUMATOPSYCHE	21	Count	SURBER
5/17/22	Slaughter Creek @ Pine Valley Drive	Benthic Macroinvertebrate	CHIRONOMIDAE	4	Count	SURBER
5/17/22	Slaughter Creek @ Pine Valley Drive	Benthic Macroinvertebrate	CINCINNATIA INTEGRA	3	Count	SURBER
5/17/22	Slaughter Creek @ Pine Valley Drive	Benthic Macroinvertebrate	DUGESIIDAE	16	Count	SURBER
5/17/22	Slaughter Creek @ Pine Valley Drive	Benthic Macroinvertebrate	FALLCEON QUILLERI	5	Count	SURBER
5/17/22	Slaughter Creek @ Pine Valley Drive	Benthic Macroinvertebrate	GYRAULUS	2	Count	SURBER
5/17/22	Slaughter Creek @ Pine Valley Drive	Benthic Macroinvertebrate	HELICOPSYCHE	1	Count	SURBER
5/17/22	Slaughter Creek @ Pine Valley Drive	Benthic Macroinvertebrate	HELISOMA	4	Count	SURBER
5/17/22	Slaughter Creek @ Pine Valley Drive	Benthic Macroinvertebrate	HELOBDELLA	86	Count	SURBER
5/17/22	Slaughter Creek @ Pine Valley Drive	Benthic Macroinvertebrate	HEXACYLLOEPUS FERRUGINEUS	3	Count	SURBER
5/17/22	Slaughter Creek @ Pine Valley Drive	Benthic Macroinvertebrate	HYALELLA	12	Count	SURBER
5/17/22	Slaughter Creek @ Pine Valley Drive	Benthic Macroinvertebrate	HYDROPTILA	2	Count	SURBER
5/17/22	Slaughter Creek @	Benthic Macroinvertebrate	LAEVAPEX FUSCUS	2	Count	SURBER

	Pine Valley Drive					
5/17/22	Slaughter Creek @ Pine Valley Drive	Benthic Macroinvertebrate	MACRELMIS TEXANA	1	Count	SURBER
5/17/22	Slaughter Creek @ Pine Valley Drive	Benthic Macroinvertebrate	NEOCHOROTERPES	1	Count	SURBER
5/17/22	Slaughter Creek @ Pine Valley Drive	Benthic Macroinvertebrate	OECETIS	7	Count	SURBER
5/17/22	Slaughter Creek @ Pine Valley Drive	Benthic Macroinvertebrate	OLIGOCHAETA	2	Count	SURBER
5/17/22	Slaughter Creek @ Pine Valley Drive	Benthic Macroinvertebrate	OSTRACODA	3	Count	SURBER
5/17/22	Slaughter Creek @ Pine Valley Drive	Benthic Macroinvertebrate	PETROPHILA (MOTH)	3	Count	SURBER
5/17/22	Slaughter Creek @ Pine Valley Drive	Benthic Macroinvertebrate	PHYSELLA	40	Count	SURBER
5/17/22	Slaughter Creek @ Pine Valley Drive	Benthic Macroinvertebrate	PSEPHENUS TEXANUS	1	Count	SURBER
5/17/22	Slaughter Creek @ Pine Valley Drive	Benthic Macroinvertebrate	RHEUMATOBATES	1	Count	SURBER
5/17/22	Slaughter Creek @ Pine Valley Drive	Benthic Macroinvertebrate	STAPHYLINIDAE	1	Count	SURBER
5/17/22	Slaughter Creek @ Pine Valley Drive	Benthic Macroinvertebrate	STENACRON	1	Count	SURBER
5/17/22	Slaughter Creek @ Pine Valley Drive	Benthic Macroinvertebrate	STENELMIS	31	Count	SURBER
5/17/22	Slaughter Creek @ Pine Valley Drive	Benthic Macroinvertebrate	TRICORYTHODES	27	Count	SURBER
5/17/22	Slaughter Creek @ Pine Valley Drive	Diatom	ACHNANTHIDIUM MINUTISSIMUM	20	Count	VISUAL ASSESSMENT

5/17/22	Slaughter Creek @ Pine Valley Drive	Diatom	AMPHORA INARIENSIS	9	Count	VISUAL ASSESSMENT
5/17/22	Slaughter Creek @ Pine Valley Drive	Diatom	AMPHORA PEDICULUS	75	Count	VISUAL ASSESSMENT
5/17/22	Slaughter Creek @ Pine Valley Drive	Diatom	COCCONEIS LINEATA	16	Count	VISUAL ASSESSMENT
5/17/22	Slaughter Creek @ Pine Valley Drive	Diatom	COCCONEIS PEDICULUS	7	Count	VISUAL ASSESSMENT
5/17/22	Slaughter Creek @ Pine Valley Drive	Diatom	CYCLOTELLA MENEGHINIANA	6	Count	VISUAL ASSESSMENT
5/17/22	Slaughter Creek @ Pine Valley Drive	Diatom	DENTICULA KUETZINGII	2	Count	VISUAL ASSESSMENT
5/17/22	Slaughter Creek @ Pine Valley Drive	Diatom	ENCYONEMA SILESIACUM	2	Count	VISUAL ASSESSMENT
5/17/22	Slaughter Creek @ Pine Valley Drive	Diatom	EPITHEMIA ADNATA	2	Count	VISUAL ASSESSMENT
5/17/22	Slaughter Creek @ Pine Valley Drive	Diatom	EPITHEMIA TURGIDA	10	Count	VISUAL ASSESSMENT
5/17/22	Slaughter Creek @ Pine Valley Drive	Diatom	EUNOTIA FORMICA	2	Count	VISUAL ASSESSMENT
5/17/22	Slaughter Creek @ Pine Valley Drive	Diatom	GOMPHONEMA AFFINE	18	Count	VISUAL ASSESSMENT
5/17/22	Slaughter Creek @ Pine Valley Drive	Diatom	GOMPHONEMA CLAVATUM	4	Count	VISUAL ASSESSMENT
5/17/22	Slaughter Creek @ Pine Valley Drive	Diatom	GOMPHONEMA PARVULUM	95	Count	VISUAL ASSESSMENT
5/17/22	Slaughter Creek @ Pine Valley Drive	Diatom	GRUNOWIA SOLGENSIS	10	Count	VISUAL ASSESSMENT
5/17/22	Slaughter Creek @	Diatom	MELOSIRA VARIANS	1	Count	VISUAL ASSESSMENT

	Pine Valley Drive					
5/17/22	Slaughter Creek @ Pine Valley Drive	Diatom	NAVICULA CRYPTOTENELLA	6	Count	VISUAL ASSESSMENT
5/17/22	Slaughter Creek @ Pine Valley Drive	Diatom	NAVICULA RADIOSA	2	Count	VISUAL ASSESSMENT
5/17/22	Slaughter Creek @ Pine Valley Drive	Diatom	NAVICULA TENELLOIDES	12	Count	VISUAL ASSESSMENT
5/17/22	Slaughter Creek @ Pine Valley Drive	Diatom	NAVICULA TRIPUNCTATA	1	Count	VISUAL ASSESSMENT
5/17/22	Slaughter Creek @ Pine Valley Drive	Diatom	NAVICULA TRIVIALIS	2	Count	VISUAL ASSESSMENT
5/17/22	Slaughter Creek @ Pine Valley Drive	Diatom	NITZSCHIA AMPHIBIA	118	Count	VISUAL ASSESSMENT
5/17/22	Slaughter Creek @ Pine Valley Drive	Diatom	NITZSCHIA AMPHIBIOIDES	2	Count	VISUAL ASSESSMENT
5/17/22	Slaughter Creek @ Pine Valley Drive	Diatom	NITZSCHIA PERMINUTA	2	Count	VISUAL ASSESSMENT
5/17/22	Slaughter Creek @ Pine Valley Drive	Diatom	REIMERIA SINUATA	45	Count	VISUAL ASSESSMENT
5/17/22	Slaughter Creek @ Pine Valley Drive	Diatom	RHOICOSPHENIA ABBREVIATA	19	Count	VISUAL ASSESSMENT
5/17/22	Slaughter Creek @ Pine Valley Drive	Diatom	ULNARIA ULNA	12	Count	VISUAL ASSESSMENT

FY22 EII Field D	ata					
Sample Start Date	Site ID	Site Name	COND	DO	PH	TEMP
11/16/2021	4112	Bear Creek @ Bear Creek Pass	745	8.14	7.8	19.42
2/8/2022	4112	Bear Creek @ Bear Creek Pass	678.1	10.13	7.93	10.16
4/19/2022	4112	Bear Creek @ Bear Creek Pass	751.8	9.19	7.76	21.87
5/3/2022	4112	Bear Creek @ Bear Creek Pass	727.9	9.03	7.83	24.67
7/19/2022	4112	Bear Creek @ Bear Creek Pass	831.8	7.09	7.57	29.87
11/16/2021	1087	Bear Creek @ Twin Creeks Road	636.5	17.17	7.94	20.22
2/8/2022	1087	Bear Creek @ Twin Creeks Road	501.5	NA	7.62	10.08
4/19/2022	1087	Bear Creek @ Twin Creeks Road	648.4	12.34	7.61	20.52
5/10/2022	1087	Bear Creek @ Twin Creeks Road	560.97	10.13	7.86	29.08
11/16/2021	4595	Onion @ Hudson Tract	510.1	9.11	8.14	17.68
2/8/2022	4595	Onion @ Hudson Tract	518.4	11.71	8.21	7.79
4/19/2022	4595	Onion @ Hudson Tract	499.8	9.32	8.32	21.65
5/5/2022	4595	Onion @ Hudson Tract	559.2	4.83	7.72	23.71
11/16/2021	255	Onion Creek @ McKinney Falls ds Lower Falls	603.1	10.52	8.17	19.85
2/8/2022	255	Onion Creek @ McKinney Falls ds Lower Falls	494.6	11.77	7.96	9.4
4/19/2022	255	Onion Creek @ McKinney Falls ds Lower Falls	622.9	8.59	8.21	22.4
5/11/2022	255	Onion Creek @ McKinney Falls ds Lower Falls	571.94	8.34	8.2	28.5
7/19/2022	255	Onion Creek @ McKinney Falls ds Lower Falls	620.09	3.42	7.46	28.72
11/16/2021	1366	Onion Creek @ South Austin Regional WWTP (SAR)	597.8	10.98	7.94	19.61
2/8/2022	1366	Onion Creek @ South Austin Regional WWTP (SAR)	506	10.66	7.92	10.8
4/19/2022	1366	Onion Creek @ South Austin Regional WWTP (SAR)	640.2	8.1	8.01	22.19
5/11/2022	1366	Onion Creek @ South Austin Regional WWTP (SAR)	561.22	7.2	7.98	27.26
7/19/2022	1366	Onion Creek @ South Austin Regional WWTP (SAR)	644.15	4.7	7.31	28.03
11/16/2021	236	Onion Creek @ Twin Creeks Road	482.9	11.82	8.09	19.74

2/8/2022	236	Onion Creek @ Twin Creeks Road	394.5	NA	7.84	10.14
4/19/2022	236	Onion Creek @ Twin Creeks Road	522	10.57	8.19	21.3
5/10/2022	236	Onion Creek @ Twin Creeks Road	537.8	5.36	7.85	26.66
7/19/2022	236	Onion Creek @ Twin Creeks Road	383.43	6.1	7.92	27.9
11/16/2021	241	Onion Creek Upstream of Footbridge	589.4	9.23	7.7	19.91
2/8/2022	241	Onion Creek Upstream of Footbridge	466.5	NA	7.73	10.4
4/19/2022	241	Onion Creek Upstream of Footbridge	536.4	7.92	7.76	21.46
5/17/2022	241	Onion Creek Upstream of Footbridge	618.2	9.69	7.86	25.9
7/19/2022	241	Onion Creek Upstream of Footbridge	617.7	7.55	7.58	27.72
11/16/2021	612	Onion Creek near Driftwood (Hwy 150)	597.9	8.91	7.91	18.65
2/8/2022	612	Onion Creek near Driftwood (Hwy 150)	558.4	NA	8	10.54
4/19/2022	612	Onion Creek near Driftwood (Hwy 150)	648.7	6.25	7.88	22.17
5/5/2022	612	Onion Creek near Driftwood (Hwy 150)	627.8	8.58	7.93	26.17
11/16/2021	623	Slaughter Creek @ FM 1826	842.2	8.32	7.81	18.75
2/8/2022	623	Slaughter Creek @ FM 1826	831	10.19	7.85	9.74
4/19/2022	623	Slaughter Creek @ FM 1826	847.4	7.94	7.58	20.78
5/10/2022	623	Slaughter Creek @ FM 1826	756.4	6.09	7.72	27.11
11/16/2021	1082	Slaughter Creek @ Pine Valley Drive	432.4	8.7	7.81	19.07
2/8/2022	1082	Slaughter Creek @ Pine Valley Drive	400.3	NA	7.83	12.27
4/19/2022	1082	Slaughter Creek @ Pine Valley Drive	520.3	6.64	7.91	21.81
5/17/2022	1082	Slaughter Creek @ Pine Valley Drive	442	9.7	8.05	27.7
7/19/2022	1082	Slaughter Creek @ Pine Valley Drive	391.71	5.58	7.77	28.95

FY22 EII	Lab Data								
Date	Site	NH3 AS N	E COLI	NO3/NO2 AS N	ORTHO-P AS P	PHOSPHORUS AS P	TOTAL KJELDAHL N AS N	TSS	TURB
11/16/21	Bear Creek @ Bear Creek Pass	0.0442	24.3	0.521	0.004	0.008	0.677	1	2.89
2/8/22	Bear Creek @ Bear Creek Pass	0.008	90.6	0.651	0.004	0.0207	0.294	2	3.29
4/19/22	Bear Creek @ Bear Creek Pass	0.008	4.1	0.0634	0.004	0.008	0.256	2	1.56
7/19/22	Bear Creek @ Bear Creek Pass	0.008	191.8	0.008	0.004	0.008	0.372	1	0.87
11/16/21	Bear Creek @ Twin Creeks Road	0.008	24.3	0.676	0.004	0.008	0.434	1.4	1.86
2/8/22	Bear Creek @ Twin Creeks Road	0.008	191.8	0.97	0.004	0.0393	0.235	2.7	7.1
4/19/22	Bear Creek @ Twin Creeks Road	0.008	7.4	1.02	0.004	0.008	0.424	6.6	2.48
11/16/21	Onion @ Hudson Tract	0.008	17.1	0.008	0.004	0.0824	0.303	1.2	2.44
2/8/22	Onion @ Hudson Tract	0.008	4.1	0.0201	0.004	0.008	0.189	1	1.07
4/19/22	Onion @ Hudson Tract	0.008	2	0.008	0.004	0.008	0.332	5.5	7.46
11/16/21	Onion Creek @ McKinney Falls ds Lower Falls	0.032	13.1	0.226	0.004	0.008	0.387	2	3.05
2/8/22	Onion Creek @ McKinney Falls ds Lower Falls	0.008	613.1	0.947	0.0257	0.0567	0.435	5.4	10.2
4/19/22	Onion Creek @ McKinney Falls ds Lower Falls	0.03	38.9	0.218	0.004	0.0286	0.544	12.3	6.8

7/19/22	Onion Creek @ McKinney Falls ds Lower Falls	0.131	31.8	0.008	0.0139	0.0385	0.561	2.1	1.12
11/16/21	Onion Creek @ South Austin Regional WWTP (SAR)	0.008	69.1	3.45	0.0174	0.0213	0.849	1	NA
2/8/22	Onion Creek @ South Austin Regional WWTP (SAR)	0.008	93.2	0.982	0.0277	0.0696	0.306	19.6	17.09
4/19/22	Onion Creek @ South Austin Regional WWTP (SAR)	0.0245	9.7	0.18	0.004	0.0281	0.386	27	7.46
7/19/22	Onion Creek @ South Austin Regional WWTP (SAR)	0.008	9.8	0.934	0.004	0.008	0.32	4.5	NA
11/16/21	Onion Creek @ Twin Creeks Road	0.008	34	0.008	0.004	0.008	0.548	2.5	2.45
2/8/22	Onion Creek @ Twin Creeks Road	0.008	648.8	0.594	0.0247	0.0609	0.459	5.1	10.77
4/19/22	Onion Creek @ Twin Creeks Road	0.008	52.1	0.008	0.004	0.0301	0.475	1.32	1.89
7/19/22	Onion Creek @ Twin Creeks Road	0.008	51.2	0.008	0.004	0.008	0.509	1	0.99
11/16/21	Onion Creek Upstream of Footbridge	0.008	130	0.37	0.004	0.008	0.631	1	2.56
2/8/22	Onion Creek Upstream of Footbridge	0.008	290.9	0.904	0.014	0.0445	0.315	3.7	8.54
4/19/22	Onion Creek Upstream of Footbridge	0.0305	40.4	0.445	0.004	0.008	0.439	5.7	8.88

7/19/22	Onion Creek Upstream of Footbridge	0.008	344.8	0.345	0.004	0.008	0.37	1.2	0.93
11/16/21	Onion Creek near Driftwood (Hwy 150)	0.0282	96	0.443	0.004	0.008	0.338	2.5	1.36
2/8/22	Onion Creek near Driftwood (Hwy 150)	0.008	43.5	0.245	0.004	0.008	0.1	1.2	1.36
4/19/22	Onion Creek near Driftwood (Hwy 150)	0.008	12.1	0.008	0.004	0.008	0.274	1	3.77
11/16/21	Slaughter Creek @ FM 1826	0.0211	39.3	0.0948	0.004	0.008	0.751	1	1.57
2/8/22	Slaughter Creek @ FM 1826	0.008	73.3	0.578	0.004	0.008	0.08	1	3.49
4/19/22	Slaughter Creek @ FM 1826	0.008	3	0.008	0.004	0.008	0.288	1.53	3.1
11/16/21	Slaughter Creek @ Pine Valley Drive	0.0288	34.5	0.0423	0.004	0.0304	0.556	2.2	2.59
2/8/22	Slaughter Creek @ Pine Valley Drive	0.0254	149.7	0.605	0.0255	0.0668	0.339	5.2	9.06
4/19/22	Slaughter Creek @ Pine Valley Drive	0.0322	10.4	0.008	0.004	0.0311	0.521	2.9	3.35
7/19/22	Slaughter Creek @ Pine Valley Drive	0.0888	325.5	0.027	0.0315	0.0669	0.715	3.8	NA

**Barton Springs**— **Monthly Monitoring.** Conventional analytes at Barton Springs in FY2022. Quality control replicate samples were collected and data is available upon request, but are not shown in this table.

24244575		20-Oct-	10-Nov-	8-Dec-	11-Jan-	17-Feb-	29-Mar-
PARAMETER	UNIT	2021	2021	2021	2022	2022	2022
ALKALINITY	MG/L						
(AS CACO3)				269	269	264	268
AMMONIA AS N	MG/L	< 0.008	< 0.008	< 0.008	< 0.008	< 0.008	< 0.008
CHLORIDE	MG/L			29.2	30.1	29.4	30.6
CONDUCTIVITY	uS/CM	616	645	662.2	664.3	661	664
DISSOLVED OXYGEN	MG/L	5.61	6.14	6.38	5.92	6.77	5.84
E COLI BACTERIA	MPN/100ML	61.3	42.8	4.09	< 1	10.9	16
FLUORIDE	MG/L			0.175	0.184	0.187	0.194
NITRATE/NITRITE	MG/L						
AS N		0.885	0.887	1.18	1.24	1.12	1.43
ORGANIC CARBON	MG/L			0.9	0.65	0.74	< 0.2
ORTHOPHOSPHORUS	MG/L						
AS P		< 0.004	< 0.004	< 0.004	< 0.004	< 0.004	< 0.004
PH	-	6.94	6.96	7.07	6.96	6.99	7.02
SULFATE	MG/L			38.1	37.2	40.4	37.6
TOTAL SUSPENDED	MG/L						
SOLIDS		1.3	1.4	<1	<1	<1	<1
VOLATILE	MG/L						
SUSPENDED SOLIDS		<1	<1		<1	<1	
WATER	°C						
TEMPERATURE		22.29	21.41	21	21.26	19.9	20.82

PARAMETER	UNIT	7-Apr- 2022	17-May- 2022	23-Jun- 2022	19-Jul- 2022	9-Aug- 2022	21-Sep- 2022
ALKALINITY	MG/L						
(AS CACO3)		269	270	272	267	269	267
AMMONIA AS N	MG/L	< 0.008	0.0816	< 0.008	< 0.008	< 0.008	< 0.008
CHLORIDE	MG/L	31.6	31.2	37.8	39.6	44	43.4
CONDUCTIVITY	uS/CM	669.8	670	694	702.35	707	695
DISSOLVED OXYGEN	MG/L	5.84	5.48	5.66	4.92	4.67	4.85
E COLI BACTERIA	MPN/100ML	3.06	37.9	4.13	6.32	3.06	22.8
FLUORIDE	MG/L	0.225	0.21	0.276	0.258	0.292	0.287
NITRATE/NITRITE	MG/L						
AS N		1.53	1.54	1.68	1.57	1.32	1.48

ORGANIC CARBON	MG/L	<0.2	<0.2	<0.2	<0.2	<0.2	<0.2
ORTHOPHOSPHORUS AS P	MG/L	< 0.004	< 0.004	< 0.004	0.0102	0.0101	< 0.004
PH	-	7.14	6.91	7.27	7.15	7.19	7.1
SULFATE	MG/L	37.8	36.1	39	40.2	41.3	41.2
TOTAL SUSPENDED SOLIDS	MG/L	<1	<1	<1	<1	<1	<1
VOLATILE SUSPENDED SOLIDS	MG/L	<1				<1	
WATER TEMPERATURE	°C	21.39	21.48	21.77	21.71	21.65	21.82

**Barton Springs**— **Quarterly and Annual Monitoring.** Conventional analytes at Barton Springs in FY2022. Quality control replicate samples were collected and data is available upon request, but are not shown in this table.

PARAMETER	UNIT	08-Dec- 2021	29-Mar- 2022	7-Apr- 2022	23-Jun- 2022	21-Sept- 2022
ARSENIC	UG/L	< 0.7	< 0.7	< 0.7	< 0.7	< 0.7
BORON	MG/L	< 0.02	< 0.02	0.0773	0.0699	0.0552
CADMIUM	UG/L	< 0.4	< 0.4	< 0.4	< 0.4	< 0.4
CALCIUM	MG/L	96.4	87.3	88.4	85	91
CHROMIUM	UG/L	< 0.7	< 0.7	< 0.7	< 0.7	< 0.7
COPPER	UG/L	< 0.7	< 0.7	< 0.7	< 0.7	< 0.7
IRON	MG/L	< 0.02	< 0.02	< 0.02	< 0.02	< 0.02
LEAD	UG/L	< 0.4	< 0.4	< 0.4	< 0.4	< 0.4
MAGNESIUM	uS/cm	23.5	22.8	24.4	26.2	21.2
NICKEL	UG/L	< 0.7	< 0.7	< 0.7	< 0.7	< 0.7
POTASSIUM	MG/L	1.47	1.37	1.52	1.6	1.38
SODIUM	MPN/100ML	17.3	16.7	23	25.8	15.4
STRONTIUM	MG/L	1.19	1.13	2.04	2.85	0.751
ZINC	UG/L	< 1.7	< 1.7	< 1.7	< 1.7	< 1.7

**Old Mill Springs**— **Quarterly and Annual Monitoring.** Conventional analytes at Old Mill Springs in FY2022.

PARAMETER	UNIT	08-Dec- 2021	29-Mar- 2022	7-Apr- 2022	23-Jun- 2022	21-Sept- 2022
ALKALINITY (AS CACO3)	MG/L	265	263	266	270	264
AMMONIA AS N	MG/L	< 0.008	< 0.008	< 0.008	< 0.008	< 0.008
ARSENIC	UG/L	< 0.7	< 0.7	< 0.7	< 0.7	< 0.7
BORON	MG/L	0.0891	0.0585	< 0.02	0.113	0.125
CADMIUM	UG/L	< 0.4	< 0.4	< 0.4	< 0.4	< 0.4
CALCIUM	MG/L	94.2	101	91.2	91.8	92.4
CHLORIDE	MG/L	50.5	50.1	51.3	59.7	74.9
CHROMIUM	UG/L	< 0.7	< 0.7	< 0.7	< 0.7	< 0.7
CONDUCTIVITY	uS/CM	744	747	754	780.67	712.65
COPPER	UG/L	< 0.7	< 0.7	< 0.7	< 0.7	< 0.7
DISSOLVED OXYGEN	MG/L	5.81	5.52	5.5	4.75	4.11
E COLI BACTERIA	MPN/100ML	4.13	21.6	2.02	13.4	35.9
FLUORIDE	MG/L	0.196	0.217	0.225	0.288	0.291
IRON	MG/L	< 0.02	< 0.02	< 0.02	< 0.02	< 0.02
LEAD	UG/L	< 0.4	< 0.4	< 0.4	< 0.4	< 0.4
MAGNESIUM	MG/L	24.4	26.1	24.4	26.7	28.9
NICKEL	UG/L	< 0.7	< 0.7	< 0.7	< 0.7	< 0.7
NITRATE/NITRITE AS N	MG/L	1.18	1.93	1.49	1.47	1.31
ORGANIC CARBON	MG/L	0.79	< 0.2	< 0.2	< 0.2	< 0.2
ORTHOPHOSPHORUS AS P	MG/L	< 0.004	0.01	< 0.004	< 0.004	< 0.004
PH	-	7.01	7.1	7.14	7.37	7.18
POTASSIUM	MG/L	1.7	1.75	1.68	1.87	2.12
SODIUM	MG/L	30.3	31.8	29.6	37.8	49
STRONTIUM	UG/L	800	1260	1190	1920	2180
SULFATE	MG/L	53.2	53.2	53.5	58.1	68.7
TOTAL SUSPENDED SOLIDS	MG/L	< 1	< 1	< 1	< 1	< 1
VOLATILE SUSPENDED SOLIDS	MG/L			< 1		
WATER TEMPERATURE	°C	20.96	20.96	21.47	21.57	22.03
ZINC	UG/L	<1.7	<1.7	<1.7	<1.7	<1.7

Eliza Springs-Quarterly and Annual Monitoring. Conventional analytes at Eliza Springs in FY2022.

PARAMETER	UNIT	08-Dec- 2021	29-Mar- 2022	7-Apr- 2022	23-Jun- 2022	21-Sept- 2022
ALKALINITY (AS CACO3)	MG/L	269	267	271	273	267
AMMONIA AS N	MG/L	< 0.008	< 0.008	< 0.008	< 0.008	< 0.008
ARSENIC	UG/L	< 0.7	< 0.7	< 0.7	< 0.7	< 0.7
BORON	MG/L	59.8	< 20	< 20	79.1	80.3
CADMIUM	UG/L	< 0.4	< 0.4	< 0.4	< 0.4	< 0.4
CALCIUM	MG/L	92.1	100	93.2	88.1	87.4
CHLORIDE	MG/L	29.5	31.1	32.1	39.2	45.5
CHROMIUM	UG/L	< 0.7	< 0.7	< 0.7	< 0.7	< 0.7
CONDUCTIVITY	uS/CM	663.4	663	673	702	705
COPPER	UG/L	< 0.7	< 0.7	< 0.7	< 0.7	< 0.7
DISSOLVED OXYGEN	MG/L	6.35	5.87	5.81	5.43	5.04
E COLI BACTERIA	MPN/100ML	8.52	12.2	2	3.06	27.5
FLUORIDE	MG/L	0.172	0.2	0.205	0.281	0.291
IRON	MG/L	< 0.02	< 0.02	< 0.02	< 0.02	< 0.02
LEAD	UG/L	< 0.4	< 0.4	< 0.4	< 0.4	< 0.4
MAGNESIUM	MG/L	22.2	24.5	24	24.8	26.7
NICKEL	UG/L	< 0.7	< 0.7	< 0.7	< 0.7	< 0.7
NITRATE/NITRITE AS N	MG/L	1.08	1.46	1.45	1.49	1.41
ORGANIC CARBON	MG/L	0.87	< 0.2	< 0.2	< 0.2	< 0.2
ORTHOPHOSPHORUS AS P	MG/L	< 0.004	0.01	< 0.004	< 0.004	< 0.004
PH	-	7.07	7.1	7.1	7.25	7.14
POTASSIUM	MG/L	1.36	1.45	1.45	1.57	1.68
SODIUM	MG/L	15.9	18.6	18	24.1	28.4
STRONTIUM	UG/L	802	1340	1280	2210	3070
SULFATE	MG/L	38.5	38.1	38.3	40.3	43.2
TOTAL SUSPENDED SOLIDS	MG/L	1	< 1	< 1	< 1	< 1
VOLATILE SUSPENDED SOLIDS	MG/L			< 1		
WATER TEMPERATURE	°C	21.18	20.79	21.33	21.77	21.92
ZINC	UG/L	< 1.7	< 1.7	< 1.7	< 1.7	< 1.7

**Annual Monitoring.** Expanded analyses at Barton Springs Complex on April 7, 2022 (FY2022). All analytes were values estimated below reporting limits. And, all analytes are reported in units of  $\mu g/L$ .

The state of the s	Barton	Eliza	Old Mill
PARAMETER	Spring		Spring
1_1_1-TRICHLOROETHANE	0.72	0.72	0.72
1_1_2_2-TETRACHLOROETHANE	2.1	2.1	2.1
1_1_2-TRICHLOROETHANE	1.44	1.44	1.44
1_1-DICHLOROETHANE	1.19	1.19	1.19
1_1-DICHLOROETHYLENE	0.66	0.66	0.66
1_2_3-TRICHLOROPROPANE	1.7	1.7	1.7
1_2_4_5-TETRACHLOROBENZENE	5	5	5
1_2_4-TRICHLOROBENZENE	0.53	0.53	0.53
1_2-DIBROMO-3-CHLOROPROPANE	2.36	2.36	2.36
1_2-DIBROMOETHANE	1.29	1.29	1.29
1_2-DICHLOROBENZENE	0.41	0.41	0.41
1_2-DICHLOROETHANE	1.04	1.04	1.04
1_2-DICHLOROETHENE	1.19	1.19	1.19
1_2-DICHLOROPROPANE	0.75	0.75	0.75
1_3-DICHLOROBENZENE	0.53	0.53	0.53
1_4-DICHLOROBENZENE	0.25	0.25	0.25
2_4_5-TP (SILVEX)	0.19	0.19	0.19
2_4_5-TRICHLOROPHENOL	0.85	0.85	0.85
2_4_5-TRICHLOROPHENOXYACETIC ACID	0.16	0.16	0.16
2_4_6-TRICHLOROPHENOL	0.79	0.79	0.79
2_4-DICHLOROPHENOL	0.63	0.69	0.69
2_4-DICHLOROPHENOXYACETIC ACID	0.19	0.19	0.19
2_4-DIMETHYLPHENOL	0.53	0.53	0.53
2_4-DINITROPHENOL	1.41	1.41	1.41
2_4-DINITROTOLUENE	0.97	0.97	0.97
2_6-DINITROTOLUENE	1.22	1.22	1.22
2-CHLOROETHYL VINYL ETHER	1.54	1.54	1.54
2-CHLORONAPHTHALENE	0.28	0.28	0.28
2-CHLOROPHENOL	0.5	0.5	0.5
2-HEXANONE (BUTYLMETHYLKETONE)	2.42	2.42	2.42
2-METHYLNAPHTHALENE	0.25	0.25	0.25
2-METHYLPHENOL (O-CRESOL)	1	1	1
2-NITROPHENOL	0.88	0.88	0.88
3_3'-DICHLOROBENZIDINE	0.88	0.88	0.88
4_6-DINITRO-2-METHYLPHENOL (4_6-DINITRO-O-CRESOL)	0.66	0.66	0.66
4-BROMOPHENYL PHENYL ETHER	0.41	0.41	0.41
4-CHLORO-3-METHYLPHENOL (4-CHLORO-M-CRESOL)	0.53	0.53	0.53
4-CHLOROPHENYL PHENYL ETHER	0.66	0.66	0.66
4-NITROPHENOL	1.13	1.13	1.13
ACENAPHTHENE	0.28	0.28	0.28

PARAMETER	Barton Spring	Eliza Spring	Old Mill Spring
ACENAPHTHYLENE	0.47	0.47	0.47
ACETONE	2.98	2.98	2.98
ACRYLONITRILE	2.45	2.45	2.45
ANTHRACENE	0.35	0.35	0.35
AZINPHOS METHYL (GUTHION)	0.04	0.04	0.04
BENZENE	0.63	0.63	0.63
BENZIDINE	0.66	0.66	0.66
BENZO(A)ANTHRACENE	0.38	0.38	0.00
BENZO(A)PYRENE	0.38	0.38	0.38
BENZO(B)FLUORANTHENE	0.83	0.83	0.83
BENZO(GHI)PERYLENE	0.63	0.57	0.57
BENZO(K)FLUORANTHENE	0.63	0.63	0.63
BIS(2-CHLOROETHOXY)METHANE	0.35	0.35	0.37
BIS(2-CHLOROETHOAT)INTETHANE BIS(2-CHLOROETHYL)ETHER			
BIS(2-CHLOROISOPROPYL)ETHER	0.72	0.72	0.72
,	0.85	0.85	0.85
BIS(2-ETHYLHEXYL)PHTHALATE	2.2	2.2	2.2
BROMODICHLOROMETHANE	0.69	0.69	0.69
BROMOFORM	1.7	1.7	1.7
BUTYL BENZYL PHTHALATE	0.69	0.69	0.69
CARBON DISULFIDE	1.13	1.13	1.13
CARBON TETRACHLORIDE	1.73	1.73	1.73
CHLOROBENZENE	0.69	0.69	0.69
CHLOROETHANE	1.44	1.44	1.44
CHLOROFORM	0.72	0.72	0.72
CHLORPYRIFOS (DURSBAN)	0.04	0.04	0.04
CHRYSENE	0.57	0.57	0.57
CIS-1_2-DICHLOROETHENE	0.53	0.53	0.53
CIS-1_3-DICHLOROPROPENE	0.72	0.72	0.72
DALAPON	0.17	0.17	0.17
DEMETON	0.04	0.04	0.04
DIAZINON	0.04	0.04	0.04
DIBENZ(AH)ANTHRACENE	0.69	0.69	0.69
DIBENZO(AJ)ACRIDINE	63	63	63
DIBROMOCHLOROMETHANE	1.22	1.22	1.22
DIBROMOMETHANE	1.26	1.26	1.26
DICAMBA (BANVEL)	0.17	0.17	0.17
DICHLORODIFLUOROMETHANE	0.85	0.85	0.85
DIETHYL PHTHALATE	0.63	0.63	0.63
DIMETHYL PHTHALATE	0.72	0.72	0.72
DI-N-BUTYL PHTHALATE	1.22	1.22	1.22
DI-N-OCTYL PHTHALATE	2.76	2.76	2.76
DINOSEB	0.12	0.12	0.12

PARAMETER	Barton Spring	Eliza Spring	Old Mill Spring
ETHYLBENZENE	1	1	1
FLUORANTHENE	0.44	0.44	0.44
FLUORENE (9H-FLUORENE)	0.47	0.47	0.47
HEXACHLOROBENZENE (HCB)	0.69	0.69	0.69
HEXACHLOROBUTADIENE	0.41	0.41	0.41
HEXACHLOROCYCLOPENTADIENE	0.35	0.35	0.35
HEXACHLOROETHANE	0.47	0.47	0.47
INDENO(1_2_3-CD)PYRENE	0.22	0.22	0.22
IODOMETHANE	0.88	0.88	0.88
ISOPHORONE	0.28	0.28	0.28
M+P(META+PARA)XYLENE	1.51	1.51	1.51
MALATHION	0.05	0.05	0.05
MERCURY	0.07	0.07	0.07
METHYL BROMIDE (BROMOMETHANE)	0.79	0.79	0.79
METHYL CHLORIDE (CHLOROMETHANE)	0.66	0.66	0.66
METHYL ETHYL KETONE (2-BUTANONE)	2.86	2.86	2.86
METHYL PARATHION	0.04	0.06	0.04
METHYL TERT-BUTYL ETHER (MTBE)	0.82	0.82	0.82
METHYLENE CHLORIDE	4.87	4.87	4.87
MP-CRESOL	1.32	1.32	1.32
NAPHTHALENE	3.01	3.01	3.01
NITROBENZENE	0.91	0.91	0.91
N-NITROSODIMETHYLAMINE	0.79	0.79	0.79
N-NITROSO-DI-N-BUTYLAMINE	5	5	5
N-NITROSO-DI-N-PROPYLAMINE	0.72	0.72	0.72
N-NITROSODIPHENYLAMINE	0.47	0.47	0.47
O-XYLENE	0.66	0.66	0.66
PARATHION (PARATHION ETHYL)	0.06	0.04	0.06
PENTACHLOROBENZENE	3	3	3
PENTACHLOROPHENOL	0.5	0.5	0.5
PETROLEUM HYDROCARBONS >C12-C28	700	700	686
PETROLEUM HYDROCARBONS >C28-C35	700	700	686
PETROLEUM HYDROCARBONS C6-C12	700	700	686
PETROLEUM HYDROCARBONS C6-C35	700	700	686
PHENANTHRENE	0.44	0.44	0.44
PHENOL	0.44	0.44	0.44
PYRENE	0.57	0.57	0.57
PYRIDINE	0.35	0.35	0.35
STYRENE	0.69	0.69	0.69
TETRACHLOROETHYLENE (TETRACHLOROETHENE)	0.66	0.66	0.66
TOLUENE	0.75	0.75	0.75
TOTAL CRESOLS	2.32	1.32	2.32

PARAMETER	Barton Spring	Eliza Spring	Old Mill Spring
TRANS-1_2-DICHLOROETHENE (TRANS-1_2-DICHLOROETHYLENE)	0.66	0.66	0.66
TRANS-1_3-DICHLOROPROPENE	0.97	0.97	0.97
TRANS-1_4-DICHLORO-2-BUTENE	1.88	1.88	1.88
TRICHLOROETHYLENE (TCE)	0.79	0.79	0.79
TRICHLOROFLUOROMETHANE	0.94	0.94	0.94
VINYL ACETATE	1.16	1.16	1.16
VINYL CHLORIDE	0.82	0.82	0.82
XYLENES	2.04	2.04	2.4

#### **Appendix F Storm Event Data**

Addendums to Storm Event Data submitted July 5, 2023:

NetDMR Data – Monitoring period 4/01/2022 – 6/30/2022 – Fort Branch

WALLER CREEK	10/11/2021					
Site Name	Parameter	Qualifier	EMC (mg/L)	Storm Vol. (gal)	Season Load (kg)	
Waller Creek @ 23rd Street-08157500 (W3A)	NITRATE/NITRITE AS N	-	0.857	6,744,734	21.9	
Waller Creek @ 23rd Street-08157500 (W3A)	TOTAL KJELDAHL NITROGEN AS N	-	1.47	6,744,734	37.5	
Waller Creek @ 23rd Street-08157500 (W3A)	PHOSPHORUS AS P (TOTAL)	-	0.233	6,744,734	5.9	
Waller Creek @ 23rd Street-08157500 (W3A)	PHOSPHORUS AS P (DISSOLVED)	-	0.132	6,744,734	3.4	
Waller Creek @ 23rd Street-08157500 (W3A)	TOTAL SUSPENDED SOLIDS	-	62.9	6,744,734	1,605.90	
Waller Creek @ 23rd Street-08157500 (W3A)	BIOCHEMICAL OXYGEN DEMAND (5 DAY 20 DEG C)	-	14	6,744,734	357.4	
Waller Creek @ 23rd Street-08157500 (W3A)	CHEMICAL OXYGEN DEMAND (0.25N K2CR2O7)	-	58.8	6,744,734	1,501.30	
Waller Creek @ 23rd Street-08157500 (W3A)	CADMIUM	<)	0.0004	6,744,734	0	
Waller Creek @ 23rd Street-08157500 (W3A)	COPPER	-	0.0168	6,744,734	0.4	
Waller Creek @ 23rd Street-08157500 (W3A)	LEAD	-	0.00733	6,744,734	0.2	
Waller Creek @ 23rd Street-08157500 (W3A)	SILVER	<j< td=""><td>0.0004</td><td>6,744,734</td><td>0</td></j<>	0.0004	6,744,734	0	
Waller Creek @ 23rd Street-08157500 (W3A)	ZINC	-	0.0413	6,744,734	1.1	
Waller Creek @ 23rd Street-08157500 (W3A)	TOTAL CHLORDANE	<j< td=""><td>0.0000179</td><td>6,744,734</td><td>0</td></j<>	0.0000179	6,744,734	0	
Waller Creek @ 23rd Street-08157500 (W3A)	POLYCHLORINATED BIPHENYL (PCB)	<j< td=""><td>0.000142</td><td>6,744,734</td><td>0</td></j<>	0.000142	6,744,734	0	
Waller Creek @ 23rd Street-08157500 (W3A)	TOTAL DISSOLVED SOLIDS	-	164	6,744,734	4,187.20	
Waller Creek @ 23rd Street-08157500 (W3A)	CHLORIDE	-	18.1	6,744,734	462.1	
Waller Creek @ 23rd Street-08157500 (W3A)	SULFATE	-	17.9	6,744,734	457	
Waller Creek @ 23rd Street-08157500 (W3A)	AROCLOR 1016	<j< td=""><td>0.000142</td><td>6,744,734</td><td>0</td></j<>	0.000142	6,744,734	0	
Waller Creek @ 23rd Street-08157500 (W3A)	AROCLOR 1221	<)	0.000136	6,744,734	0	
Waller Creek @ 23rd Street-08157500 (W3A)	AROCLOR 1232	<j< td=""><td>0.000136</td><td>6,744,734</td><td>0</td></j<>	0.000136	6,744,734	0	
Waller Creek @ 23rd Street-08157500 (W3A)	AROCLOR 1242	<j< td=""><td>0.000183</td><td>6,744,734</td><td>0</td></j<>	0.000183	6,744,734	0	

Waller Creek @ 23rd Street-08157500 (W3A)	AROCLOR 1248	<1	0.000136	6,744,734	0
Waller Creek @ 23rd Street-08157500 (W3A)	AROCLOR 1254	<1	0.000136	6,744,734	0
Waller Creek @ 23rd Street-08157500 (W3A)	AROCLOR 1260	<1	0.000128	6,744,734	0
Waller Creek @ 23rd Street-08157500 (W3A)	ATRAZINE (AATREX)	<1	0.000108	6,744,734	0
Waller Creek @ 23rd Street-08157500 (W3A)	4_4'-DDD	<1	0.0000697	6,744,734	0
Waller Creek @ 23rd Street-08157500 (W3A)	4_4'-DDE	<1	0.0000344	6,744,734	0
Waller Creek @ 23rd Street-08157500 (W3A)	4_4'-DDT	<1	0.00000822	6,744,734	0

WALLER CREEK	3/21/2022					
Site Name	Parameter	Qualifier	EMC (mg/L)	Storm Vol. (gal)	Season Load (kg)	
Waller Creek @ 23rd Street-08157500 (W3A)	NITRATE/NITRITE AS N	-	1.47	16,065,001	89.4	
Waller Creek @ 23rd Street-08157500 (W3A)	TOTAL KJELDAHL NITROGEN AS N	-	0.918	16,065,001	55.8	
Waller Creek @ 23rd Street-08157500 (W3A)	PHOSPHORUS AS P (TOTAL)	-	0.023	16,065,001	1.4	
Waller Creek @ 23rd Street-08157500 (W3A)	PHOSPHORUS AS P (DISSOLVED)	-	0.0696	16,065,001	4.2	
Waller Creek @ 23rd Street-08157500 (W3A)	TOTAL SUSPENDED SOLIDS	-	6.8	16,065,001	413.5	
Waller Creek @ 23rd Street-08157500 (W3A)	BIOCHEMICAL OXYGEN DEMAND (5 DAY 20 DEG C)	-	5	16,065,001	304.1	
Waller Creek @ 23rd Street-08157500 (W3A)	CHEMICAL OXYGEN DEMAND (0.25N K2CR2O7)	-	28.3	16,065,001	1,721.00	
Waller Creek @ 23rd Street-08157500 (W3A)	CADMIUM	<)	0.0004	16,065,001	0	
Waller Creek @ 23rd Street-08157500 (W3A)	COPPER	-	0.023	16,065,001	1.4	
Waller Creek @ 23rd Street-08157500 (W3A)	LEAD	-	0.0015	16,065,001	0.1	
Waller Creek @ 23rd Street-08157500 (W3A)	SILVER	<1	0.0004	16,065,001	0	
Waller Creek @ 23rd Street-08157500 (W3A)	ZINC	-	0.0421	16,065,001	2.6	
Waller Creek @ 23rd Street-08157500 (W3A)	TOTAL CHLORDANE	<1	0.00000223	16,065,001	0	

Waller Creek @ 23rd Street-08157500 (W3A)	POLYCHLORINATED BIPHENYL (PCB)	<j< td=""><td>0.000177</td><td>16,065,001</td><td>0</td></j<>	0.000177	16,065,001	0
	` '		400	46.065.004	20.700.40
Waller Creek @ 23rd	TOTAL DISSOLVED	-	490	16,065,001	29,798.40
Street-08157500 (W3A)	SOLIDS				
Waller Creek @ 23rd	CHLORIDE	-	84.2	16,065,001	5,120.50
Street-08157500 (W3A)					
Waller Creek @ 23rd	SULFATE	-	90.6	16,065,001	5,509.70
Street-08157500 (W3A)					
Waller Creek @ 23rd	AROCLOR 1016	<j< td=""><td>0.000177</td><td>16,065,001</td><td>0</td></j<>	0.000177	16,065,001	0
Street-08157500 (W3A)					
Waller Creek @ 23rd	AROCLOR 1221	<j< td=""><td>0.00017</td><td>16,065,001</td><td>0</td></j<>	0.00017	16,065,001	0
Street-08157500 (W3A)					
Waller Creek @ 23rd	AROCLOR 1232	<j< td=""><td>0.00017</td><td>16,065,001</td><td>0</td></j<>	0.00017	16,065,001	0
Street-08157500 (W3A)	7 1110 02011 1202		0.00017	10,000,001	
Waller Creek @ 23rd	AROCLOR 1242	<j< td=""><td>0.0002</td><td>16,065,001</td><td>0</td></j<>	0.0002	16,065,001	0
Street-08157500 (W3A)	ANOCLON 1242	3	0.0002	10,003,001	O
	ADOCLOD 1249	- I	0.00017	16.065.001	0
Waller Creek @ 23rd	AROCLOR 1248	<j< td=""><td>0.00017</td><td>16,065,001</td><td>U</td></j<>	0.00017	16,065,001	U
Street-08157500 (W3A)	45001054354		0.00047	46.055.004	2
Waller Creek @ 23rd	AROCLOR 1254	<1	0.00017	16,065,001	0
Street-08157500 (W3A)					
Waller Creek @ 23rd	AROCLOR 1260	<j< td=""><td>0.000159</td><td>16,065,001</td><td>0</td></j<>	0.000159	16,065,001	0
Street-08157500 (W3A)					
Waller Creek @ 23rd	ATRAZINE (AATREX)	<j< td=""><td>0.0000958</td><td>16,065,001</td><td>0</td></j<>	0.0000958	16,065,001	0
Street-08157500 (W3A)					
Waller Creek @ 23rd	4_4'-DDD	<j< td=""><td>0.00000867</td><td>16,065,001</td><td>0</td></j<>	0.00000867	16,065,001	0
Street-08157500 (W3A)					
Waller Creek @ 23rd	4_4'-DDE	<j< td=""><td>0.00000428</td><td>16,065,001</td><td>0</td></j<>	0.00000428	16,065,001	0
Street-08157500 (W3A)					
Waller Creek @ 23rd	4 4'-DDT	<j< td=""><td>0.0000102</td><td>16,065,001</td><td>0</td></j<>	0.0000102	16,065,001	0
Street-08157500 (W3A)	_				
WALLER CREEK			1	4/25/22	l
Site Name	Parameter	Qualifier	EMC (mg/L)	Storm Vol.	Season Load
Site Name	rarameter	Quanner	Livic (ilig/L)		(kg)
Waller Creek @ 22rd	NITRATE/NITRITE AS		0.379	(gal) 46,645,549	66.9
Waller Creek @ 23rd	<u>-</u>	-	0.579	40,045,549	00.9
Street-08157500 (W3A)	N TOTAL KIELDALII		4.50	46 645 540	270
Waller Creek @ 23rd	TOTAL KJELDAHL	-	1.58	46,645,549	279
Street-08157500 (W3A)	NITROGEN AS N				
Waller Creek @ 23rd	PHOSPHORUS AS P	-	0.126	46,645,549	22.2
Street-08157500 (W3A)	(TOTAL)				
Waller Creek @ 23rd	PHOSPHORUS AS P	-	0.318	46,645,549	56.2
Street-08157500 (W3A)	(DISSOLVED)				
Waller Creek @ 23rd	TOTAL SUSPENDED	-	39.3	46,645,549	6,939.40
Street-08157500 (W3A)	SOLIDS				
Waller Creek @ 23rd	BIOCHEMICAL	-	9	46,645,549	1,589.20
Street-08157500 (W3A)	OXYGEN DEMAND (5				
	DAY 20 DEG C)				
l	•		1		1

	1				
Waller Creek @ 23rd	CHEMICAL OXYGEN	-	52.2	46,645,549	9,217.20
Street-08157500 (W3A)	DEMAND (0.25N				
	K2CR2O7)				
Waller Creek @ 23rd	CADMIUM	<j< td=""><td>0.0004</td><td>46,645,549</td><td>0.1</td></j<>	0.0004	46,645,549	0.1
Street-08157500 (W3A)				, ,	
Waller Creek @ 23rd	COPPER	-	0.0258	46,645,549	4.6
Street-08157500 (W3A)				10,010,010	
Waller Creek @ 23rd	LEAD	_	0.00504	46,645,549	0.9
Street-08157500 (W3A)			0.00001	10,0 13,3 13	0.5
Waller Creek @ 23rd	SILVER	<j< td=""><td>0.0004</td><td>46,645,549</td><td>0.1</td></j<>	0.0004	46,645,549	0.1
Street-08157500 (W3A)	SILVER		0.0004	40,043,343	0.1
Waller Creek @ 23rd	ZINC	_	0.0398	46,645,549	7
Street-08157500 (W3A)	ZIIVC		0.0338	40,043,343	,
Waller Creek @ 23rd	TOTAL CHLORDANE	<j< td=""><td>0.00000179</td><td>46,645,549</td><td>0</td></j<>	0.00000179	46,645,549	0
Street-08157500 (W3A)	TOTAL CHLORDAINE	7)	0.0000179	40,045,549	U
, ,	DOLVCIII ODINIATED	41	0.0001.43	46 645 540	
Waller Creek @ 23rd	POLYCHLORINATED	<1	0.000142	46,645,549	0
Street-08157500 (W3A)	BIPHENYL (PCB)				
Waller Creek @ 23rd	TOTAL DISSOLVED	-	200	46,645,549	35,314.80
Street-08157500 (W3A)	SOLIDS				
Waller Creek @ 23rd	CHLORIDE	-	18.7	46,645,549	3,301.90
Street-08157500 (W3A)					
Waller Creek @ 23rd	SULFATE	-	17.1	46,645,549	3,019.40
Street-08157500 (W3A)					
Waller Creek @ 23rd	AROCLOR 1016	<j< td=""><td>0.000142</td><td>46,645,549</td><td>0</td></j<>	0.000142	46,645,549	0
Street-08157500 (W3A)					
Waller Creek @ 23rd	AROCLOR 1221	<j< td=""><td>0.000136</td><td>46,645,549</td><td>0</td></j<>	0.000136	46,645,549	0
Street-08157500 (W3A)					
Waller Creek @ 23rd	AROCLOR 1232	<j< td=""><td>0.000136</td><td>46,645,549</td><td>0</td></j<>	0.000136	46,645,549	0
Street-08157500 (W3A)					
Waller Creek @ 23rd	AROCLOR 1242	<j< td=""><td>0.000183</td><td>46,645,549</td><td>0</td></j<>	0.000183	46,645,549	0
Street-08157500 (W3A)					
Waller Creek @ 23rd	AROCLOR 1248	<j< td=""><td>0.000136</td><td>46,645,549</td><td>0</td></j<>	0.000136	46,645,549	0
Street-08157500 (W3A)				, ,	
Waller Creek @ 23rd	AROCLOR 1254	<j< td=""><td>0.000136</td><td>46,645,549</td><td>0</td></j<>	0.000136	46,645,549	0
Street-08157500 (W3A)	/ d d d d d d d		0.000200	10,010,010	
Waller Creek @ 23rd	AROCLOR 1260	<j< td=""><td>0.000128</td><td>46,645,549</td><td>0</td></j<>	0.000128	46,645,549	0
Street-08157500 (W3A)	741002011 1200	,	0.000120	10,0 13,3 13	· ·
Waller Creek @ 23rd	ATRAZINE (AATREX)	-	0.000227	46,645,549	0
Street-08157500 (W3A)	ATRAZINE (AATREX)		0.000227	40,043,343	O
Waller Creek @ 23rd	4 4'-DDD	<j< td=""><td>0.00000696</td><td>46,645,549</td><td>0</td></j<>	0.00000696	46,645,549	0
Street-08157500 (W3A)	<del>+_+</del> -000	7	0.0000030	40,043,343	U
` '	4 4' DDE		0.00000344	16 645 540	
Waller Creek @ 23rd	4_4'-DDE	<1	0.00000344	46,645,549	0
Street-08157500 (W3A)	4 4 DDT		0.00000034	46 645 540	
Waller Creek @ 23rd	4_4'-DDT	<1	0.00000821	46,645,549	0
Street-08157500 (W3A)					

WALLER CREEK	9/7/2022				
Site Name	Parameter	Qualifier	EMC (mg/L)	Storm Vol. (gal)	Season Load (kg)
Waller Creek @ 23rd Street-08157500 (W3A)	NITRATE/NITRITE AS N	-	0.0565	6,441,392	1.4
Waller Creek @ 23rd Street-08157500 (W3A)	TOTAL KJELDAHL NITROGEN	-	1.87	6,441,392	45.6
Waller Creek @ 23rd Street-08157500 (W3A)	PHOSPHORUS AS P (TOTAL)	<j< td=""><td>0.008</td><td>6,441,392</td><td>0.2</td></j<>	0.008	6,441,392	0.2
Waller Creek @ 23rd Street-08157500 (W3A)	PHOSPHORUS AS P (DISSOLVED)	-	0.361	6,441,392	8.8
Waller Creek @ 23rd Street-08157500 (W3A)	TOTAL SUSPENDED SOLIDS	-	274	6,441,392	6,681.10
Waller Creek @ 23rd Street-08157500 (W3A)	BIOCHEMICAL OXYGEN DEMAND (5 DAY 20 DEG C)	-	6	6,441,392	146.3
Waller Creek @ 23rd Street-08157500 (W3A)	CHEMICAL OXYGEN DEMAND (0.25N K2CR2O7)	-	177	6,441,392	4,315.90
Waller Creek @ 23rd Street-08157500 (W3A)	CADMIUM	<j< td=""><td>0.0004</td><td>6,441,392</td><td>0</td></j<>	0.0004	6,441,392	0
Waller Creek @ 23rd Street-08157500 (W3A)	COPPER	-	0.0162	6,441,392	0.4
Waller Creek @ 23rd Street-08157500 (W3A)	LEAD	-	0.0167	6,441,392	0.4
Waller Creek @ 23rd Street-08157500 (W3A)	SILVER	<j< td=""><td>0.0004</td><td>6,441,392</td><td>0</td></j<>	0.0004	6,441,392	0
Waller Creek @ 23rd Street-08157500 (W3A)	ZINC	-	0.0733	6,441,392	1.8
Waller Creek @ 23rd Street-08157500 (W3A)	TOTAL CHLORDANE	<)	0.0000018	6,441,392	0
Waller Creek @ 23rd Street-08157500 (W3A)	POLYCHLORINATED BIPHENYL (PCB)	<)	0.000142	6,441,392	0
Waller Creek @ 23rd Street-08157500 (W3A)	TOTAL DISSOLVED SOLIDS	-	196	6,441,392	4,779.20
Waller Creek @ 23rd Street-08157500 (W3A)	CHLORIDE	-	15.6	6,441,392	380.4
Waller Creek @ 23rd Street-08157500 (W3A)	SULFATE	-	14.8	6,441,392	360.9
Waller Creek @ 23rd Street-08157500 (W3A)	AROCLOR 1016	<j< td=""><td>0.000142</td><td>6,441,392</td><td>0</td></j<>	0.000142	6,441,392	0
Waller Creek @ 23rd Street-08157500 (W3A)	AROCLOR 1221	<j< td=""><td>0.000137</td><td>6,441,392</td><td>0</td></j<>	0.000137	6,441,392	0
Waller Creek @ 23rd Street-08157500 (W3A)	AROCLOR 1232	<j< td=""><td>0.000137</td><td>6,441,392</td><td>0</td></j<>	0.000137	6,441,392	0
Waller Creek @ 23rd Street-08157500 (W3A)	AROCLOR 1242	<j< td=""><td>0.000183</td><td>6,441,392</td><td>0</td></j<>	0.000183	6,441,392	0

Waller Creek @ 23rd	AROCLOR 1248	<1	0.000137	6,441,392	0
Street-08157500 (W3A)					
Waller Creek @ 23rd	AROCLOR 1254	<j< td=""><td>0.000137</td><td>6,441,392</td><td>0</td></j<>	0.000137	6,441,392	0
Street-08157500 (W3A)					
Waller Creek @ 23rd	AROCLOR 1260	<j< td=""><td>0.000128</td><td>6,441,392</td><td>0</td></j<>	0.000128	6,441,392	0
Street-08157500 (W3A)					
Waller Creek @ 23rd	ATRAZINE (AATREX)	<j< td=""><td>0.0000967</td><td>6,441,392</td><td>0</td></j<>	0.0000967	6,441,392	0
Street-08157500 (W3A)					
Waller Creek @ 23rd	4_4'-DDD	<j< td=""><td>0.00000698</td><td>6,441,392</td><td>0</td></j<>	0.00000698	6,441,392	0
Street-08157500 (W3A)					
Waller Creek @ 23rd	4_4'-DDE	<j< td=""><td>0.00000345</td><td>6,441,392</td><td>0</td></j<>	0.00000345	6,441,392	0
Street-08157500 (W3A)					
Waller Creek @ 23rd	4_4'-DDT	<j< td=""><td>0.00000823</td><td>6,441,392</td><td>0</td></j<>	0.00000823	6,441,392	0
Street-08157500 (W3A)					

BEAR CREEK		11/3/21					
Site Name	Parameter	Qualifier	EMC (mg/L)	Storm Vol. (gal)	Season Load (kg)		
Bear Creek @ FM 1826 (South Fork FBU)	NITRATE/NITRITE AS N	-	0.449	38,571,889	65.6		
Bear Creek @ FM 1826 (South Fork FBU)	TOTAL KJELDAHL NITROGEN AS N	-	0.647	38,571,889	94.5		
Bear Creek @ FM 1826 (South Fork FBU)	PHOSPHORUS AS P (TOTAL)	-	0.056	38,571,889	8.2		
Bear Creek @ FM 1826 (South Fork FBU)	PHOSPHORUS AS P (DISSOLVED)	<j< td=""><td>0.008</td><td>38,571,889</td><td>1.2</td></j<>	0.008	38,571,889	1.2		
Bear Creek @ FM 1826 (South Fork FBU)	TOTAL SUSPENDED SOLIDS	-	55.6	38,571,889	8,118.20		
Bear Creek @ FM 1826 (South Fork FBU)	BIOCHEMICAL OXYGEN DEMAND (5 DAY 20 DEG C)	-	2	38,571,889	292		
Bear Creek @ FM 1826 (South Fork FBU)	CHEMICAL OXYGEN DEMAND (0.25N K2CR2O7)	-	17.3	38,571,889	2,526.00		
Bear Creek @ FM 1826 (South Fork FBU)	CADMIUM	<)	0.0004	38,571,889	0.1		
Bear Creek @ FM 1826 (South Fork FBU)	COPPER	-	0.00151	38,571,889	0.2		
Bear Creek @ FM 1826 (South Fork FBU)	LEAD	<j< td=""><td>0.0004</td><td>38,571,889</td><td>0.1</td></j<>	0.0004	38,571,889	0.1		
Bear Creek @ FM 1826 (South Fork FBU)	SILVER	< J	0.0004	38,571,889	0.1		
Bear Creek @ FM 1826 (South Fork FBU)	ZINC	-	0.00698	38,571,889	1		
Bear Creek @ FM 1826 (South Fork FBU)	TOTAL DISSOLVED SOLIDS	-	346	38,571,889	50,520.00		
Bear Creek @ FM 1826 (South Fork FBU)	CHLORIDE	-	41	38,571,889	5,986.50		
Bear Creek @ FM 1826 (South Fork FBU)	SULFATE	-	36.7	38,571,889	5,358.60		
Bear Creek @ FM 1826 (South Fork FBU)	ATRAZINE (AATREX)	<j< td=""><td>9.77E- 05</td><td>38,571,889</td><td>0</td></j<>	9.77E- 05	38,571,889	0		

FORT BRANCH			1	.0/27/2021	
Site Name	Parameter	Qualifier	EMC	Storm Vol.	Season Load (kg)
			(mg/L)	(gal)	

Fort Branch (FTB)	NITRATE/NITRITE AS N	-	0.503	5,680,597	10.8
Fort Branch (FTB)	TOTAL KJELDAHL NITROGEN AS N	-	1.01	5,680,597	21.7
Fort Branch (FTB)	PHOSPHORUS AS P (TOTAL)	-	0.245	5,680,597	5.3
Fort Branch (FTB)	PHOSPHORUS AS P (DISSOLVED)	-	0.0807	5,680,597	1.7
Fort Branch (FTB)	TOTAL SUSPENDED SOLIDS	-	115	5,680,597	2,472.90
Fort Branch (FTB)	BIOCHEMICAL OXYGEN DEMAND (5 DAY 20 DEG C)	-	11	5,680,597	236.5
Fort Branch (FTB)	CHEMICAL OXYGEN DEMAND (0.25N K2CR2O7)	-	49.2	5,680,597	1,058.00
Fort Branch (FTB)	CADMIUM	<1	0.0004	5,680,597	0
Fort Branch (FTB)	COPPER	-	0.005	5,680,597	0.1
Fort Branch (FTB)	LEAD	-	0.0037	5,680,597	0.1
Fort Branch (FTB)	SILVER	<1	0.0004	5,680,597	0
Fort Branch (FTB)	ZINC	-	0.0235	5,680,597	0.5
Fort Branch (FTB)	TOTAL DISSOLVED SOLIDS	-	162	5,680,597	3,483.60
Fort Branch (FTB)	CHLORIDE	-	7.79	5,680,597	167.5
Fort Branch (FTB)	SULFATE	-	16	5,680,597	344.1
Fort Branch (FTB)	ATRAZINE (AATREX)	< J	0.0000967	5,680,597	0

FORT BRANC	Н	3/30/2022					
Site Name	Parameter	Qualifier	EMC (mg/L)	Storm Vol. (gal)	Season Load (kg)		
Fort Branch (FTB)	NITRATE/NITRITE AS N	-	0.254	5,880,405	5.7		
Fort Branch (FTB)	TOTAL KJELDAHL NITROGEN AS N	-	0.98	5,880,405	21.8		
Fort Branch (FTB)	PHOSPHORUS AS P (TOTAL)	-	0.11	5,880,405	2.4		
Fort Branch (FTB)	PHOSPHORUS AS P (DISSOLVED)	<1	0.008	5,880,405	0.2		
Fort Branch (FTB)	TOTAL SUSPENDED SOLIDS	-	15.7	5,880,405	349.50		
Fort Branch (FTB)	BIOCHEMICAL OXYGEN DEMAND (5 DAY 20 DEG C)	-	8	5,880,405	178.1		
Fort Branch (FTB)	CHEMICAL OXYGEN DEMAND (0.25N K2CR2O7)	-	40.7	5,880,405	906.00		
Fort Branch (FTB)	CADMIUM	<)	0.0004	5,880,405	0		
Fort Branch (FTB)	COPPER	-	0.00529	5,880,405	0.1		
Fort Branch (FTB)	LEAD	<)	0.0004	5,880,405	0		
Fort Branch (FTB)	SILVER	<)	0.0004	5,880,405	0		
Fort Branch (FTB)	ZINC	-	0.0162	5,880,405	0.4		
Fort Branch (FTB)	TOTAL DISSOLVED SOLIDS	-	270	5,880,405	6,010.20		
Fort Branch (FTB)	CHLORIDE	-	27.4	5,880,405	609.9		
Fort Branch (FTB)	SULFATE	-	41.1	5,880,405	914.9		
Fort Branch (FTB)	ATRAZINE (AATREX)	-	0.000724	5,880,405	0		

FORT BRANCH		4/25/2022				
Site Name	Parameter	Qualifier	EMC (mg/L)	Storm Vol. (gal)	Season Load (kg)	
Fort Branch (FTB)	NITRATE/NITRITE AS N	-	0.401	42,784,827	64.9	
Fort Branch (FTB)	TOTAL KJELDAHL NITROGEN AS N	-	3.75	42,784,827	607.3	
Fort Branch (FTB)	PHOSPHORUS AS P (TOTAL)	-	0.134	42,784,827	21.7	
Fort Branch (FTB)	PHOSPHORUS AS P (DISSOLVED)	-	0.655	42,784,827	106.1	
Fort Branch (FTB)	TOTAL SUSPENDED SOLIDS	-	373	42,784,827	60,410.90	
Fort Branch (FTB)	BIOCHEMICAL OXYGEN DEMAND (5 DAY 20 DEG C)	-	26	42,784,827	4,210.90	
Fort Branch (FTB)	CHEMICAL OXYGEN DEMAND (0.25N K2CR2O7)	-	104	42,784,827	16,843.80	
Fort Branch (FTB)	CADMIUM	<)	0.0004	42,784,827	0.1	
Fort Branch (FTB)	COPPER	-	0.00962	42,784,827	1.6	
Fort Branch (FTB)	LEAD	-	0.0096	42,784,827	1.6	
Fort Branch (FTB)	SILVER	<1	0.0004	42,784,827	0.1	
Fort Branch (FTB)	ZINC	-	0.0624	42,784,827	10.1	
Fort Branch (FTB)	TOTAL DISSOLVED SOLIDS	-	219	42,784,827	35,469.10	
Fort Branch (FTB)	CHLORIDE	-	12.9	42,784,827	2,089.30	
Fort Branch (FTB)	SULFATE	-	18.3	42,784,827	2,963.90	
Fort Branch (FTB)	ATRAZINE (AATREX)	-	0.000553	42,784,827	0.1	

FORT BRANCH		9/1/2022				
Site Name	Parameter	Qualifier	EMC	Storm Vol.	Season Load	
			(mg/L)	(gal)	(kg)	
Fort Branch (FTB)	NITRATE/NITRITE AS N	-	0.384	8,551,176	12.4	
Fort Branch (FTB)	TOTAL KJELDAHL NITROGEN AS N	<j< td=""><td>0.08</td><td>8,551,176</td><td>2.6</td></j<>	0.08	8,551,176	2.6	
Fort Branch (FTB)	PHOSPHORUS AS P (TOTAL)	-	0.0341	8,551,176	1.1	
Fort Branch (FTB)	PHOSPHORUS AS P (DISSOLVED)	-	0.321	8,551,176	10.4	
Fort Branch (FTB)	TOTAL SUSPENDED SOLIDS	-	316	8,551,176	10,228.90	
Fort Branch (FTB)	BIOCHEMICAL OXYGEN DEMAND (5 DAY 20 DEG C)	-	10	8,551,176	323.7	
Fort Branch (FTB)	CHEMICAL OXYGEN DEMAND (0.25N K2CR2O7)	-	59.9	8,551,176	1,939.00	
Fort Branch (FTB)	CADMIUM	<1	0.0004	8,551,176	0	
Fort Branch (FTB)	COPPER	-	0.00543	8,551,176	0.2	
Fort Branch (FTB)	LEAD	-	0.00598	8,551,176	0.2	
Fort Branch (FTB)	SILVER	<1	0.0004	8,551,176	0	
Fort Branch (FTB)	ZINC	-	0.0337	8,551,176	1.1	
Fort Branch (FTB)	TOTAL DISSOLVED SOLIDS	-	130	8,551,176	4,208.10	
Fort Branch (FTB)	CHLORIDE	-	7.19	8,551,176	232.7	
Fort Branch (FTB)	SULFATE	-	16.1	8,551,176	521.2	
Fort Branch (FTB)	ATRAZINE (AATREX)	<1	0.0000977	8,551,176	0	

BLUNN CREEK	10/27/2021				
Site Name	Parameter	Qualifier	EMC	Storm	Season
			(mg/L)	Vol. (gal)	Load (kg)
Blunn Creek-	NITRATE/NITRITE AS N	-	0.446	1,344,047	2.3
08157700 (CBL)					
Blunn Creek-	TOTAL KJELDAHL NITROGEN AS N	-	0.45	1,344,047	2.3
08157700 (CBL)					
Blunn Creek-	PHOSPHORUS AS P (TOTAL)	-	0.107	1,344,047	0.5
08157700 (CBL)					
Blunn Creek-	PHOSPHORUS AS P (DISSOLVED)	-	0.0336	1,344,047	0.2
08157700 (CBL)					
Blunn Creek-	TOTAL SUSPENDED SOLIDS	-	21.3	1,344,047	108.4
08157700 (CBL)					
Blunn Creek-	BIOCHEMICAL OXYGEN DEMAND	-	5	1,344,047	25.4
08157700 (CBL)	(5 DAY 20 DEG C)				
Blunn Creek-	CHEMICAL OXYGEN DEMAND	-	20.6	1,344,047	104.8
08157700 (CBL)	(0.25N K2CR2O7)				
Blunn Creek-	CADMIUM	<j< td=""><td>0.0004</td><td>1,344,047</td><td>0</td></j<>	0.0004	1,344,047	0
08157700 (CBL)					
Blunn Creek-	COPPER	-	0.00403	1,344,047	0
08157700 (CBL)					
Blunn Creek-	LEAD	-	0.00224	1,344,047	0
08157700 (CBL)					
Blunn Creek-	SILVER	<j< td=""><td>0.0004</td><td>1,344,047</td><td>0</td></j<>	0.0004	1,344,047	0
08157700 (CBL)					
Blunn Creek-	ZINC	-	0.0143	1,344,047	0.1
08157700 (CBL)					
Blunn Creek-	TOTAL CHLORDANE	<j< td=""><td>0.0000183</td><td>1,344,047</td><td>0</td></j<>	0.0000183	1,344,047	0
08157700 (CBL)					
Blunn Creek-	POLYCHLORINATED BIPHENYL	<j< td=""><td>0.000145</td><td>1,344,047</td><td>0</td></j<>	0.000145	1,344,047	0
08157700 (CBL)	(PCB)				
Blunn Creek-	TOTAL DISSOLVED SOLIDS	-	162	1,344,047	824.2
08157700 (CBL)					
Blunn Creek-	CHLORIDE	-	7.76	1,344,047	39.5
08157700 (CBL)					
Blunn Creek-	SULFATE	-	10.4	1,344,047	52.9
08157700 (CBL)					
Blunn Creek-	AROCLOR 1016	<j< td=""><td>0.000145</td><td>1,344,047</td><td>0</td></j<>	0.000145	1,344,047	0
08157700 (CBL)					
Blunn Creek-	AROCLOR 1221	<j< td=""><td>0.000139</td><td>1,344,047</td><td>0</td></j<>	0.000139	1,344,047	0
08157700 (CBL)					
Blunn Creek-	AROCLOR 1232	<j< td=""><td>0.000139</td><td>1,344,047</td><td>0</td></j<>	0.000139	1,344,047	0
08157700 (CBL)					
Blunn Creek-	AROCLOR 1242	<j< td=""><td>0.000187</td><td>1,344,047</td><td>0</td></j<>	0.000187	1,344,047	0
08157700 (CBL)					
Blunn Creek-	AROCLOR 1248	<j< td=""><td>0.000139</td><td>1,344,047</td><td>0</td></j<>	0.000139	1,344,047	0
08157700 (CBL)					

Blunn Creek- 08157700 (CBL)	AROCLOR 1254	<)	0.000139	1,344,047	0
Blunn Creek- 08157700 (CBL)	AROCLOR 1260	<j< td=""><td>0.00013</td><td>1,344,047</td><td>0</td></j<>	0.00013	1,344,047	0
Blunn Creek- 08157700 (CBL)	ATRAZINE (AATREX)	<1	0.0000975	1,344,047	0
Blunn Creek- 08157700 (CBL)	4_4'-DDD	<)	0.00000712	1,344,047	0
Blunn Creek- 08157700 (CBL)	4_4'-DDE	<)	0.00000352	1,344,047	0
Blunn Creek- 08157700 (CBL)	4_4'-DDT	<)	0.00000839	1,344,047	0

BLUNN CREEK		3/30/2022			
Site Name	Parameter	Qualifier	EMC	Storm	Season
			(mg/L)	Vol. (gal)	Load (kg)
Blunn Creek-	NITRATE/NITRITE AS N	-	0.752	994,011	2.8
08157700 (CBL)					
Blunn Creek-	TOTAL KJELDAHL NITROGEN AS N	-	1.42	994,011	5.3
08157700 (CBL)					
Blunn Creek-	PHOSPHORUS AS P (TOTAL)	<j< td=""><td>0.008</td><td>994,011</td><td>0</td></j<>	0.008	994,011	0
08157700 (CBL)					
Blunn Creek-	PHOSPHORUS AS P (DISSOLVED)	-	0.118	994,011	0.4
08157700 (CBL)					
Blunn Creek-	TOTAL SUSPENDED SOLIDS	-	13.3	994,011	50
08157700 (CBL)					
Blunn Creek-	BIOCHEMICAL OXYGEN DEMAND	-	11	994,011	41.4
08157700 (CBL)	(5 DAY 20 DEG C)				
Blunn Creek-	CHEMICAL OXYGEN DEMAND	-	41.3	994,011	155.4
08157700 (CBL)	(0.25N K2CR2O7)				
Blunn Creek-	CADMIUM	<j< td=""><td>0.0004</td><td>994,011</td><td>0</td></j<>	0.0004	994,011	0
08157700 (CBL)					
Blunn Creek-	COPPER	-	0.00463	994,011	0
08157700 (CBL)					
Blunn Creek-	LEAD	-	0.00126	994,011	0
08157700 (CBL)					
Blunn Creek-	SILVER	<1	0.0004	994,011	0
08157700 (CBL)					
Blunn Creek-	ZINC	-	0.0179	994,011	0.1
08157700 (CBL)					
Blunn Creek-	TOTAL CHLORDANE	<1	0.00000214	994,011	0
08157700 (CBL)					
Blunn Creek-	POLYCHLORINATED BIPHENYL	<1	0.00017	994,011	0
08157700 (CBL)	(PCB)				
Blunn Creek-	TOTAL DISSOLVED SOLIDS	-	409	994,011	1,539.00
08157700 (CBL)					

Blunn Creek-	CHLORIDE	-	65.5	994,011	246.5
08157700 (CBL)					
Blunn Creek-	SULFATE	-	75.2	994,011	283
08157700 (CBL)					
Blunn Creek-	AROCLOR 1016	<1	0.00017	994,011	0
08157700 (CBL)					
Blunn Creek-	AROCLOR 1221	<1	0.000163	994,011	0
08157700 (CBL)					
Blunn Creek-	AROCLOR 1232	<1	0.000163	994,011	0
08157700 (CBL)					
Blunn Creek-	AROCLOR 1242	<1	0.0002	994,011	0
08157700 (CBL)					
Blunn Creek-	AROCLOR 1248	<1	0.000163	994,011	0
08157700 (CBL)					
Blunn Creek-	AROCLOR 1254	<1	0.000163	994,011	0
08157700 (CBL)					
Blunn Creek-	AROCLOR 1260	<j< td=""><td>0.000152</td><td>994,011</td><td>0</td></j<>	0.000152	994,011	0
08157700 (CBL)					
Blunn Creek-	ATRAZINE (AATREX)	-	0.000673	994,011	0
08157700 (CBL)					
Blunn Creek-	4_4'-DDD	<1	0.00000832	994,011	0
08157700 (CBL)					
Blunn Creek-	4_4'-DDE	< J	0.00000411	994,011	0
08157700 (CBL)					
Blunn Creek-	4_4'-DDT	< J	0.00000981	994,011	0
08157700 (CBL)					

BLUNN CREEK		4/11/2022				
Site Name	Parameter	Qualifier	EMC (mg/L)	Storm Vol. (gal)	Season Load (kg)	
Blunn Creek- 08157700 (CBL)	NITRATE/NITRITE AS N	-	0.76	2,948,320	8.5	
Blunn Creek- 08157700 (CBL)	TOTAL KJELDAHL NITROGEN AS N	-	3.68	2,948,320	41.1	
Blunn Creek- 08157700 (CBL)	PHOSPHORUS AS P (TOTAL)	-	0.15	2,948,320	1.7	
Blunn Creek- 08157700 (CBL)	PHOSPHORUS AS P (DISSOLVED)	-	0.555	2,948,320	6.2	
Blunn Creek- 08157700 (CBL)	TOTAL SUSPENDED SOLIDS	-	106	2,948,320	1,183.00	
Blunn Creek- 08157700 (CBL)	BIOCHEMICAL OXYGEN DEMAND (5 DAY 20 DEG C)	-	43	2,948,320	479.9	
Blunn Creek- 08157700 (CBL)	CHEMICAL OXYGEN DEMAND (0.25N K2CR2O7)	-	125	2,948,320	1,395.10	
Blunn Creek- 08157700 (CBL)	CADMIUM	<)	0.0004	2,948,320	0	
Blunn Creek- 08157700 (CBL)	COPPER	-	0.00974	2,948,320	0.1	
Blunn Creek- 08157700 (CBL)	LEAD	-	0.00437	2,948,320	0	
Blunn Creek- 08157700 (CBL)	SILVER	<j< td=""><td>0.0004</td><td>2,948,320</td><td>0</td></j<>	0.0004	2,948,320	0	
Blunn Creek- 08157700 (CBL)	ZINC	-	0.0535	2,948,320	0.6	
Blunn Creek- 08157700 (CBL)	TOTAL CHLORDANE	<j< td=""><td>0.00000178</td><td>2,948,320</td><td>0</td></j<>	0.00000178	2,948,320	0	
Blunn Creek- 08157700 (CBL)	POLYCHLORINATED BIPHENYL (PCB)	<j< td=""><td>0.000141</td><td>2,948,320</td><td>0</td></j<>	0.000141	2,948,320	0	
Blunn Creek- 08157700 (CBL)	TOTAL DISSOLVED SOLIDS	-	348	2,948,320	3,883.90	
Blunn Creek- 08157700 (CBL)	CHLORIDE	-	45.3	2,948,320	505.6	
Blunn Creek- 08157700 (CBL)	SULFATE	-	51	2,948,320	569.2	
Blunn Creek- 08157700 (CBL)	AROCLOR 1016	<j< td=""><td>0.000141</td><td>2,948,320</td><td>0</td></j<>	0.000141	2,948,320	0	
Blunn Creek- 08157700 (CBL)	AROCLOR 1221	<j< td=""><td>0.000135</td><td>2,948,320</td><td>0</td></j<>	0.000135	2,948,320	0	
Blunn Creek- 08157700 (CBL)	AROCLOR 1232	<j< td=""><td>0.000135</td><td>2,948,320</td><td>0</td></j<>	0.000135	2,948,320	0	
Blunn Creek- 08157700 (CBL)	AROCLOR 1242	<j< td=""><td>0.000182</td><td>2,948,320</td><td>0</td></j<>	0.000182	2,948,320	0	
Blunn Creek- 08157700 (CBL)	AROCLOR 1248	<)	0.000135	2,948,320	0	

Blunn Creek- 08157700 (CBL)	AROCLOR 1254	<)	0.000135	2,948,320	0
Blunn Creek- 08157700 (CBL)	AROCLOR 1260	<j< td=""><td>0.000127</td><td>2,948,320</td><td>0</td></j<>	0.000127	2,948,320	0
Blunn Creek- 08157700 (CBL)	ATRAZINE (AATREX)	-	0.00019	2,948,320	0
Blunn Creek- 08157700 (CBL)	4_4'-DDD	<j< td=""><td>0.00000692</td><td>2,948,320</td><td>0</td></j<>	0.00000692	2,948,320	0
Blunn Creek- 08157700 (CBL)	4_4'-DDE	<1	0.00000342	2,948,320	0
Blunn Creek- 08157700 (CBL)	4_4'-DDT	<j< td=""><td>0.00000816</td><td>2,948,320</td><td>0</td></j<>	0.00000816	2,948,320	0

BLUNN CREEK		9/8/2022				
Site Name	Parameter	Qualifier	EMC	Storm	Season Load	
			(mg/L)	Vol. (gal)	(kg)	
Blunn Creek-	NITRATE/NITRITE AS N	-	0.357	6,420,762	8.7	
08157700 (CBL)						
Blunn Creek-	TOTAL KJELDAHL NITROGEN AS	-	1.67	6,420,762	40.6	
08157700 (CBL)	N					
Blunn Creek-	PHOSPHORUS AS P (TOTAL)	<j< td=""><td>0.008</td><td>6,420,762</td><td>0.2</td></j<>	0.008	6,420,762	0.2	
08157700 (CBL)						
Blunn Creek-	PHOSPHORUS AS P (DISSOLVED)	-	0.344	6,420,762	8.4	
08157700 (CBL)						
Blunn Creek-	TOTAL SUSPENDED SOLIDS	-	253	6,420,762	6,149.30	
08157700 (CBL)						
Blunn Creek-	BIOCHEMICAL OXYGEN	-	12	6,420,762	291.7	
08157700 (CBL)	DEMAND (5 DAY 20 DEG C)					
Blunn Creek-	CHEMICAL OXYGEN DEMAND	-	75.1	6,420,762	1,825.30	
08157700 (CBL)	(0.25N K2CR2O7)					
Blunn Creek-	CADMIUM	<j< td=""><td>0.0004</td><td>6,420,762</td><td>0</td></j<>	0.0004	6,420,762	0	
08157700 (CBL)						
Blunn Creek-	COPPER	-	0.00941	6,420,762	0.2	
08157700 (CBL)						
Blunn Creek-	LEAD	-	0.0108	6,420,762	0.3	
08157700 (CBL)						
Blunn Creek-	SILVER	<j< td=""><td>0.0004</td><td>6,420,762</td><td>0</td></j<>	0.0004	6,420,762	0	
08157700 (CBL)						
Blunn Creek-	ZINC	-	0.055	6,420,762	1.3	
08157700 (CBL)						
Blunn Creek-	TOTAL CHLORDANE	<j< td=""><td>0.00000178</td><td>6,420,762</td><td>0</td></j<>	0.00000178	6,420,762	0	
08157700 (CBL)						
Blunn Creek-	POLYCHLORINATED BIPHENYL	<j< td=""><td>0.000141</td><td>6,420,762</td><td>0</td></j<>	0.000141	6,420,762	0	
08157700 (CBL)	(PCB)					
Blunn Creek-	TOTAL DISSOLVED SOLIDS	-	133	6,420,762	3,232.60	
08157700 (CBL)						

Blunn Creek- 08157700 (CBL)	CHLORIDE	-	7.57	6,420,762	184
Blunn Creek- 08157700 (CBL)	SULFATE	-	9.73	6,420,762	236.5
Blunn Creek- 08157700 (CBL)	AROCLOR 1016	<1	0.000141	6,420,762	0
Blunn Creek- 08157700 (CBL)	AROCLOR 1221	<1	0.000135	6,420,762	0
Blunn Creek- 08157700 (CBL)	AROCLOR 1232	<1	0.000135	6,420,762	0
Blunn Creek- 08157700 (CBL)	AROCLOR 1242	<1	0.000182	6,420,762	0
Blunn Creek- 08157700 (CBL)	AROCLOR 1248	<1	0.000135	6,420,762	0
Blunn Creek- 08157700 (CBL)	AROCLOR 1254	<1	0.000135	6,420,762	0
Blunn Creek- 08157700 (CBL)	AROCLOR 1260	<j< td=""><td>0.000127</td><td>6,420,762</td><td>0</td></j<>	0.000127	6,420,762	0
Blunn Creek- 08157700 (CBL)	ATRAZINE (AATREX)	<j< td=""><td>0.0000962</td><td>6,420,762</td><td>0</td></j<>	0.0000962	6,420,762	0
Blunn Creek- 08157700 (CBL)	4_4'-DDD	<j< td=""><td>0.00000692</td><td>6,420,762</td><td>0</td></j<>	0.00000692	6,420,762	0
Blunn Creek- 08157700 (CBL)	4_4'-DDE	<1	0.00000342	6,420,762	0
Blunn Creek- 08157700 (CBL)	4_4'-DDT	<j< td=""><td>0.00000816</td><td>6,420,762</td><td>0</td></j<>	0.00000816	6,420,762	0